The Disaster Center is dedicated to the idea that disaster mitigation is cost effective and individuals pursuing their own interest are the greatest potential force for disaster reduction.

Please consider making a small donation to the Disaster Center



When disaster mitigation is cost effective, we are on the road to bringing disasters to an end.



# FEMA

# **Daily Operations Briefing**

Sunday, November 17, 2019 8:30 a.m. EST

# National Current Operations & Monitoring



### **Significant Incidents or Threats:**

- Coastal storm Mid-Atlantic coast
- Freezing rain Portions of Upper Great Lakes and Northeast
- Critical Fire Weather/Red Flag Warnings Southern CA

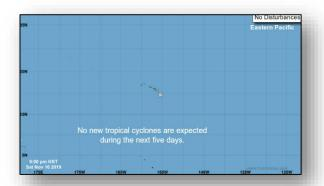
### **Tropical Activity:**

- Atlantic: Disturbance 1: Low (30%)
- Eastern Pacific: Tropical Depression Raymond; Tropical Depression Twenty-One-E
- Central Pacific: No new tropical cyclones expected during the next five days
- Western Pacific: No activity affecting U.S. interests

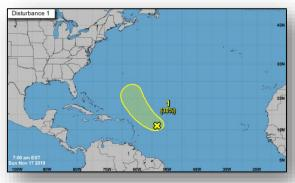
**Declaration Activity: None** 

## Tropical Outlook – Five Day









Central Pacific

#### Eastern Pacific

#### Tropical Depression Raymond (Advisory #10 as of 4:00 a.m. EST)

- 390 miles SSW of Baja California, Mexico
- Moving N at 9 mph
- Maximum winds 55 mph
- Expected to become a remnant low Sunday night or early Monday

#### Tropical Depression Twenty-One-E (Advisory #5 as of 4:00 a.m. EST)

- · About 535 miles S of Zihuatanejo, Mexico
- Moving WNW at 8 mph
- Maximum winds 45 mph
- Expected to dissipate in next few days

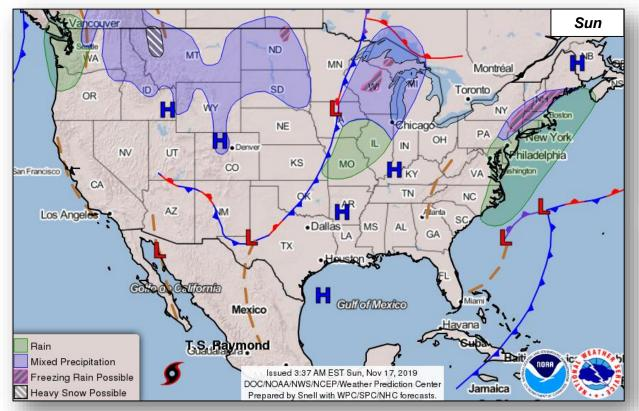
## Atlantic

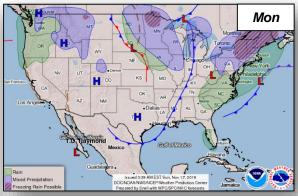
#### Disturbance 1 (as of 7:00 a.m. EST)

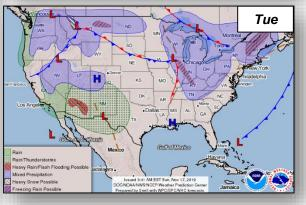
- Few hundred miles E of the Leeward Islands
- Formation chance next 48 hour: Low (20%)
- Formation chance next 5 days: Low (30%)

## National Weather Forecast



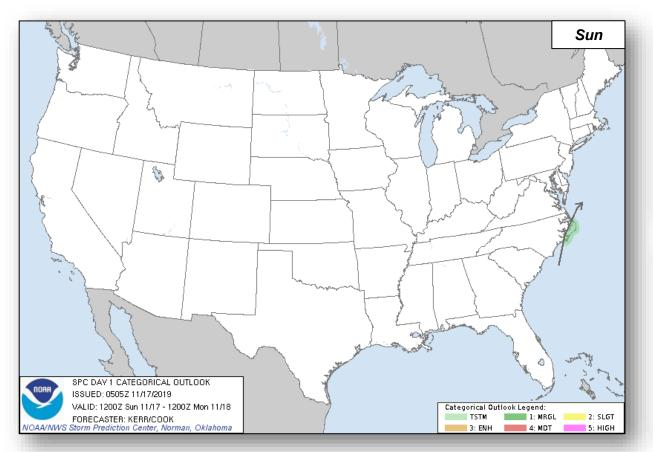


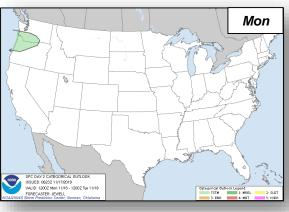


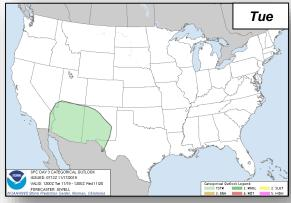


## Severe Weather Outlook



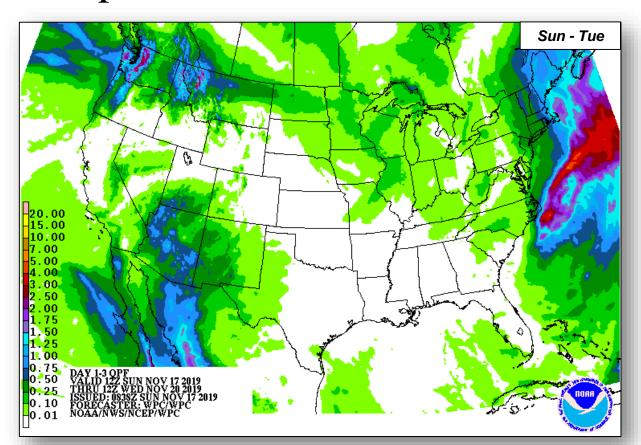






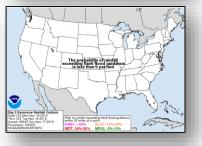
# Precipitation & Excessive Rainfall







Sun



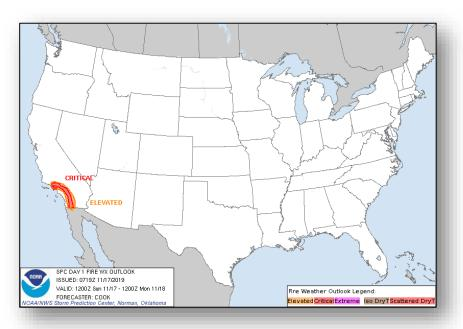
Mon

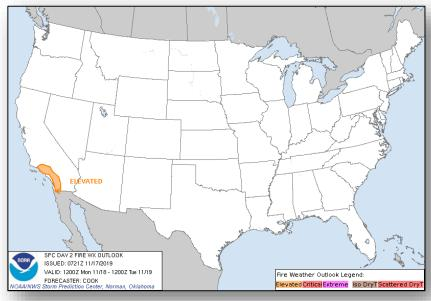


Tue

## Fire Weather Outlook



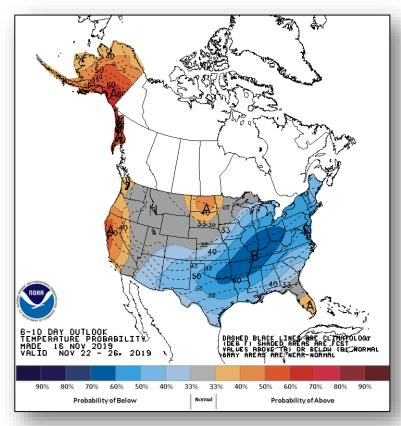




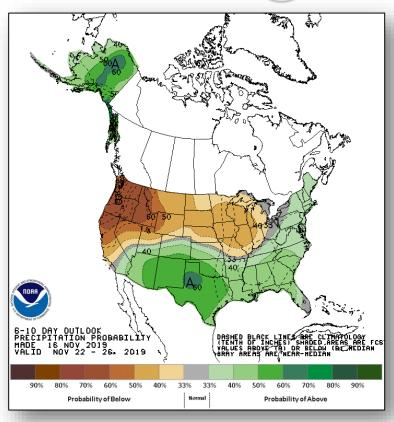
Today Tomorrow

## Long Range Outlooks – Nov 22-26





6-10 Day Temperature Probability




6-10 Day Precipitation Probability


# Space Weather



	Space Weather Activity	Geomagnetic Storms	Solar Radiation	Radio Blackouts
Past 24 Hours	None	None	None	None
Next 24 Hours	None	None	None	None

For further information on NOAA Space Weather Scales refer to: http://www.swpc.noaa.gov/noaa-scales-explanation





# Joint Preliminary Damage Assessments



State /		Event	IA/PA	Number of Counties		Stort End	
Region	Location Event		IA/PA	Requested	Completed	Start – End	
.	VT	Severe Flooding Oct 31 – Nov 1, 2019	IA	0	0	N/A	
l VI	VI		PA	8	0	11/5 – TBD	
11	II NIV	Heavy Rain & Strong Wind Storm	IA	5	0	11/19 – TBD	
II NY	Oct 31 – Nov 1	PA	18	0	11/15 – TBD		
	MC		IA	0	0	N/A	
IV TN	Tropical Storm Olga Oct 26, 2019	PA	16	4	11/12 – TBD		
		IA	0	0	N/A		
	IIN		PA	10	9	11/13 – TBD	
X AK		Swan Lake Fire (Kenai Pen. Borough)	IA	0	0	N/A	
	Jun 5, 2019		1	1	11/12 – 11/15		

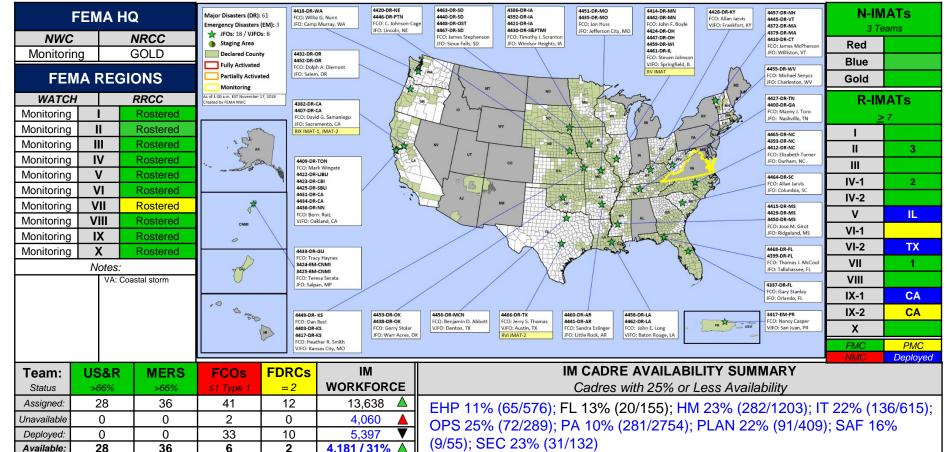
# Declaration Requests in Process – 2



State / Tribe / Territory - Incident Description	Туре	IA	PA	НМ	Requested
SD - Severe Storms, Tornadoes, and Flooding (Sep 9-26)		Х	Х	Х	Oct 25
SD – Severe Storms, Tornadoes, and Flooding (Aug 2-11) - Appeal	DR		Х	Х	Nov 5

## FEMA Common Operating Picture







# FEMA's mission is helping people before, during, and after disasters.