The Disaster Center is dedicated to the idea that disaster mitigation is cost effective and individuals pursuing their own interest are the greatest potential force for disaster reduction.

Please consider making a small donation to the Disaster Center



When disaster mitigation is cost effective, we are on the road to bringing disasters to an end.



FEMA

Daily Operations Briefing

Monday, May 27, 2019

8:30 a.m. EDT

Significant Activity – May 26-27



Significant Events:

- Memorial Day
- Flooding & Tornado Central U.S.

Tropical Activity:

- Atlantic: No significant activity affecting U.S. interests
- Eastern Pacific: Disturbance 1: Low (20%)
- Central Pacific: No significant activity affecting U.S. interests
- Western Pacific: No significant activity affecting U.S. interests

Significant Weather:

- Flooding/flash flooding Central U.S.
- Severe thunderstorms possible Central Plains to Ohio Valley
- Critical Fire Weather and Red Flag Warnings NM and TX

Declaration Activity:

Emergency Declaration Request – KS

Hurricane Season begins in 4 days

Flooding & Tornadoes – Central U.S.



Current Situation:

Severe weather and heavy rainfall continued across portions of the central U.S., prompting wide-spread Tornado and Flash Flood Warnings and increasing river and reservoir levels. A significant severe weather event is possible Monday evening into Tuesday from the Central and Southern Plains eastward to the Ohio Valley. The threat includes the potential for strong tornadoes (EF2+), very large hail (in excess of 2" in diameter), and damaging winds (in excess of 75 mph)

Lifeline Impacts:

Safety and Security:

- OK: NWS confirmed an EF-3 tornado impacted El Reno; hotel and trailer park damaged
- OK: Oklahoma City: Oklahoma City University, local church, and the state capital damaged
- OK: 1k Residents in Braggs are cut off from services by floodwaters; power is expected to take a
 week to restore; a temporary road is being built to provide ingress/egress

Food, Water, Sheltering

- 15 shelters open with 190 (-11) occupants (ARC Midnight Shelter Count)
 - o OK: 9 (-2) / 127 (+26)
 - o KS: 2 / 8 (-26)
 - o MO: 4 (+2) / 55 (+5)
 - Mandatory/voluntary evacuations remain in effect for OK and AR

Health & Medical:

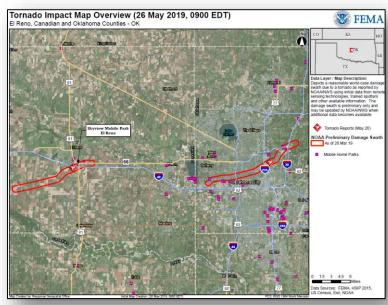
- · OK: Two confirmed fatalities and 83 injuries reported
- MO: 20 injuries attributed to flooding

Transportation:

- · Numerous highways and secondary roads closed or damaged in OK and AR
- · Previous unsecure barges have been secured; river travel unobstructed

Hazardous Materials:

- Multiple wastewater plants experienced bypasses; Muskogee wastewater plant is being shut down; Fort Gibson water and wastewater systems are without power
- Some areas under precautionary boil water orders



Flooding & Tornado – Central U.S.



Response:

State/Local

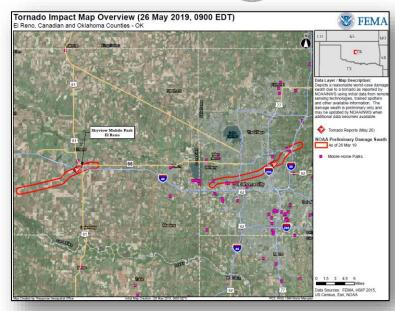
- KS EOC at Full Activation
- · AR EOC at Full Activation
- OK, MO, and IL EOCs at Partial Activation
- LA EOC at Monitoring; Governor requested an Emergency Declaration for 11 parishes
- OK, KS, and IA National Guards activated

FEMA Regions

- FEMA Region V
 - o RWC: Steady State, monitoring 24/7
 - o IMAT: Fully Mission Capable, prepared to respond
- FEMA Region VI
 - o RWC: Steady State, monitoring 24/7
 - RRCC: Level III, with select ESFs (day shift only)
 - IMAT-1: Deploying to AR EOC (arriving this afternoon)
 - o IMAT-2: Deployed to OK EOC
 - o 1 LNO deployed to OK EOC; 2 LNOs deployed to AR EOC
- · FEMA Region VII
 - o RWC: Enhanced Watch, 24/7
 - LNO deployed to KS EOC

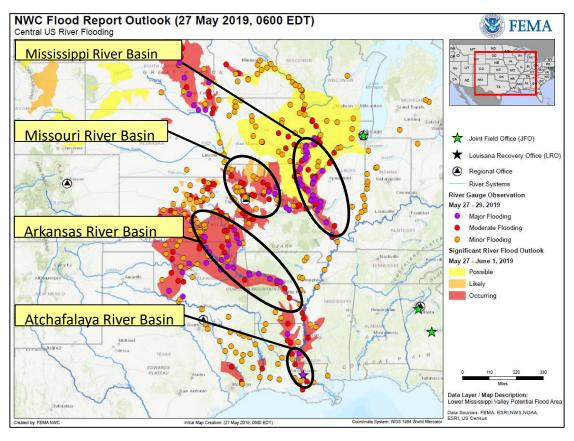
FEMA Headquarters

- NWC: Steady State, monitoring 24/7
- FEMA-3411-EM-OK approved for 10 counties



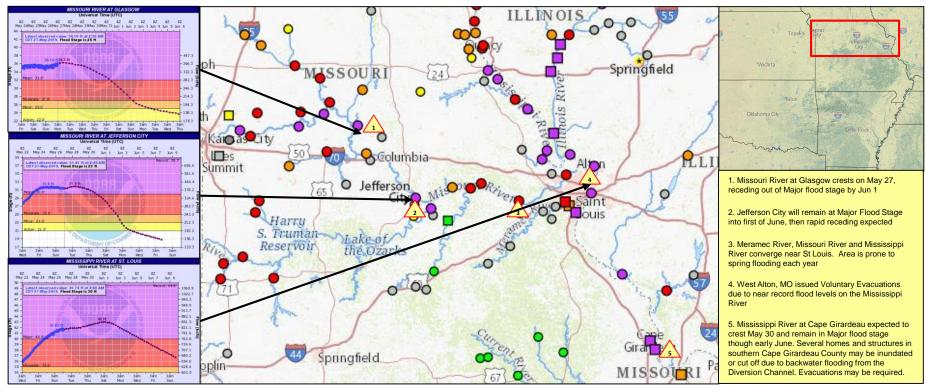
Flooding – Central U.S.





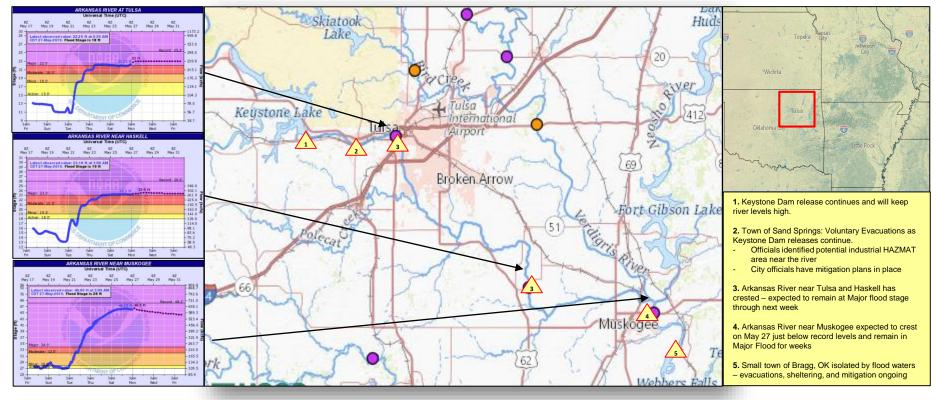
Missouri River Basin





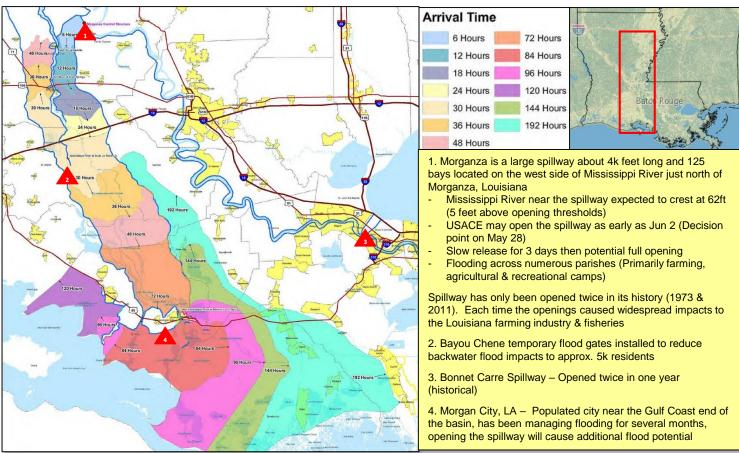
Arkansas River Basin





Atchafalaya River Basin



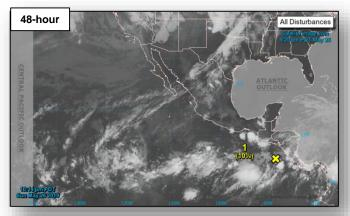


Tropical Outlook – Eastern Pacific



<u>Disturbance 1</u> (as of 2:00 a.m. EDT)

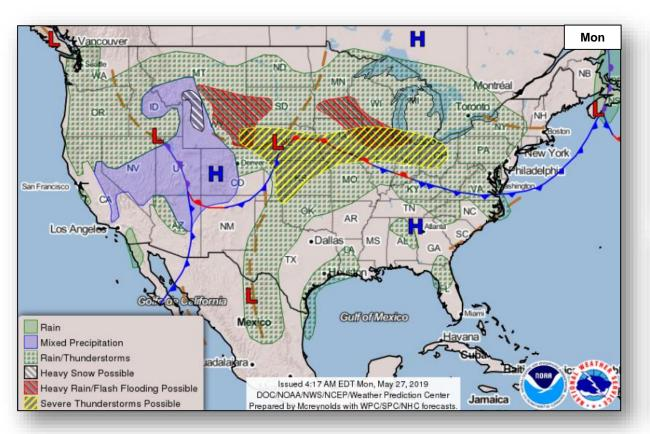
- · Over the far eastern Pacific
- Formation chance through 48 hours: Low (10%)
- Formation chance through 5 days: Low (20%)
- No threat to U.S. interests

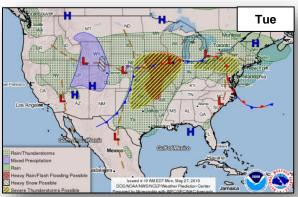




National Weather Forecast



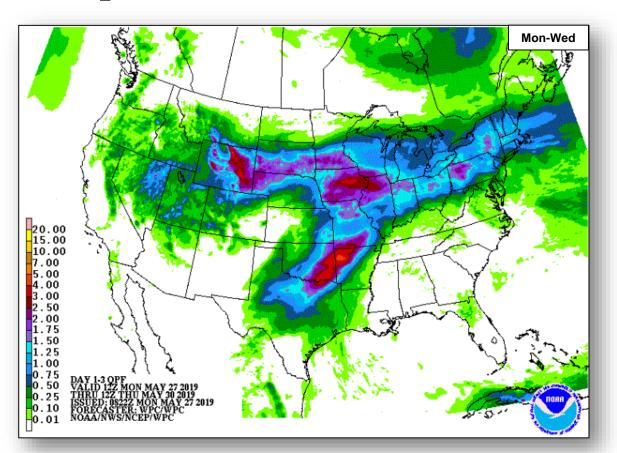


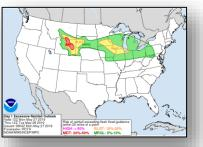




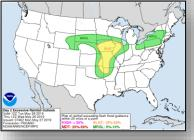
Precipitation Forecast







Mon



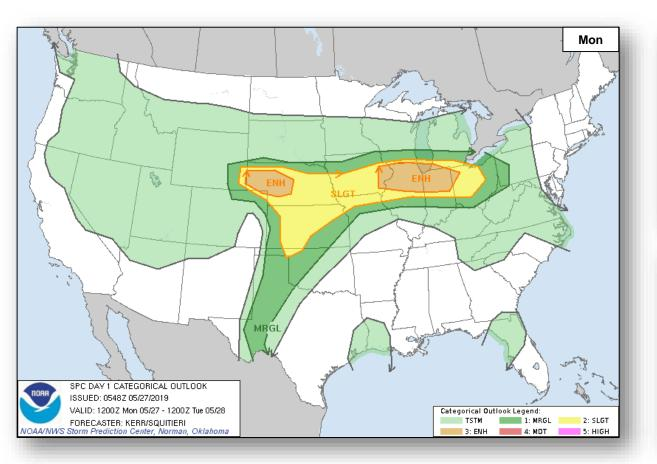
Tue

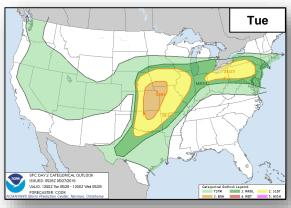


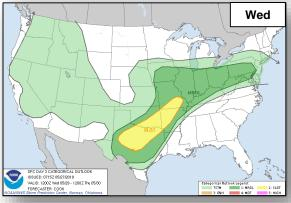
Wed

Severe Weather Outlook



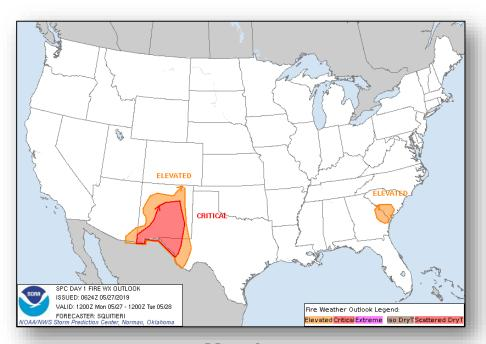


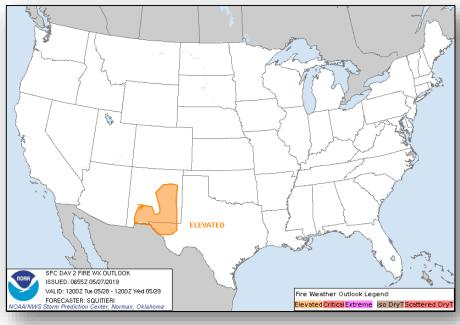




Fire Weather Outlook



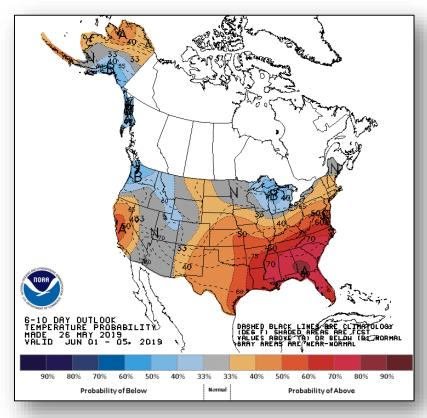




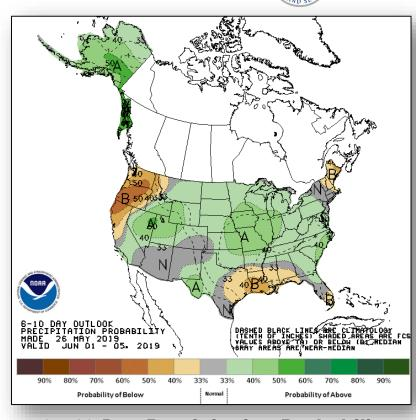
Monday Tuesday

Long Range Outlooks – June 1–5





6 - 10 Day Temperature Probability




6 - 10 Day Precipitation Probability

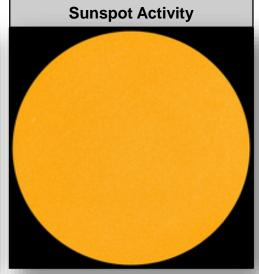
Space Weather



	Space Weather Activity	Geomagnetic Storms	Solar Radiation	Radio Blackouts
Past 24 Hours	None	None	None	None
Next 24 Hours	None	None	None	None

For further information on NOAA Space Weather Scales refer to: http://www.swpc.noaa.gov/noaa-scales-explanation





Joint Preliminary Damage Assessments



Pagion	State / Location	Event	IA/PA	Number of Counties		Start – End
Region				Requested	Complete	Start - Enu
IV	MS	Severe weather, tornadoes and flooding April 13-14, 2019	IA	0	0	N/A
	IVIS		PA	8	4	5/21 – TBD
V MI	N A I	Severe weather and flooding	IA	1	0	5/28-TBD
	May 1-3, 2019	PA	0	0	N/A	
VI OK*	OI/*	Severe weather April 30, 2019	IA	0	0	N/A
	UK		PA	25	9	5/16 – TBD

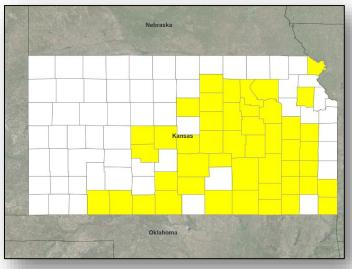
*PDAs temporarily suspended

Declaration Request

Kansas

- The Governor requested an Emergency Declaration on May 25 2019
- For severe storms, tornadoes, straight-line winds, flooding, and mudslides beginning April 28, 2019, and continuing
- Requesting Public Assistance for 46 counties





PA

Disaster Requests & Declarations



Declaration Requests in Process						Requests DENIED (since last report)
6	IA	PA	НМ	Date Requested	0	0
LA – DR Severe Storms and Tornadoes	Х	Х	Х	May 21, 2019		
SD – DR Severe Winter Storm, Snowstorms, and Flooding		Х	Х	May 21, 2019		
ID – DR Severe Storms, Flooding, Landslides, and Mudslides		Х	Х	May 22, 2019		
ND – DR Flooding		Х	Х	May 24, 2019		
LA – EM Flooding		Х		May 24, 2019		
KS – EM Severe storms, tornadoes, straight-line winds, flooding, and mudslides		X		May 25, 2019		

FEMA Common Operating Picture

0

0

28

Unavailable

Deployed.

Available:

0

0

36

0

25

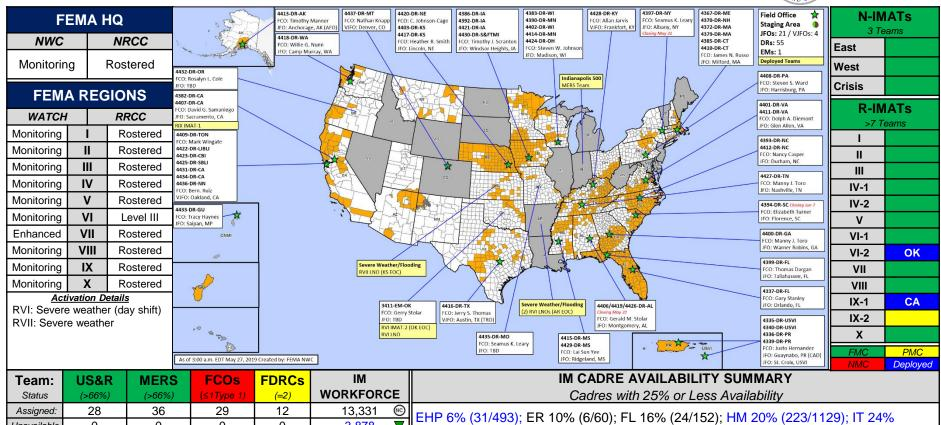
0

10

3.878

5.617





(160/658); LOG 22% (291/1325); OPS 21% (54/263); PA 8% (186/2456); PLAN 14%

(56/387); SAF 11% (6/53); SEC 17% (21/125)



FEMA's mission is helping people before, during, and after disasters.