The Disaster Center is dedicated to the idea that disaster mitigation is cost effective and individuals pursuing their own interest are the greatest potential force for disaster reduction.

Please consider making a small donation to the Disaster Center



When disaster mitigation is cost effective, we are on the road to bringing disasters to an end.



FEMA

Daily Operations Briefing

Sunday, January 31, 2016

8:30 a.m. EST

Significant Activity: Jan 30 - 31



Significant Events: None

Significant Weather:

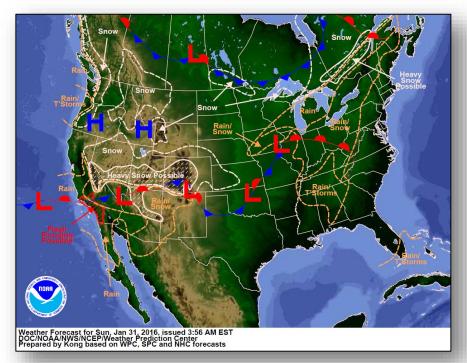
- Rain and thunderstorms Pacific Northwest; Southeast to Tennessee Valley
- Heavy snow possible Central Great Basin to Central Plains
- Rain Central CA to Southwest; Upper Mississippi Valley to Great Lakes
- Flash flooding possible Southern CA
- Snow Northern Intermountain to Northern Plains; Central Great Basin to Central Plains
- Rain and snow Southwest to Southern Rockies; Middle Mississippi Valley to Northeast
- Red Flag Warnings / Critical/Elevated Fire Weather Areas AZ, NM & TX
- Space weather: Past 24 hours none; next 24 hours none

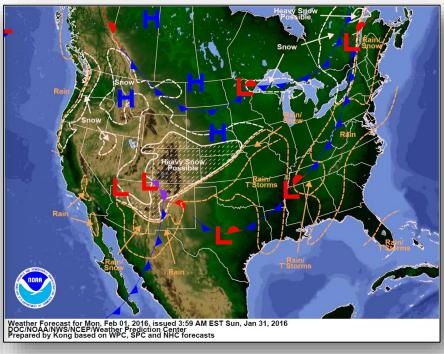
Earthquake Activity: No significant activity

Declaration Activity: None

National Weather Forecast



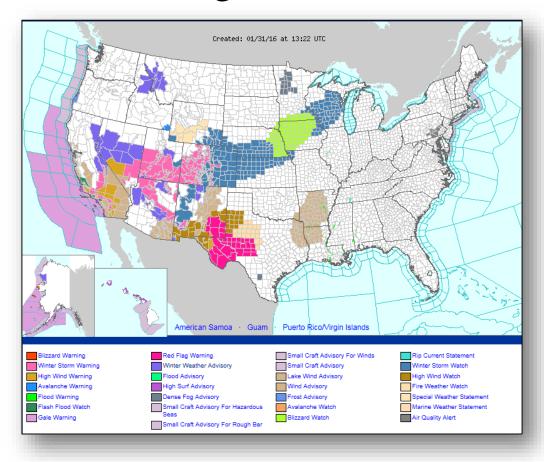




Today Tomorrow

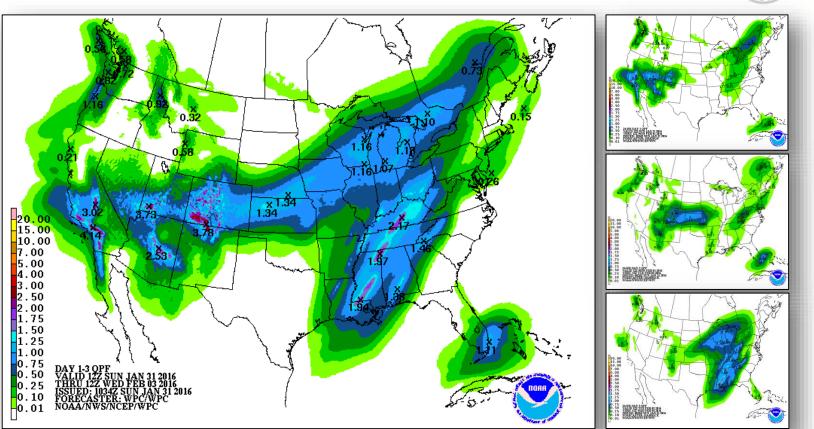
Active Watches/Warnings





Precipitation Forecast, 1-3 Day





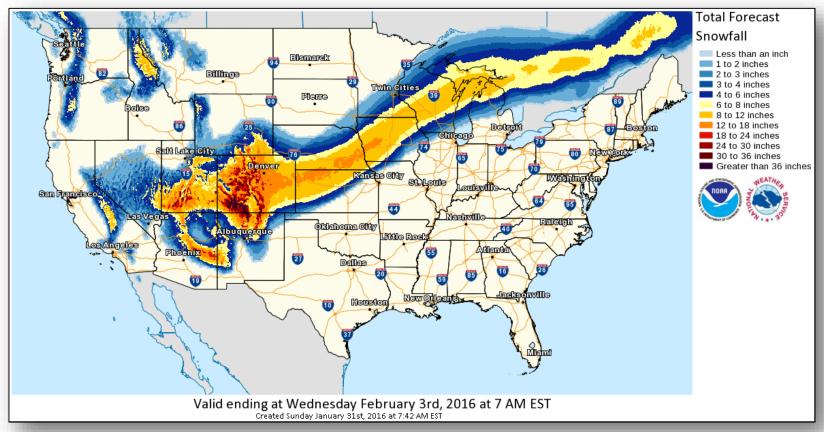
Day 1

Day 2

Day 3

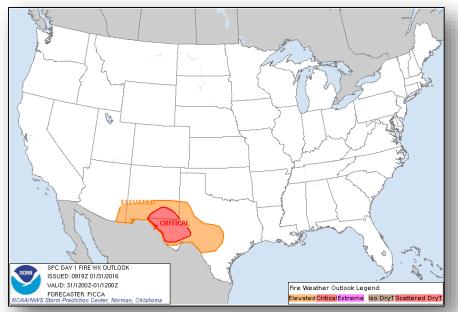
Total Forecast Snowfall

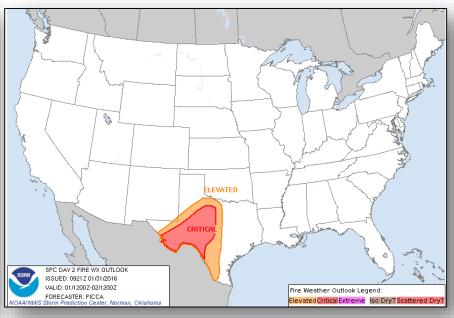




Fire Weather Outlook



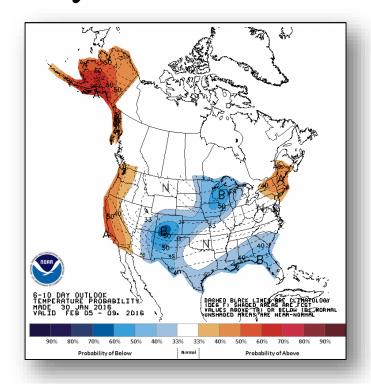


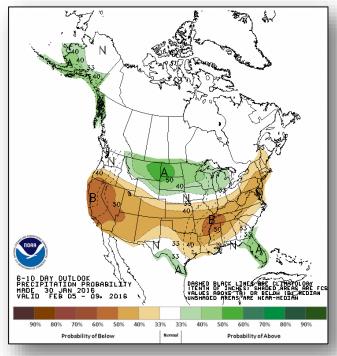


Today Tomorrow

6-10 Day Outlooks








Temperature Probability

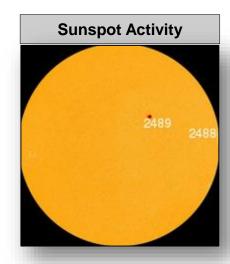
Precipitation Probability

Space Weather



	Past 24 Hours	Current	Next 24 Hours
Space Weather Activity	None	None	None
Geomagnetic Storms	None	None	None
Solar Radiation Storms	None	None	None
Radio Blackouts	None	None	None





Disaster Requests & Declarations



Declaration Requests in Process	Requests APPROVED (since last report)	Requests DENIED (since last report)	
7	Date Requested	0	0
LA – EM Severe Storms and Flooding	January 8, 2016		
ID – DR Severe Winter Storm	January 21, 2016		
WA – DR Severe Winter Storm, Tornadoes, Straight-line Winds, Flooding, Landslides, and Mudslides	January 25, 2016		
TX – DR Severe Winter Storms, Tornadoes, Straight-line Winds, Winter Storms, and Flooding	January 26, 2016		
AR – DR Severe Storms, Tornadoes, Straight-line Winds, and Flooding	January 26, 2016		
OK – DR Severe Winter Storms and Flooding	January 29, 2016		
DC – DR Snowstorm	January 29, 2016		

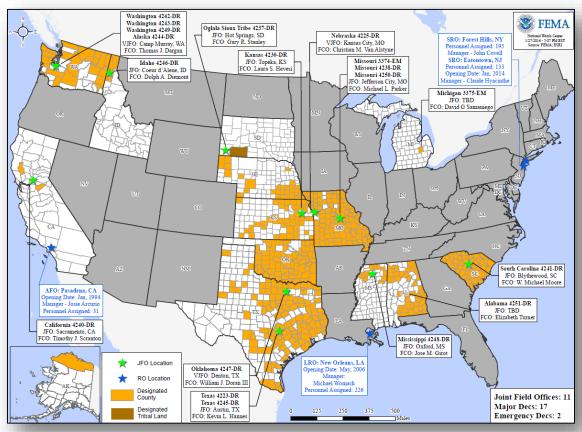
Wildfire Summary



Fire Name (County)	FMAG#	Acres burned	% Contained Est. Containment date	Evacuations (Residents)	Structures Threatened	Fatalities / Injuries						
	Oklahoma (1)											
Oak Grove Fire (Creek County)	FEMA-XXXX-FM-OK Approved January 29	700 (-2,300)	30% (+10%)	Voluntary (100)	0 / 770 (200 homes, 20 multiple residences)	0/0						

Open Field Offices as of January 31





Joint Preliminary Damage Assessments



Region	State / Location	Event	IA/PA	Number of	Start – End	
				Requested	Complete	
	NJ	Snowstorm	IA	3	0	2/1-TBD
	INJ	January 22-23, 2016	PA	17	0	2/1-TBD
l III	DC	Severe Winter Storm/Snowstorm January 22-23, 2016	PA	1	0	2/2-TBD
""	MD	Severe Winter Storm/Snowstorm January 22-23, 2016	PA	24	0	2/2-TBD
IV	GA	Severe Weather & Flooding December 23, 2015 – continuing	PA	33	27	1/20 – TBD
V	IL	Severe Storms & Flooding	IA	10	0	2/4-TBD
V	IL.	December 23, 2015 - January 13, 2016	PA	19	0	2/1-TBD
	AR	Severe Storms & Flooding	IA	19	19	1/11 – 1/22
l vi	AK	December 26, 2015 – continuing	PA	41	40	1/6 – TBD
V.	NM	Winter Storms December 26, 2015 - continuing	PA	5	0	1/29 -TBD
X	AK (St. George Island)	Winter Storm December 12-19, 2015	PA	1	1	1/26-1/28

FEMA Readiness – Deployable Teams /Assets



	Deployable Teams/Assets												
Resource	Status	Total	FMC Available						Partially Available	Not Available	Detailed, Deployed, Activated	Comments	Rating Criterion
FCO		39	21	54%	0	3	15	Only 2 Type 1 FCOs available	OFDC Readiness: FCO Green Yellow Red Type 1 3+ 2 1 Type 2 4+ 3 2				
FDRC		8	3	38%	0	0	5		Type 3 4 3 2 FDRC 3 2 1				
US&R		28	27	96%	0	1	0		Green = Available/FMC Yellow = Available/PMC Red = Out-of-Service Blue = Assigned/Deployed				
National IMAT		3	3	100%	0	0	0	Elements of IMAT East-1 Deployed to DC	Green: 3 avail Yellow: 1-2 avail Red: 0 avail (Individual N-IMAT red if 50% of Section Chiefs and/or Team Leader is unavailable for deployment.)				
Regional IMAT		13	7	54%	0	0	7	Deployed: RIV (Team 1) Deployed to AL RIV (Team 2) Deployed to MS RV (Team 1) Deployed to MS RV (Team 2) Deployed to MI RVI (Team 2) Deployed to TX RVII Deployed to MO RIX (Team 2) Demobilized RX Deployed to WA Available to re-deploy if needed: RVIII Deployed to OST, SD RIX (Team 1) Demobilized	Green: 7 or more avail Yellow: 4 - 6 teams available Red: > 8 teams deployed/unavailable R-IMAT also red if TL Ops/Log Chief is unavailable & has no qualified replacement				
MERS Teams		18	16	89%	0	0	2	1 Team Deployed to AL 1 Team Deployed to MI	Green = >66% available Yellow = 33% to 66% available Red = <33% available				

FEMA Readiness – National/Regional Teams



	National/Regional Teams												
Resource	Status	Total	FMC Available				Partially Available	Not Available	Status	Comments	Rating Criterion		
NWC		5	5	100%	0	0	Not Activated		• Green = FMC				
NRCC		2	344	89%	0	44	Not Activated		• Yellow = PMC • Red = NMC				
HLT		1	N/A	N/A	0	0	Not Activated						
DEST							Not Activated						
RRCCs		10	10	100%	0	0	Not Activated						
RWCs/MOCs		10	10	100%	0	0	Activated	Region IX RWC at Enhanced Watch (Jan 30-Feb 7 for Super Bowl)					



FEMA's mission is to support our citizens and first responders to ensure that as a nation we work together to build, sustain, and improve our capability to prepare for, protect against, respond to, recover from, and mitigate all hazards.