The Disaster Center is dedicated to the idea that disaster mitigation is cost effective and individuals pursuing their own interest are the greatest potential force for disaster reduction.

Please consider making a small donation to the Disaster Center



When disaster mitigation is cost effective, we are on the road to bringing disasters to an end.



FEMA

Daily Operations Briefing

Tuesday, September 18, 2018 8:30 a.m. EDT

Significant Activity – Sep 17-18



Significant Events: Remnants of Hurricane Florence

Tropical Activity:

- Atlantic Remnants of Florence; Tropical Depression Joyce
- Eastern Pacific Disturbance 1: Medium (40%); Disturbance 2: Low (20%)
- Central Pacific No new tropical cyclone are expected during next 48 hours
- Western Pacific No activity affecting U.S. interests

Significant Weather:

- Heavy Rain / Flash Flooding possible Middle Mississippi Valley, Mid-Atlantic, & Northeast
- Elevated / Critical Fire Weather NV, UT, CO, & WY
- Red Flag Warnings UT & WY

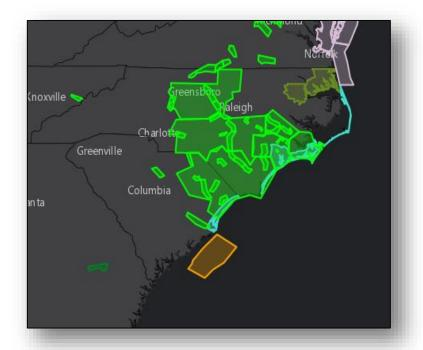
Declaration Activity:

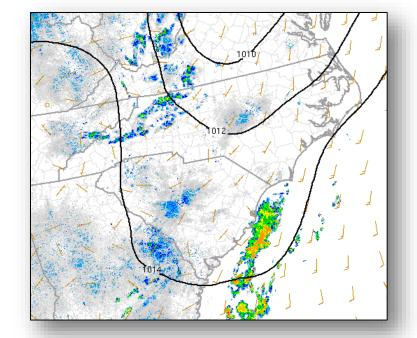
Amendment No. 1 to FEMA-4393-EM-NC

Flooded Areas of NC/SC

FEMA

Tuesday / Wednesday Weather Outlook:

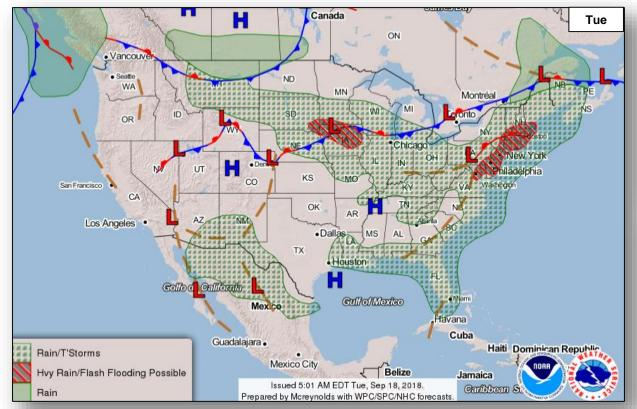


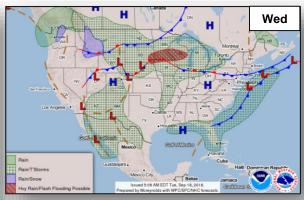


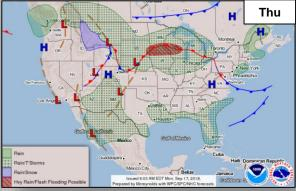
- Hot, humid with heat index near 100
- Isolated thunderstorms
- Continued hot, humid Wednesday; no thunderstorms

National Weather Forecast



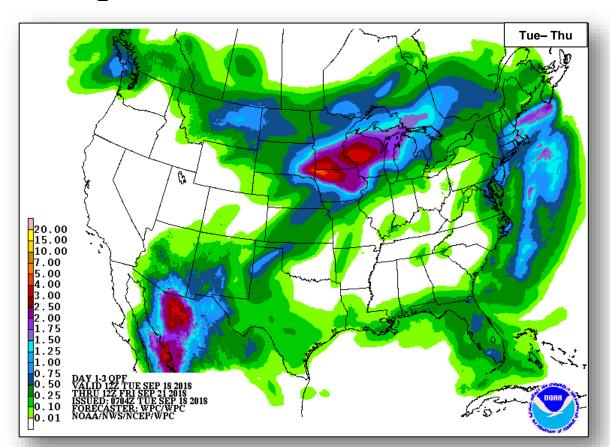


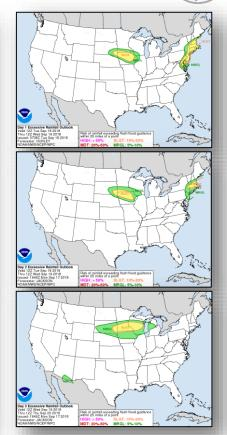




Precipitation / Excessive Rainfall Forecast







Tue

Wed

Thu

Tropical Cyclone Florence – Lifelines



Safety & Security

- NC: 700+ people evacuated to area shelters due to 2 overtopped dams in Scotland County
- SC: Confirmed dam breaches: Spring Lake in Darlington County, Chatham Lake in Chesterfield County, & Lake Darpo in Darlington County; assessments ongoing / coordinated reconnaissance for high-hazard dams
- Levee Breaches: NC: 5; SC: 3

Food, Water and Shelter

- Shelters: Validation of numbers expected this morning.
- NC: 23 (-80) Public Water Systems with Restrictions affecting 324,285 (-215,370) persons

Health and Medical

- NC: 25 (+9) confirmed fatalities
- SC: 5 confirmed fatalities
- NC: 39 hospitals in the affected area; 1 (-1) closed, 5 operating on generator power, 2 (+1) sheltering in place, 4 operating emergency departments only, 31 (-2) open

Energy:

- NC: Duke Energy reports over 1.2 million affected customers have power restored; up 200,000 since last report
- Restorations largely completed; CO-OPs releasing MA crews
- Fluctuations typical for large-scale restoration efforts & may affect customers/responders

Transportation



Hazardous Waste

- NC: DEQ identified 1,338 of 1,995 (67%) of North Carolina Community Water Systems as fully operational
- SC: 583 community water systems, 163 public water systems, & 391 wastewater facilities in coastal SC; assessments to be conducted as situation permits
- <u>Communications</u>: Majority of Cell Service operational additional in 2-3 days to bring up additional towers/service

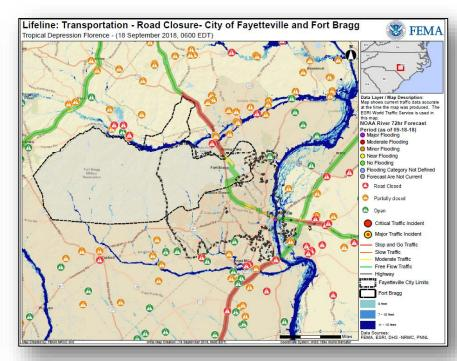


Potentially Isolated Communities



- US&R System in coordination w/Local & Federal partners; completed 789 evacuations, 176 rescues, 145 assistances, 1,602 shelter in place checks, and 248 animal evacuations to date
- USCG S&R teams completed 425 rescues and 234 animal rescues
- NC: 700+ people evacuated to area shelters due to 2 overtopped dams in Scotland County
- SC: Confirmed dam breaches: Spring Lake in Darlington County, Chatham Lake in Chesterfield County, & Lake Darpo in Darlington County; assessments ongoing / coordinated reconnaissance for high-hazard dams





Tropical Cyclone Florence – Response



FEMA HQ

- NRCC at Level I, 24/7 with all LNOs and ESFs
- National IMAT East-1 deployed to NC EOC
- Composite IMAT deployed to SC EOC
- Interagency VTCs daily at 12:30 p.m. EDT
- MERS assets deployed
- US&R: Red IST deployed to Raleigh, NC
- Region VIII IMAT deployed to NC EOC
- Region V IMAT deployed to FEMA HQ (DC)
- Region I IMAT demobilizing from VA today

Region IV

- RRCC at Level I, 24/7
- · LNOs deployed to NC & SC
- DCO/DCE deployed to NC & SC
- IMAT 1 deployed to NC; IMAT 2 deployed to SC

North Carolina (FEMA-4393-DR-NC & 3401-EM-NC):

- EOC at Full Activation; State of Emergency declared
- US&R: Red IST, 5 Type 1; 4 Type 3; 16 MRP Water Teams

South Carolina (FEMA-4394-DR-SC & FEMA-3400-EM-SC):

- · EOC at Full Activation; State of Emergency declared
- US&R: 2 Type 1; 1 MRP Water Team; 1 HEPP

<u>Tennessee</u>: EOC at Monitoring (EMAC support)

Kentucky: EOC at Monitoring (EMAC support)

Region III

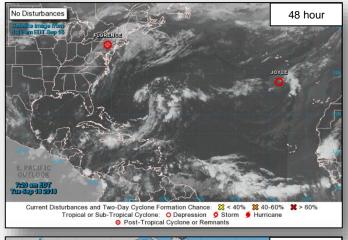
- RRCC returned to Normal Operations; RWC at Enhanced Watch (day shift)
- 2 IMATs (Type III) deployed to VA
- <u>Virginia</u> (FEMA-3403-EM-VA): EOC at Full Activation; State of Emergency declared
- US&R: 2-Type 3; 3 MRP Water Teams
- Delaware: EOC at Monitoring
- Pennsylvania: EOC Activated

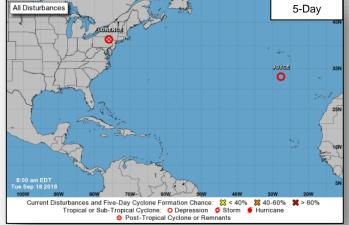
Tropical Outlook – Atlantic

Tropical Depression Joyce (Advisory #23 as of 8:00 a.m. EDT)

- 355 miles S of the Azores
- Moving SSE at 6 mph; max sustained winds 35 mph
- Expected to become remnant low later today or tonight
- No coastal watches or warnings in effect







Tropical Outlook – Eastern Pacific

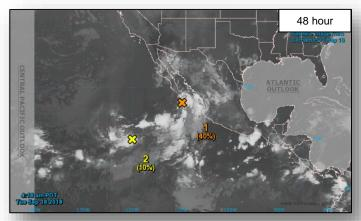


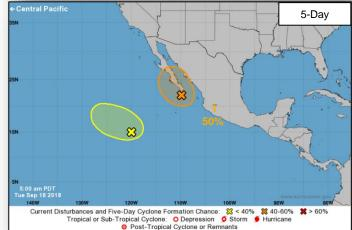
Disturbance 1 (as of 5:00 a.m. EDT)

- Located a few hundred miles SE of the southern tip of Baja California Peninsula, Mexico
- Although conditions appear conducive for tropical cyclone formation, the large size of the system suggests that any development should be slow to occur
- Likely to become a tropical depression by Wednesday
- Formation chance through 48 hours: Medium (40%)
- Formation chance through 5 days: Medium (40%)

Disturbance 2 (as of 5:00 a.m. EDT)


- 800 hundred miles SW of the southern tip of Baja California Peninsula, Mexico
- Environmental conditions are expected to be marginally conducive for some gradual development of this system over the next several days
- Formation chance through 48 hours: Low (10%)
- Formation chance through 5 days: Low (20%)

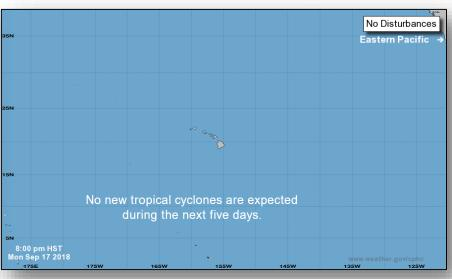




Tropical Outlook – Central Pacific





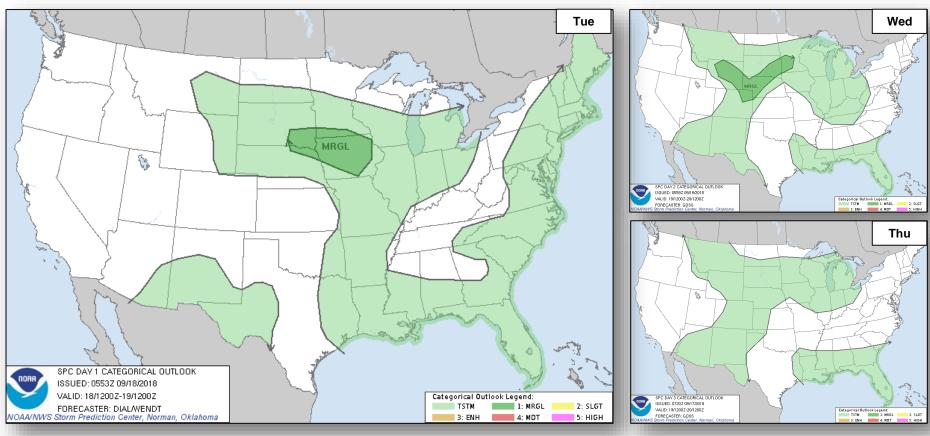


48 Hour Outlook

5 Day Outlook

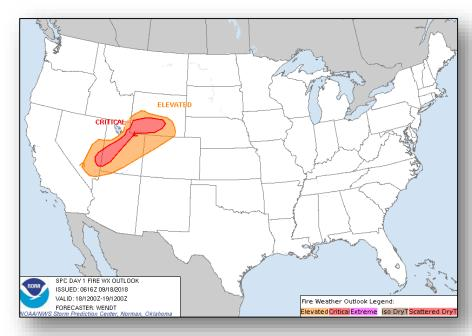
Severe Weather Outlook

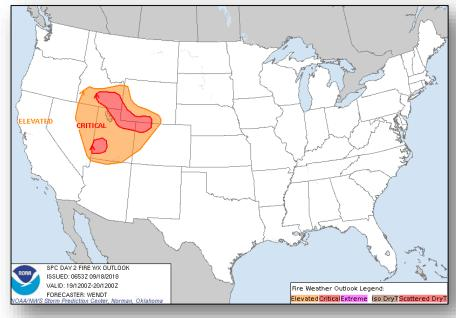




Fire Weather Outlook





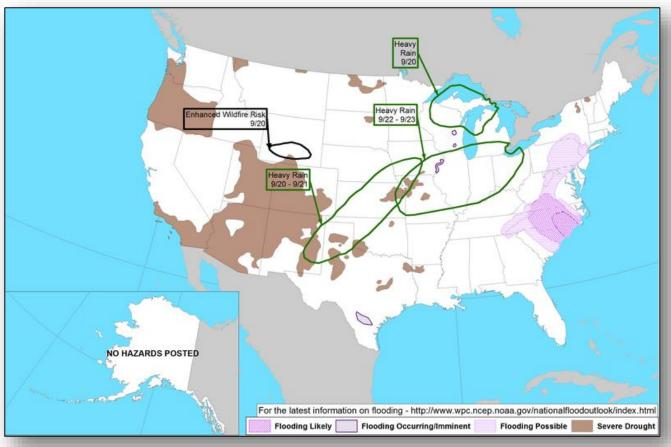


Tuesday

Wednesday

Hazards Outlook – Sep 20-24







Space Weather



	Space Weather Activity	Geomagnetic Storms	Solar Radiation	Radio Blackouts
Past 24 Hours	None	None	None	None
Next 24 Hours	None	None	None	None

For further information on NOAA Space Weather Scales refer to: http://www.swpc.noaa.gov/noaa-scales-explanation





Disaster Requests & Declarations



Declaration Requests	Requests APPROVED (since last report)	Requests DENIED (since last report)				
7	IA	PA	НМ	Date Requested	0	0
LA – DR Flooding		Х	Х	June 29, 2018		
Cheyenne River Sioux Tribe – DR Severe Storm and Straight-line Winds	х	Х	Х	August 17, 2018		
Oglala Sioux Tribe – DR Severe Storms, Tornadoes, and Straight-line Winds	х		Х	August 27, 2018		
NJ – DR Severe Storms and Flooding	Х		Х	August 30, 2018		
HI – DR Hurricane Lane and Wildfires		Х	Х	September 5, 2018		
PA – (Appeal) DR Severe Storms, Flooding, and Landslides		Х	Х	September 7, 2018		
NY – DR Severe Storms and Tornadoes		Х	Х	September 9, 2018		

Disaster Amendments



Amendment	Date Issued	Action	
Amendment No. 1 to FEMA-4393-EM-NC	September 17, 2018	Added 10 counties for IA and debris removal and emergency protective measures (Categories A and B), including direct Federal assistance, under the Public Assistance program	

Readiness – Deployable Teams and Assets



Resource	Force Strength	Available	Deployed	Other	Cadres witl	h 25% or Less Availability
IM Workforce	11,856 🛦	1,951 ▼17%	6,496 ▲	3,409); FL 23% (36/157); FM 20% (54/265); HR 4% (11/235); IA 18% PS 10% (27/259); PA 10% (183/1,811); PLAN 6% (22/339); SAF 9%
National IMATs* (1-2 Teams)	East 1: Composite: West:	Deployed Deployed B-2		1	4375-DR-NE 4388-DR-MT FCO: James Stephenson R.VIII HQ Denver, CO 4387-DR-NE 4387-DR-NE 4387-DR-NE 4387-DR-NE 4392-DR-IA 4392-DR-IA FCO: Timothy J. Scrantor	4359-DR-WV 4378-DR-WV 4378-DR-WD 4376-DR-MD 4376-DR-MD FCO: Steven S. Ward JFO: Charleston, WV 4378-DR-WD 4376-DR-MD 4376-DR-MD 4368-DR-NJ FCO: Lai Sun Yee VJFO: Colts Neck, NJ JFOs: 10 DRS: 40
Regional IMATs (< 3 Teams)	Assigned: Available: PMC / NMC: Deployed:	13 2 2 9	FC JF	IO2-EM-CNMI CO: Willie G. Nunn O: TBD VII IMAT, R-IX LNO	C. Johnson-Cage JFO: Windsor Heights, IA	EMs: 4 Deployed Teams (Location) Hurriane Florence NRCC Support (DC) R-V IMAT, MERS
National ISBs (0 Teams)	Team A Team B Team C	Deployed Deployed Deployed		\$*		3403-EM-VA FCO: Donald Keldsen JFO: TBD R-IJIMAT R3 IMAT x 2 (Type III)
US&R (≥ 33%)	Assigned: Available: PMC / NMC: Deployed:	28 4 (+2) 2 22 (-2)		rphoon Mangkhut ERS, R-IX LNO	U 00 ★ U0	USRR: 2-Type 3, 3-MRP Water Teams 4593-PA-NC FCO: Albert Lewis JFO: TBD N-MATEL: R-VIII JMAT
MERS (33-65%)	Assigned: Available: PMC / NMC: Deployed:	36 19 0		3404-EM-HI 3399-EM-HI FCO: Dolph A. Die 4366-DR-HI		R-IV IMAT 1 (IXC EOC) MES, SIV LNO US-R: Red IST, 5-Type 1, 1-Type 3, 16-MRP Water Teams
FCO (≤ 1 Type I)	Assigned: Available: PMC / NMC: Deployed:	33 13 2 18	. • •	FCO: Benigno Ber JFO: Honolulu, HI R-IX IMAT-1 (JFO)		FCO: Elizabeth Turner JFO: TBD R-IV IMAT 2 (SC EOC) Composite IMAT MERS, R-IV LNO JFO: Orlando, FL US&R: 2-Type 1, 1 MRP Water Team, 1 HEPP
FDRC (≥ 3)	Assigned: Available: PMC / NMC: Deployed:	14 2 (-1) 3 9 (+1)	As of 3:00 a.m. EC	OT Sep 18, 2018		4336-DR-PR 4339-DR-PR 4339-DR-PR FCC: Justo Hernandez JFC: Guaynabo, PR MERS MERS 4335-DR-USVI 4340-DR-USVI FCO: Christopher Harnett JFO: St. Croix, USVI

^{*} B-2 Status: Assemble ≤ 2-hrs, On Site ≤ 18-hrs; B-48 Status: Assemble and deploy ≤ 48hrs; Charlie Status: No team assemble time requirement

FEMA Readiness – Activation Teams



Status		Activated Team	Activation Level	Activation Times	Reason / Comments
NWC	Steady State				
NRCC	Activated	Blue	Level I	24/7	Tropical Activity – Atlantic
HLT	Activated				
RWC / MOCs (10 Regions)	Activated	Region III	Enhanced Watch	Dayshift only	Hurricane Florence
RRCCs (10 Regions)	Activated	Region IV	Level I	24/7	Hurricane Florence



FEMA's mission is helping people before, during, and after disasters.