

# **FEMA**Daily Operations Briefing

Friday, April 18, 2014 8:30 a.m. EDT

### Significant Activity: Apr 17 - 18



#### **Significant Events:**

Mudslide Recovery – Snohomish County, WA

#### **Significant Weather:**

- Heavy rainfall across Southeast
- Potential for severe weather across central Florida
- Isolated Dry Thunderstorms AZ, NM, CO, & UT
- Red Flag Warnings None
- Elevated/Critical Fire Weather Areas Isolated Dry Thunderstorms AZ, NM, CO, & UT
- Space Weather: No space weather storms observed in the past 24 hrs; None predicted next 24 hrs

#### **FEMA Readiness:**

Type II IMATs from Regions V and VII are NMC due to personnel and/or equipment issues

#### **Disaster Activity:**

Major Disaster Declaration (FEMA-4172-DR) for Montana

## Mudslide Recovery - Washington

## **FEMA**

#### March 22, 2014

• Large mudslide occurred in Snohomish County (pop.745,913) near town of Oso (pop. 180)

#### **Impacts**

- ▲ 39 confirmed fatalities; 4 (-2) people remain missing and/or unaccounted for
- 43 structures affected; 37 destroyed and 6 damaged

#### State/Local

- Governor declared State of Emergency
- WA State & Snohomish County EOCs remain activated
- US&R WA TF-1 deployed as a state asset
- ▲ 187 (-7) National Guard supporting operations

#### <u>Federal</u>

- Major Disaster Declaration FEMA-4168-DR approved April 2, 2014
- Three (DRCs) open; JFO open in Everett, WA; 3 MCOVs deployed to WA
- ▲ US Forest Service Type 2 IMT; US&R IST Blue & WATF-1; 5 (-20) Canine Search Teams remain deployed to WA (ESF#9 SITREP 4/16 as 5:00 p.m. EDT)
- Region X RRCC remains at Watch/Steady State; IMAT deployed to ICP; LNO deployed to WA SEOC



http://snohomishcountywa.gov/2356/Photos

## Disaster Requests & Declarations



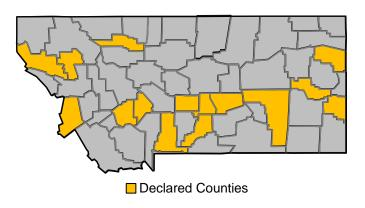
Declaration Requests in Process	Requests APPROVED (since last report)	Requests DENIED (since last report)	
1	Date Requested	1	0
IN – DR (Appeal) Severe Winter Storm	April 8, 2014		
MT – DR Ice Jams & Flooding	April 11, 2014	Declared April 17, 2014	

#### Major Disaster Declaration Approved – MT W FEMA



#### **FEMA-4172-DR**

- Major Disaster Declaration approved April 17, 2014 for State of Montana
- For Ice Jams and Flooding that occurred March 1-16, 2014
- Provides:
  - Public Assistance for 15 counties
  - Hazard Mitigation Statewide
- FCO Gary R. Stanley



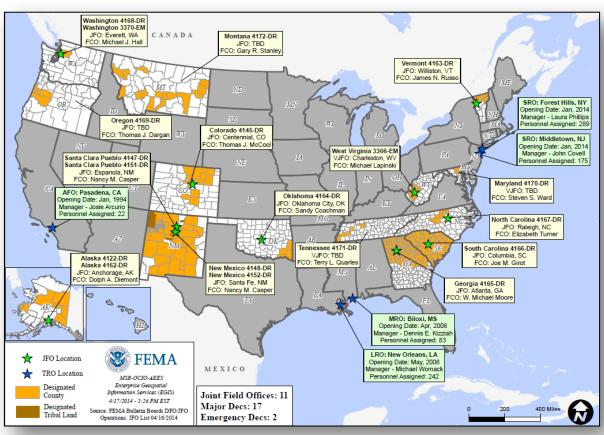
## Joint Preliminary Damage Assessments



Region State / Location	State /	<b>-</b>	14/04	Number o	
	Event	IA/PA	Requested	Complete	Start – End
X WA	Mudslide	IA	1	1	3/22 – 3/26
	March 22, 2014	PA	1	0	3/22 - TBD

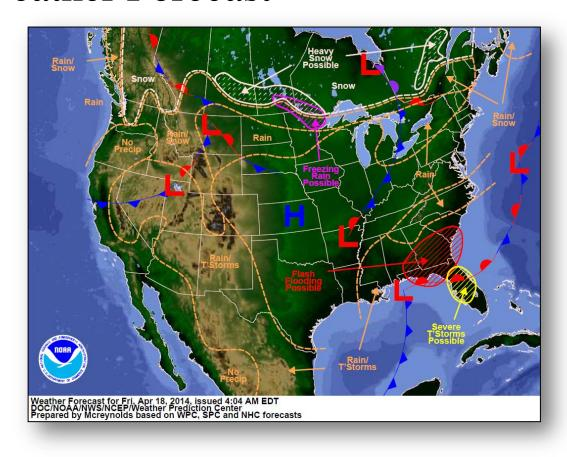
## Open Field Offices as of April 18, 2014





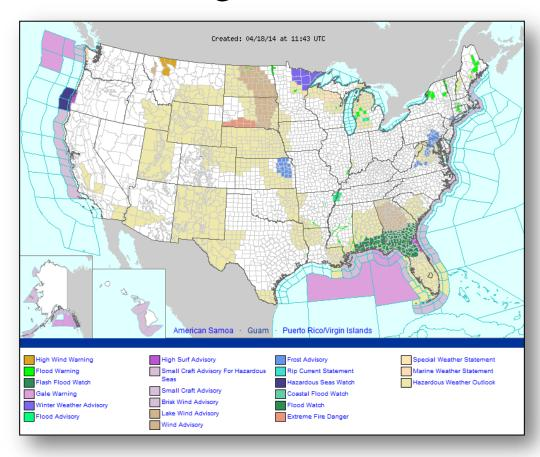
#### National Weather Forecast





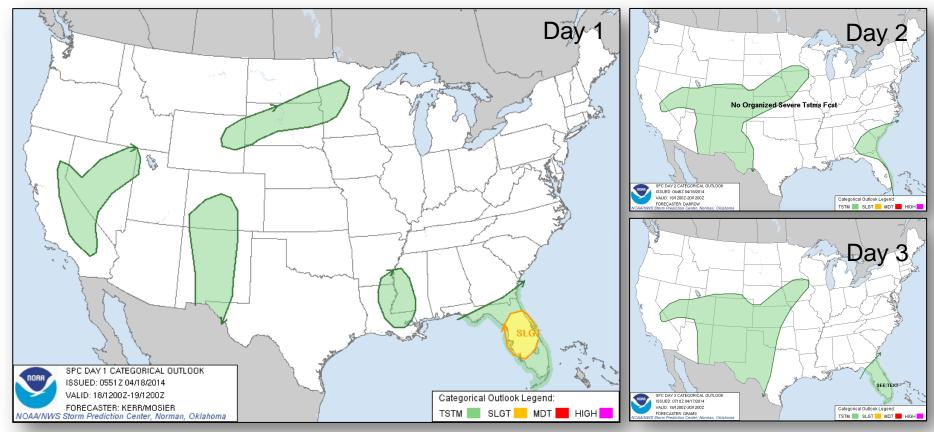
## Active Watches/Warnings





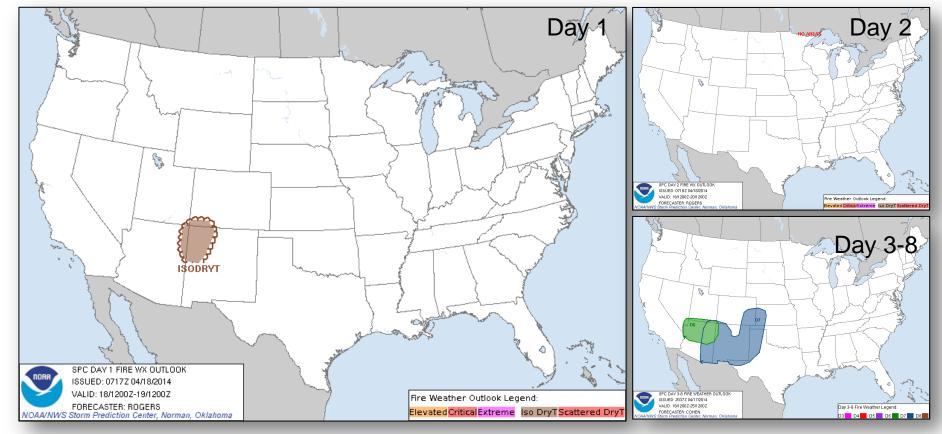
## Convective Outlooks Day 1





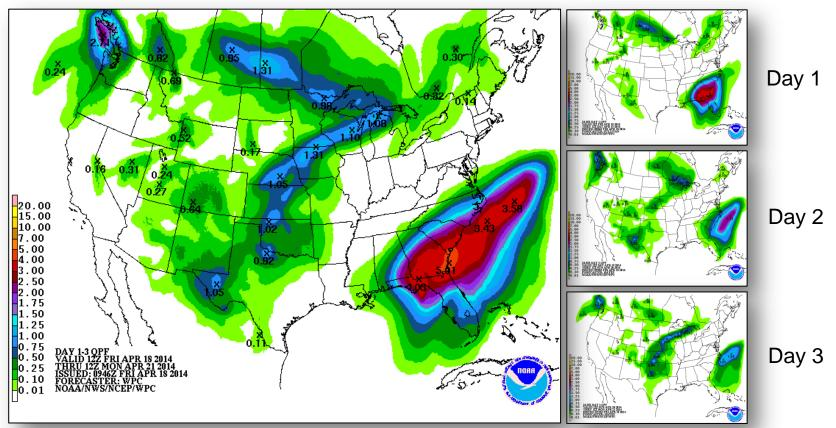
#### Critical Fire Weather Areas Days 1 - 8





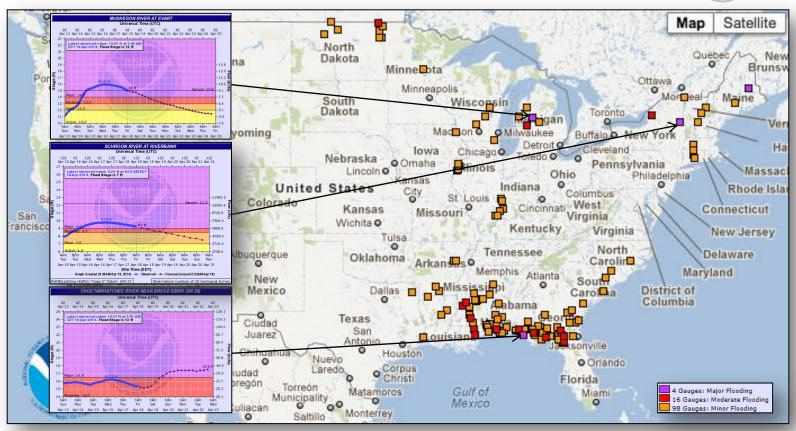
## Precipitation Forecast – 3 Day





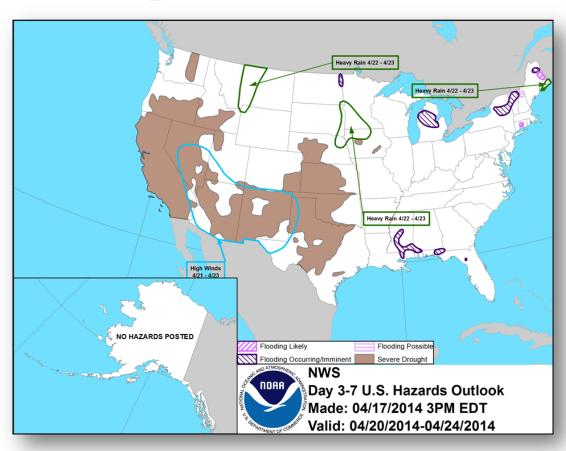
#### River Forecast





## Hazard Outlook: April 20 – 24

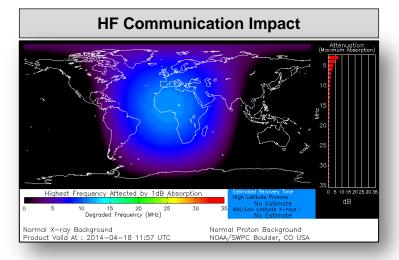


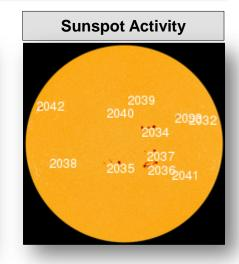


## Space Weather



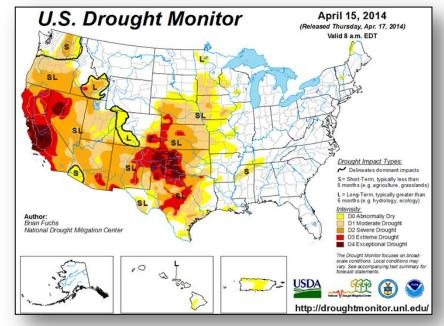
NOAA Scales Activity (Range: 1/minor to 5/extreme)	Past 24 Hours	Current	Next 24 Hours
Space Weather Activity:	None	None	None
Geomagnetic Storms	None	None	None
Solar Radiation Storms	None	None	None
Radio Blackouts	None	None	None

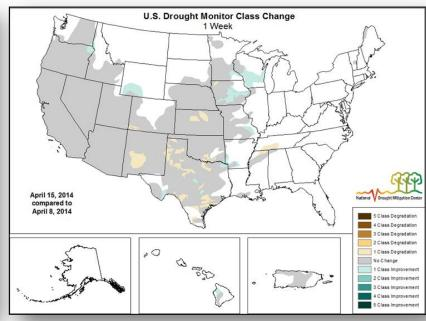




## U.S. Drought Monitor – as of April 15







#### FEMA Readiness – Deployable Teams/Assets



Deployable Teams/Assets																							
Resource	Status	Total	Available		Available		Available		Available		Available		Available		Available		Available		Partially Available	Not Available	Deployed Activated	Comments	Rating Criterion
FCO		39	21	53%	0	5	16		OFDC Readiness:  FCO Green Yellow Red Type 1 3+ 2 1 Type 2 4+ 3 2 Type 3 4 3 2														
FDRC		9	5	56%	0	0	4		Type 3 4 3 2 FDRC 3 2 1														
US&R		28	26	92%	1	1	0	NM-TF1 (Yellow – Conditional) IST Blue deployed to WA WA-TF1 (Red-deployed to WA as state asset)	Green = Available/FMC     Yellow = Available/PMC     Red = Out-of-Service     Blue = Assigned/Deployed														
National IMAT		3	2	67%	0	0	1	IMAT West deployed to WA for mudslide	Green: 3 avail     Yellow: 1 avail     Red: 0 avail Individual N-IMAT red if 50% of Section Chiefs and/or Team Leader is unavailable for deployment.														
Regional IMAT		13	7	54%	0	2	4	Region IV deployed to NC & SC Region VI deployed to OK Region X deployed to WA Not Mission Capable: Region V: Personnel shortages Region VII: Personnel/equipment shortages	Green: 7 or more avail Yellow: 4 - 6 teams available Red: > 8 teams deployed/unavailable R-IMAT also red if TL Ops/Log Chief is unavailable and has no qualified replacement.														
MCOV		55	50	91%	0	2	3	2 not available – maintenance     3 deployed to WA for mudslide	Green = Available/FMC     Yellow = Available/PMC     Red = Out-of-Service     Blue = Assigned/Deployed														

#### FEMA Readiness – National/Regional Teams



National/Regional Teams									
Resource	Status	Total	Available		Partially Available	Not Available	Deployed/ Activated	Comments	Rating Criterion
NWC		5	5	100%	0	0	24/7		
NRCC		2	356	93%	0	26	Not Activated		• Green = FMC • Yellow = PMC
HLT		1	1	100%	0	0	Not Activated		• Red = NMC
DEST							Not Activated		
RRCCs		10	10	100%	0	0	Not Activated		
RWCs/MOCs		10	10	100%	0	0	24/7		



FEMA's mission is to support our citizens and first responders to ensure that as a nation we work together to build, sustain, and improve our capability to prepare for, protect against, respond to, recover from, and mitigate all hazards.