FEMA National Watch Center Daily Operations Briefing Thursday, June 24, 2021

8:30 a.m. ET



National Current Ops / Monitoring

| New Significant Incidents / Ongoing Ops COVID-19 Partial Building Collapse - Surfside, FL | Hazard Monitoring Severe thunderstorms, heavy rain, flash flooding possible - Central Plains to Midwest Tropical Activity: Atlantic: Disturbance 1: Low (10%) Disturbance 2: Medium (40%) Eastern Pacific: Disturbance 1: High (90%) | | | |
|---|---|--|--|--|
| Disaster Declaration Activity None | Event Monitoring None | | | |



Partial Building Collapse – Surfside, FL

<u>Current Situation</u>: At 1:51 a.m. ET last night a 13-story apartment/condo building partially collapsed in Surfside, FL. Extent of damage and cause of the collapse is unknown at this time, but there are indications that an unknown number of people trapped in the building. Over 74 first responder units are on scene to assist Miami Beach Fire Department. There have been no requests for state or FEMA assistance

Impacts: (source: FEMA Region IV SPOTREP as of 4:46 a.m. ET; U&SR as of 6:19 a.m. ET) Safety & Security:

- 72 of the 136 units involved in the collapse; remaining structure compromised
- Unknown number of individuals trapped

Food, Water, & Sheltering

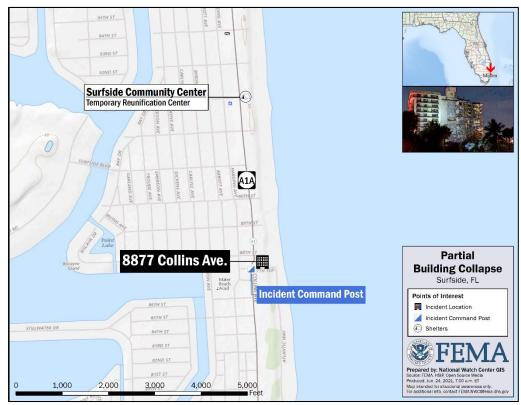
- Residents in unaffected portions of the structure have been evacuated Health & Medical
- 20+ injuries / 1 fatality reported at this time

Transportation

Several local road closures in the immediate area

State / Local Response:

- Miami-Dade County EOC at Partial Activation (Partial Building Collapse)
- Unified Command established
- Miami-Dade and Broward County supporting through Mutual Aid
- Elements of FL-TF1 and FL-TF-2 utilized
- FL EOC at Partial Activation (COVID-19)



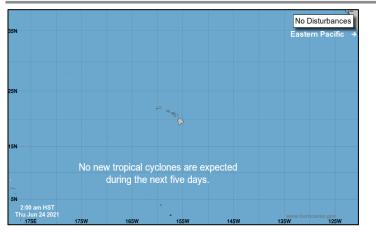
FEMA / Federal Response

- Region IV RWC is monitoring; IMAT-1 and IMAT-2 available
- NWC is monitoring
- FL TF-1 & TF-2 is green for national-level response

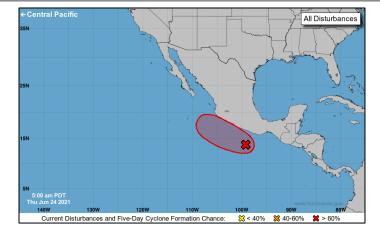


Tropical Outlook – Five Day

Central Pacific



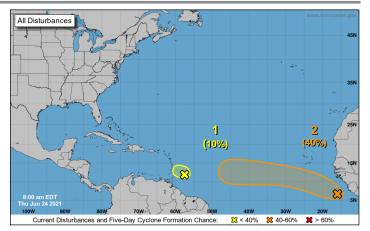
Eastern Pacific



Disturbance 1 (As of 8:00 a.m. ET)

- Thunderstorms a couple hundred miles S of southern Mexico
- Conditions conducive for further development as the system moves WNW at 10 mph
- 48-hour formation chance: High (80%)
- 5-day formation chance: High (90%)

Atlantic



Disturbance 1 (As of 8:00 a.m. ET)

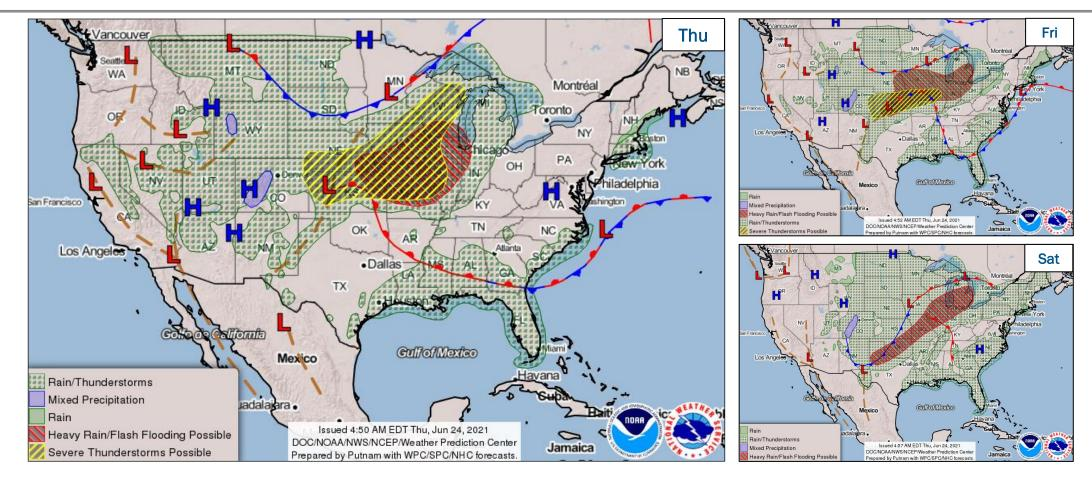
- 200 miles E of Barbados
- Further development unlikely
- 48-hour formation chance: Low (10%)
- 5-day formation chance: Low (10%)

Disturbance 2 (As of 8:00 a.m. ET)

- Tropical wave expected to emerge off the coast of Africa
- Small tropical depression could form next week
- 48-hour formation chance: Low (near 20%)
- 5-day formation chance: Low (40%)

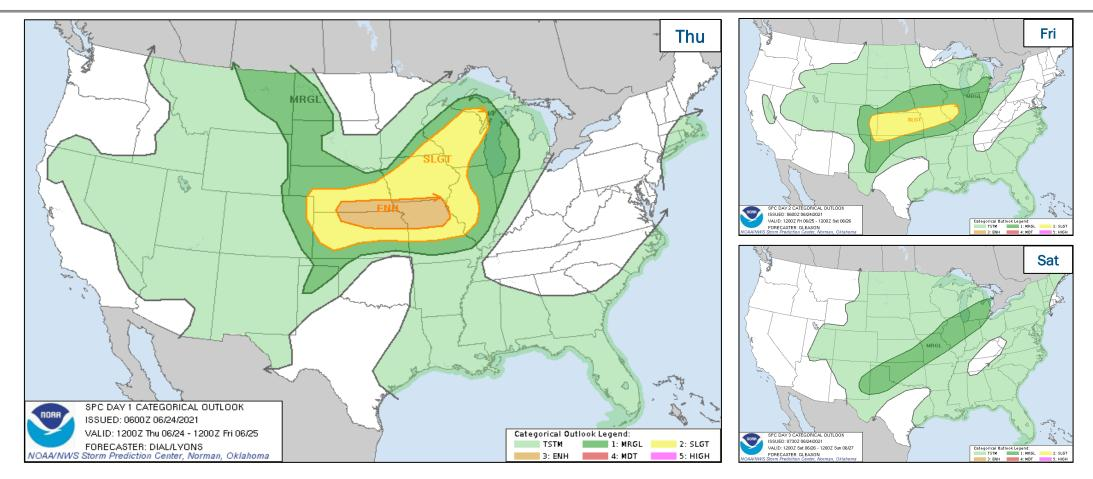


National Weather Forecast



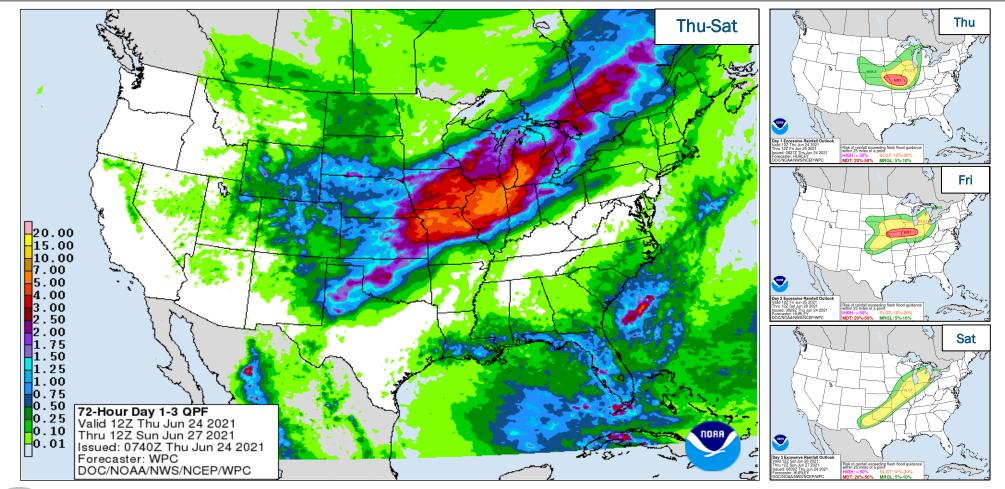


Severe Weather Outlook



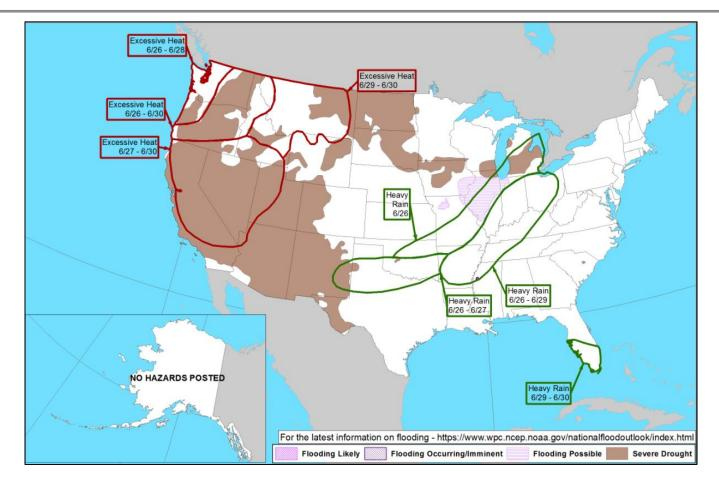


Precipitation & Excessive Rainfall





Hazards Outlook – Jun 26-30





Wildfire Summary

| Fire Name | | Acres Burned | Percent Contained | Evacuations | Structure | Fatalities / | | | |
|---------------------------------------|---------------------------|-----------------|----------------------|---------------|------------|--------------|-----------|----------|--|
| (County, ST) | FMAG # | | | | Threatened | Damaged | Destroyed | Injuries | |
| Telegraph (Pinal & Gila, AZ) | 5389-FM-AZ 180 | 100 705 | ,725 89% | M: 4,230 | H: 4,900 | H: 5 | H: 13 | 0/21 | |
| | | 180,725 | | V: 0 | 0: 0 | 0: 6 | 0: 28 | | |
| Pack Creek (San Juan, UT) | | 8.050 | 73% (+7) | M: 232 | H: 20 | H: 5 | H: 4 | 0/3 | |
| | 5391-FM-UT | 8,952 | | V: 0 | 0: 7 | 0: 0 | 0: 6 | | |
| Robertson Draw (Carbon County, MT) | 5392-FM-MT 29,601 (+5) | | M: 160 | H: 140 (+140) | Н: О | H: 8 | | | |
| | | (+5) | 53% | V: 0 | 0: 0 | 0: 0 | 0: 18 | 0/3 | |

(Evacuations: M = Mandatory / V = Voluntary; Structures: H = Homes and Mixed Commercial/Residential / O = Non-residential Commercial/Other Minor Structures)

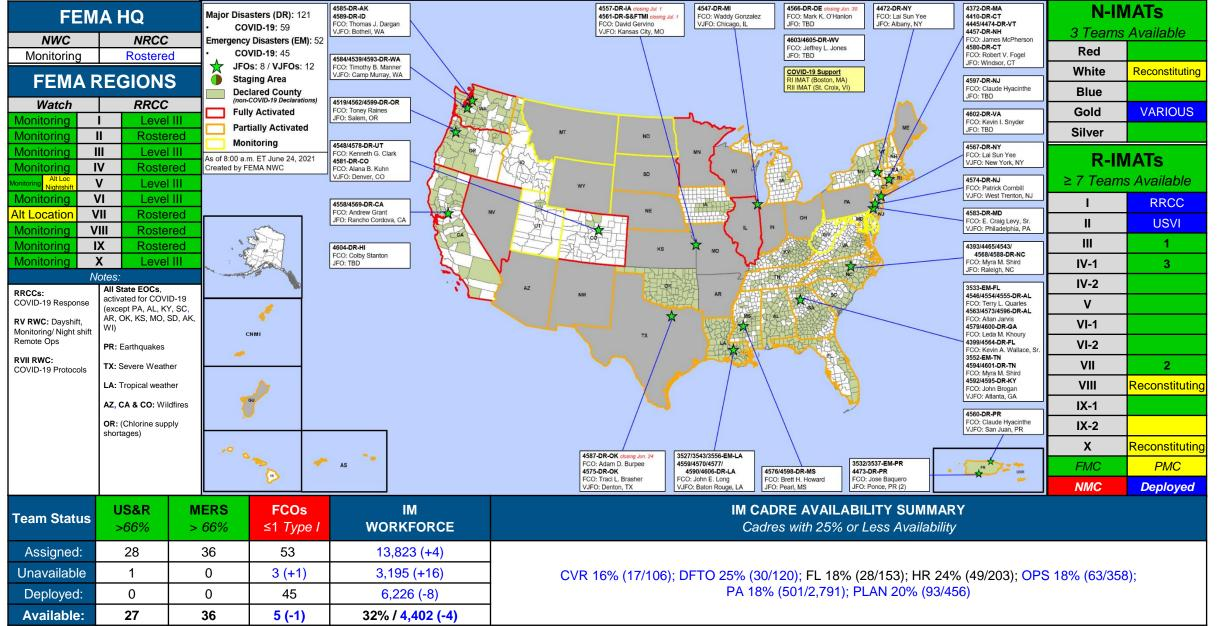


Joint Preliminary Damage Assessments

| Region | State / Location | Event | IA | Number of Counties | | Stort End |
|--------|---------------------|----------------------------|----|--------------------|----------|-------------|
| | | | PA | Requested | Complete | Start – End |
| VI N | NINA | Severe Storms and Flooding | IA | 0 | 0 | N/A |
| | NM | May 30-31 | PA | 2 | 0 | 6/21 - TBD |
| VIII | MT | Severe Storms | IA | 0 | 0 | N/A |
| | 1711 | June 8-10 | PA | 5 | 0 | 6/21 - TBD |



FEMA Common Operating Picture





Helping people before, during, and after disasters.



Scan to subscribe to this briefing.