The Disaster Center is dedicated to the idea that disaster mitigation is cost effective and individuals pursuing their own interest are the greatest potential force for disaster reduction.

Please consider making a small donation to the Disaster Center



When disaster mitigation is cost effective, we are on the road to bringing disasters to an end.



FEMA

Daily Operations Briefing Thursday, January 17, 2019 8:30 a.m. EST

Significant Activity – Jan 16-17



Significant Events: Southern California Storms – FINAL

Significant Weather:

- Heavy rain and flash flooding possible California
- Heavy snow possible Sierra Nevada to Northern Intermountain to Northern/Central Rockies
- Freezing rain possible portions of Northern Intermountain, Northern/Central Rockies, Northern/Central Plains, Central Appalachians to Mid-Atlantic

Tropical Activity: Western Pacific - No activity affecting U.S. interests

Declaration Activity: None

Southern California Storms - FINAL



Situation:

- Moderate to heavy showers across much of Los Angeles County and southeastern Ventura County
- Flash Flood Watches and Flood Advisories in effect; Blizzard Warnings throughout the Sierras until Friday
- Precipitation will begin to wind down by tonight and into Friday morning as the frontal system progresses farther inland

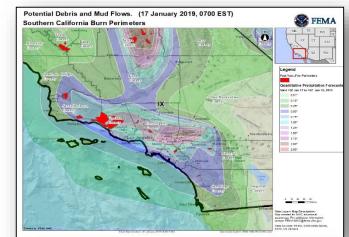
Impacts:

- Safety and Security:
 - Mandatory and voluntary evacuations remain in effect for portions of Ventura, Los Angeles and Riverside counties
 - 2 shelters open with 1 occupant in Los Angeles County; 1 shelter open with 6 occupants in Riverside County (ARC Midnight Shelter Count as of 6:21 am EST)
- Energy:
 - Minimal power outages (peak 36k) in Los Angeles, Ventura, and Riverside counties (as of 6:45 a.m. EST. Customer outage data is provided by the Department of Energy's EAGLE-I system. Comprehensive National coverage of all electrical service providers is not available.
- Transportation:

 $\circ~$ Road conditions improved with many being cleared and reopened (DOT)

Response:

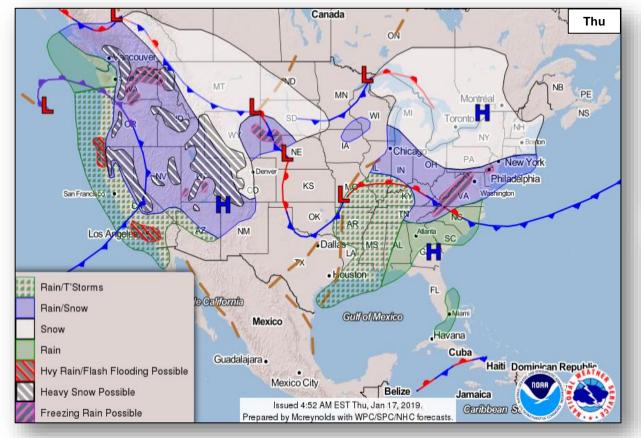
- CA EOC and Regional EOCs at Partial Activation
- FEMA Region IX RWC and NWC are at Steady State but continue to monitor

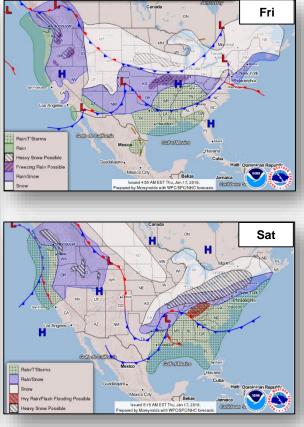




National Weather Forecast

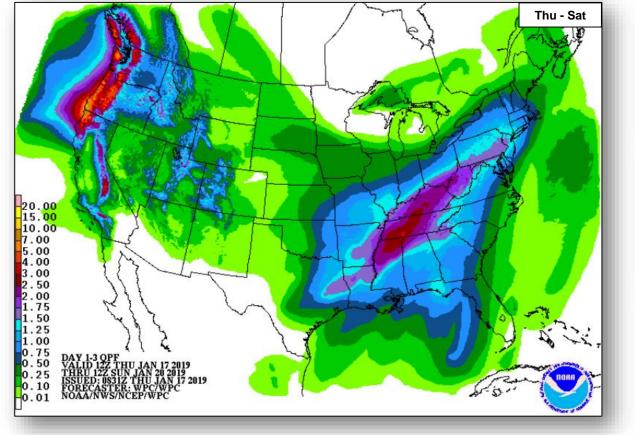


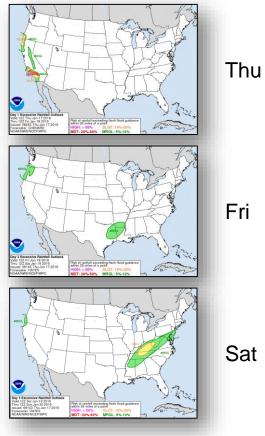




Precipitation / Excessive Rainfall Forecast

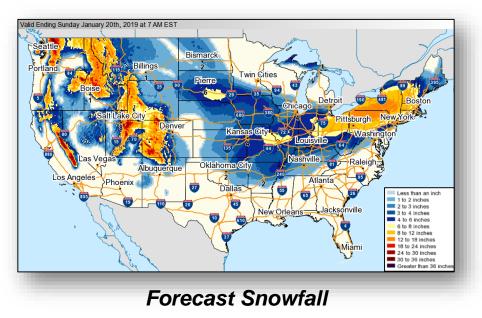






Winter Precipitation Outlook



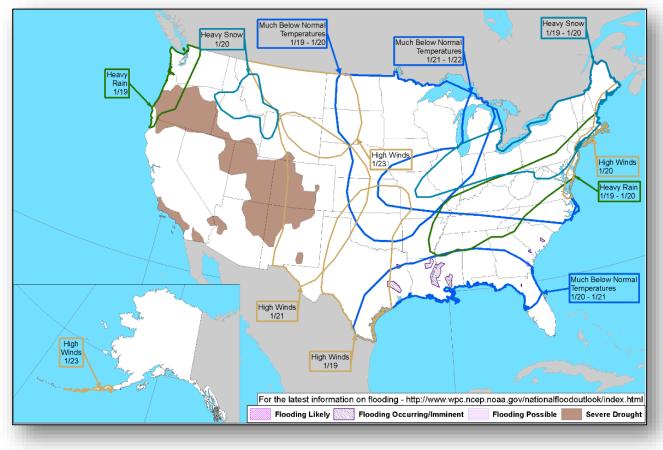




Forecast Ice Accumulation

Hazards Outlook – Jan 19-23







Space Weather



	Space Weather Activity	Geomagnetic Storms	Solar Radiation	Radio Blackouts			
Past 24 Hours	None	None	None	None			
Next 24 Hours	None	None	None	None			
For further information on NOAA Space Weather Scales refer to: <u>http://www.swpc.noaa.gov/noaa-scales-explanation</u>							





Joint Preliminary Damage Assessments



	Pagian	State / Location	Event	IA / PA	Number of Counties		Stort End
	Region				Requested	Completed	Start – End
	IV	MS	Severe Weather	IA	N/A	N/A	N/A
IV	IVIO	December 27, 2018	PA	11	0	TBD	
	\/I	ТХ	Flooding	IA	4	4	10/31 – 12/11
VI		September 10, 2018 and continuing	PA	51	39	10/29 – TBD	

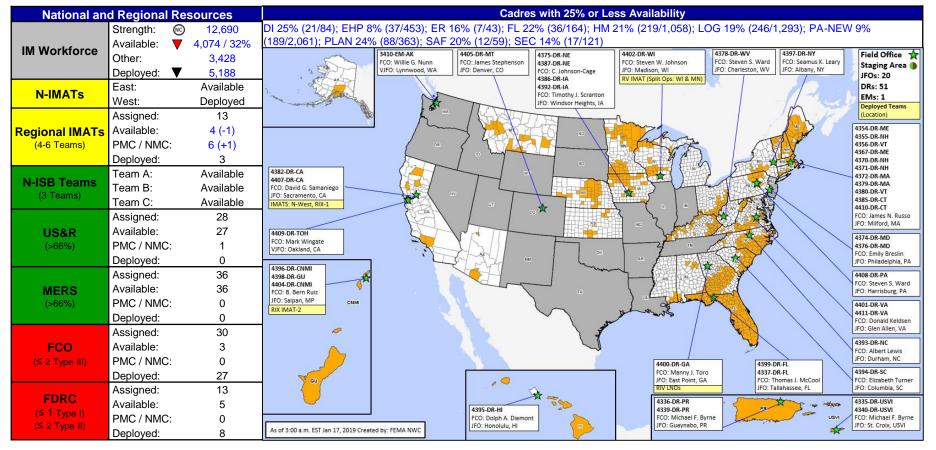
Disaster Requests & Declarations



Declaration Requests in Process						Requests DENIED (since last report)
5		РА	нм	Date Requested	0	0
LA – (Appeal) DR Flooding		х	х	October 26, 2018		
TX – DR Severe Storms and Flooding		Х	х	October 30, 2018		
KS – DR Severe Storms, Straight-line Winds, and Flooding		Х	х	November 14, 2018		
MN – DR Severe Storms and Flooding		Х	х	November 27, 2018		
NC – DR Tropical Storm Michael		х	х	December 11, 2018		

Readiness – Deployable Teams and Assets





FEMA Readiness – Activation Teams



Status		Activated Team	Activation Level	Activation Times	Reason / Comments
NWC (5 Teams)	Available				
NRCC (2 Teams)	Available	Gold			
HLT	Available				
RWC / MOCs (10 Regions)	Steady State				
RRCCs (10 Regions)	Available				

Backup Regions: VIII, IV, and II



FEMA's mission is helping people before, during, and after disasters.

Click <u>here</u> to subscribe to this briefing.