The Disaster Center is dedicated to the idea that disaster mitigation is cost effective and individuals pursuing their own interest are the greatest potential force for disaster reduction.

Please consider making a small donation to the Disaster Center



When disaster mitigation is cost effective, we are on the road to bringing disasters to an end.



FEMA

Daily Operations Briefing

Friday, October 25, 2019 8:30 a.m. EDT

National Current Operations & Monitoring



Significant Incidents or Threats:

- Kincade Fire CA; Tick Fire CA
- Elevated/Critical/Extreme fire weather CA
- Heavy rain and flash flooding possible Lower Mississippi Valley

Tropical Activity:

- Atlantic: Disturbance 1 (70%); Disturbance 2 (20%)
- Eastern Pacific: No new tropical cyclones are expected during the next five days
- Central Pacific: No new tropical cyclones are expected during the next five days
- Western Pacific: No activity affecting U.S. interests

Declaration Activity:

- Request for Major Disaster Declaration Nebraska
- Amendment No. 1 to FEMA-4466-DR-TX
- Amendment No. 1 to FEMA-4461-DR-IL

Kincade Fire – CA



Fire Name	EMAC #	Acres		Evacuations	Struct	Fatalities /			
(County, ST)	(County, ST) FMAG #		Burned Contained		Threatened	Damaged	Destroyed	Injuries	
Kincade (Sonoma County, CA)	FEMA-5295- FM-CA	16,000	5%	M: 2,600 V: 200	627 / 108	0/0	21 / 28	0/0	

Evacuations: M = Mandatory / V = Voluntary

Situation:

 The Kincade Fire is a fast burning wildfire, spurred by high winds and dry conditions in Sonoma County, CA

Lifeline Impacts: (Region IX SPOTREP, as of 2:27 pm EDT)

Safety and Security:

· Six school districts in Sonoma County have closed some or all their schools

Food, Water, Sheltering:

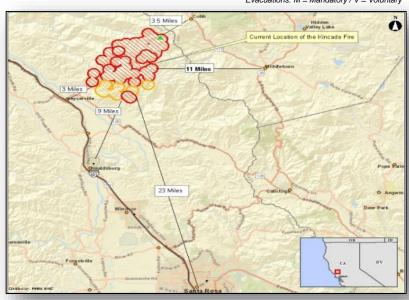
• Two shelters open with 138 occupants (ARC Midnight shelter count as of 6:08 am EDT)

Energy:

 Geyser Geothermal Power Plant; two of the power units have received some damage, additional details are unknown

Response

- FMAG was approved on October 24, 2019
- · CA EOC at Partial Activation
- · Region IX RWC at Steady State, continues to monitor
- 2 LNOs deployed to CA EOC



Tick Fire – CA



Fire Name FMAG #		Acres Percent		Evacuations	Struct	Fatalities /		
(County, ST)	FWAG #	Burned	Contained	Evacuations	Threatened	Damaged	Destroyed	Injuries
Tick (Los Angeles County, CA)	FEMA-5296- FM-CA	3,950	5%	M: 40,000 V: 0	10,195 / 230	0/0	0/0	0/0

Evacuations: M = Mandatory / V = Voluntary

Situation:

· The Tick Fire is a fast burning wildfire, spurred by high winds and dry conditions in Santa Clarita, CA

Lifeline Impacts: (Region IX SPOTREP, as of 8:52 pm EDT)

Food, Water, Shelter:

One shelter open with 232 occupants (ARC Midnight shelter count as of 6:08 am EDT)

Energy:

Edison power lines threatened

Response

- FMAG was approved on October 24, 2019
- CA EOC at Partial Activation
- Region IX RWC at Steady State, continues to monitor
- 2 LNOs deployed to CA EOC



Tropical Outlook Atlantic

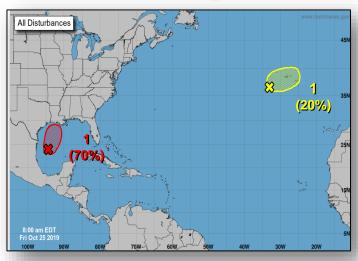


Disturbance 1 (as of 8:00 a.m. EDT)

- Located over the western Gulf of Mexico
- Could become a short-lived tropical depression before it merges with a cold front later today
- Formation chance through 48 hours: High (70%)
- Formation chance through 5 days: High (70%)

Disturbance 2 (as of 8:00 a.m. EDT)

- Located few hundred miles SW of the western Azores
- Moving ENE
- Formation chance through 48 hours: Low (20%)
- Formation chance through 5 days: Low (20%)



Tropical Outlook





No Disturbances

Eastern Pacific

No new tropical cyclones are expected during the next five days.

SN

25N

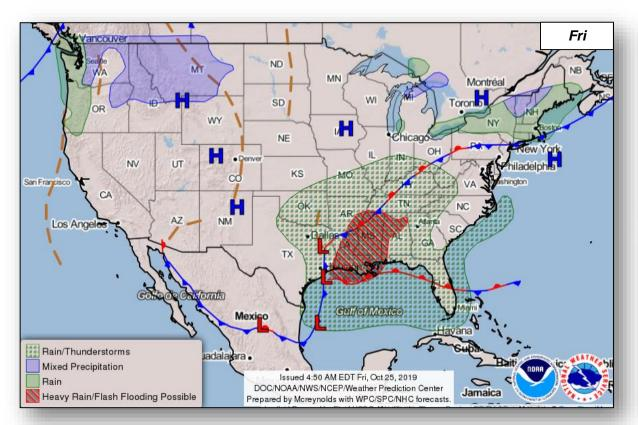
No new tropical cyclones are expected during the next five days.

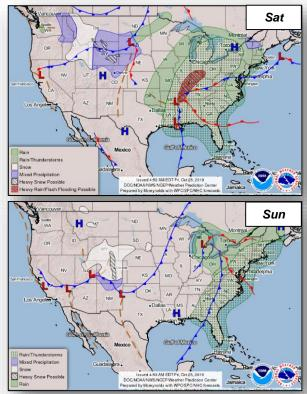
Eastern Pacific

Central Pacific

National Weather Forecast

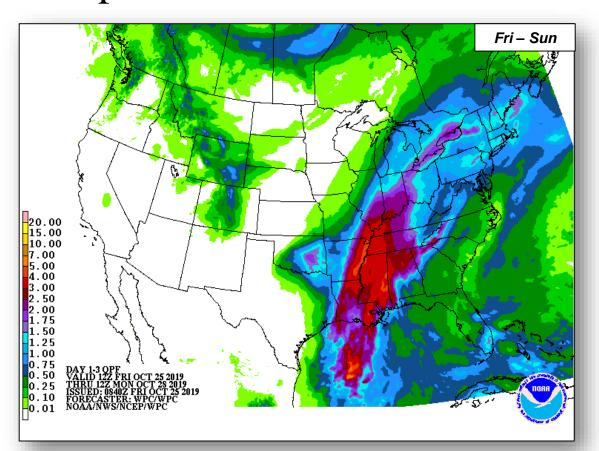






Precipitation & Excessive Rainfall







Fri



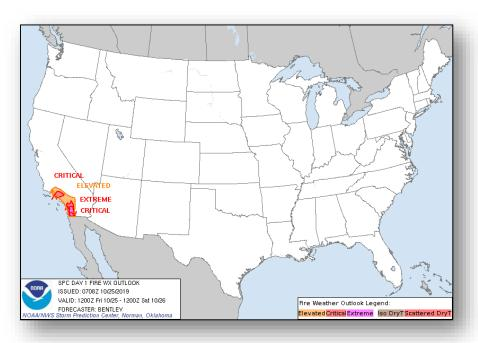
Sat

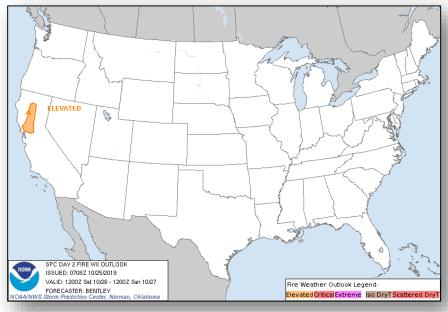


Sun

Fire Weather Outlook



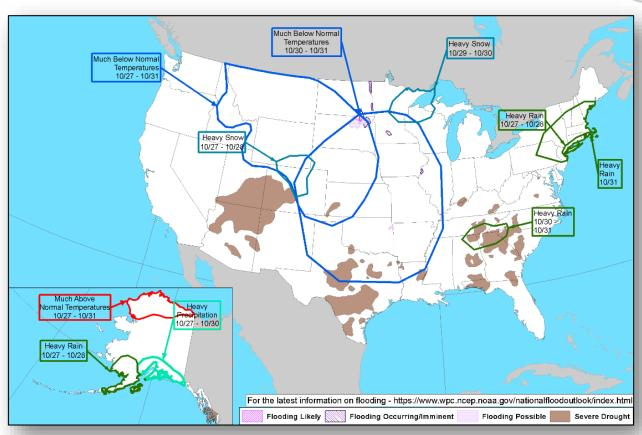




Today Tomorrow

Hazards Outlook – Oct 27-31







Space Weather



	Space Weather Activity	Geomagnetic Storms	Solar Radiation	Radio Blackouts	
Past 24 Hours	Moderate	G2	None	None	
Next 24 Hours	Moderate	G2	None	None	

For further information on NOAA Space Weather Scales refer to: http://www.swpc.noaa.gov/noaa-scales-explanation





Declaration Request

Declaration: Major Disaster - Nebraska

Requested: Oct 24, 2019

Incident: Severe Storms, Straight-line Winds,

Tornadoes, and Flooding

Incident Period: Jul 15 – Sep 17, 2019

Includes:

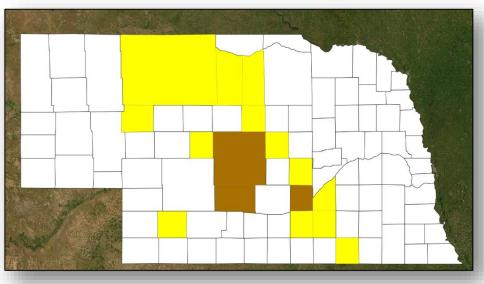
• Individual Assistance: 3 counties

Public Assistance: 16 counties

Hazard Mitigation: Statewide

FCO: TBD







IA & PA

Declaration Requests in Process – 1



State / Tribe / Territory – Incident Description	Туре	IA	РА	НМ	Requested
NE - Severe Storms, Straight-line Winds, Tornadoes, and Flooding	DR	Χ	Χ	Χ	Oct 24

Declaration Amendments



De	claration	Number	Issued	Action
446	66-DR-TX	1	Oct 24	Adds 1 county for Individual Assistance
44	l61-DR-IL	1	Oct 24	Adds 1 county for Public Assistance

FEMA Common Operating Picture

Available.

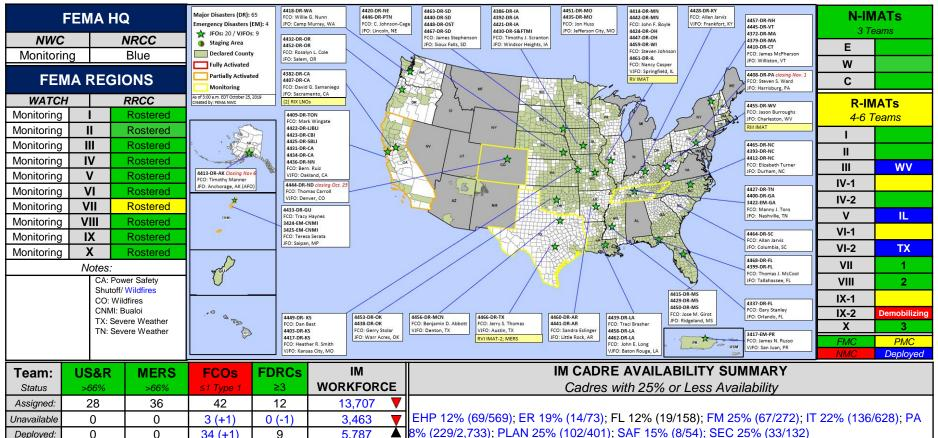
36

5 (-2)

3(+1)

4.457 / 33%







FEMA's mission is helping people before, during, and after disasters.