The Disaster Center is dedicated to the idea that disaster mitigation is cost effective and individuals pursuing their own interest are the greatest potential force for disaster reduction.

Please consider making a small donation to the Disaster Center



When disaster mitigation is cost effective, we are on the road to bringing disasters to an end.



FEMA Daily Operations Briefing Wednesday, October 9, 2019 8:30 a.m. EDT

National Current Operations & Monitoring



Significant Incidents or Threats:

- Super Typhoon Hagibis FINAL
- Critical Fire Weather and Red flag Warning CA, NV, AZ, UT, & CO

Tropical Activity:

- Atlantic: Disturbance 1: Medium (40%); Disturbance 2: Low (20%); Disturbance 3: Low (20%)
- Eastern Pacific: Disturbance 1: High (70%)
- Central Pacific: No new tropical cyclones expected during the next five days
- Western Pacific: No activity affecting U.S. interests

Declaration Activity:

Request: Major Disaster Declaration – Florida

Typhoon Hagibis – FINAL



Situation:

Super Typhoon Hagibis is located 625 miles NNW of Guam and is no longer a threat to U.S. interests

Lifeline Impacts:

Safety and Security:

• CNMI: Schools and government offices closed (FEMA Region IX)

Food, Water, Shelter:

- Saipan:
 - Water system restoration concurrent with electrical restoration (FEMA Region IX)
 - Boil Water notice issued for CNMI (CNMI Bureau of Environmental Quality)
 - 7 of 14 tanks meet chloritization levels the remainder are being chlorinated by crews (FEMA Region IX)
- Shelters: 1 (-2) open / 12 (-154) occupants (FEMA Region IX, as of 6:30 a.m. EDT)

Health and Medical:

 Commonwealth Healthcare Corporation: well stocked and prepared with generator fuel topped off with 2-weeks supply; water tanks also have 2-weeks supply (CHCC Website)

Transportation:

• *Road:* Saipan Department of Public Works continue to clear debris and access damage around the island

<u>Energy:</u>

- Saipan: Power outage restoration continues; 5 of 9 power feeders online
 - USACE mission assigned to support power restoration (FEMA Region IX)

<u>Response:</u>

- CNMI EOC at Full Activation; Governor declared a State of Emergency
 - FEMA-3424-EM-CNMI approved
- Region IX IMAT-2 deployed to Saipan; MCC de-activated
- Bothell MERS deployed to Guam and Saipan
- FEMA ISB teams deployed to Guam
- NWC and Region IX RWC at Steady State, monitoring

ChST: EDT + 14hrs (0830 EDT = 2230 ChST) Hawaii: EDT - 6hrs (0830 EDT = 0230 HST)

Tropical Outlook – Atlantic



Disturbance 1 (as of 8:00 a.m. EDT)

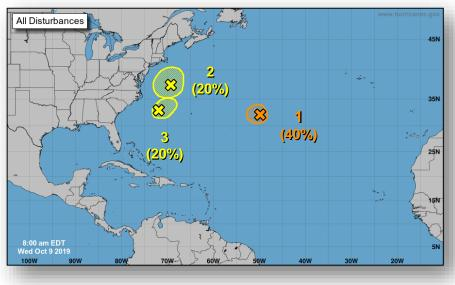
- 1,000 miles E of Bermuda
- Moving W
- Formation chance through 48 hours: Medium (40%)
- Formation chance through 5 days: Medium (40%)

Disturbance 2 (as of 8:00 a.m. EDT)

- Located off the Mid-Atlantic coast of the U.S.
- Formation chance through 48 hours: Low (10%)
- Formation chance through 5 days: Low (20%)

Disturbance 3 (as of 8:00 a.m. EDT)

- 250 miles SE of Cape Hatteras, NC
- Formation chance through 48 hours: Low (20%)
- Formation chance through 5 days: Low (20%)



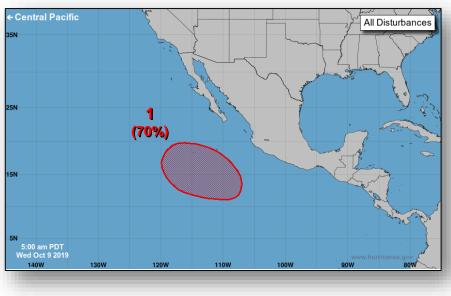
Current Disturbances & 5 Day Cyclone Formation: 💢 < 40% 💢 40-60% 💢 > 60%	Potential track area:	Watches:	Warnings:	Current wind extent:
Tropical / Sub-Tropical Cyclone: ODepression 5 Storm 5 Hurricane 8 Post-Tropical Cyclone / Remnants	🔼 Day 1-3 🗶 Day 4-5	Hurricane Trop Stm	Hurricane Trop Stm	Hurricane Trop Stm

Tropical Outlook – Eastern Pacific



Disturbance 1 (as of 8:00 a.m. EDT)

- Expected to form several hundred miles SW of the coast of Mexico by the end of the week
- Moving WNW at 5-10 mph
- Formation chance through 48 hours: Low (near 0%)
- Formation chance through 5 days: High (70%)



Current Disturbances & 5 Day Cyclone Formation: 💢 < 40% 💢 40-60% 💢 > 60%	Potential track area:	Watches:	Warnings:	Current wind extent:
Tropical / Sub-Tropical Cyclone: ODepression OStorm Hurricane Post-Tropical Cyclone / Remnants	Day 1-3 💽 Day 4-5	Hurricane Trop Stm	Hurricane 🔽 Trop Stm	Hurricane Trop Stm

Tropical Outlook – Central Pacific

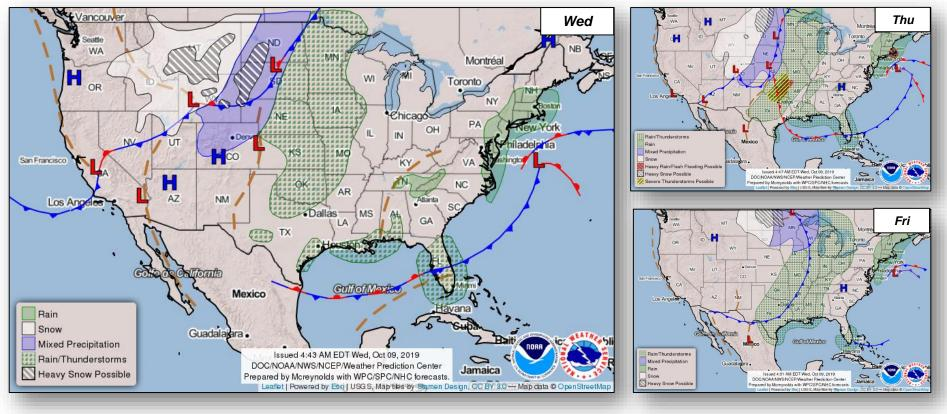




		Watches:	Warnings:	Current wind extent:
Tropical / Sub-Tropical Cyclone: ODepression OStorm OHurricane OPost-Tropical Cyclone / Remnants	🛆 Day 1-3 🗶 Day 4-5	Hurricane Trop Str	Hurricane 🔤 Trop Stm	Hurricane 📃 Trop Stm

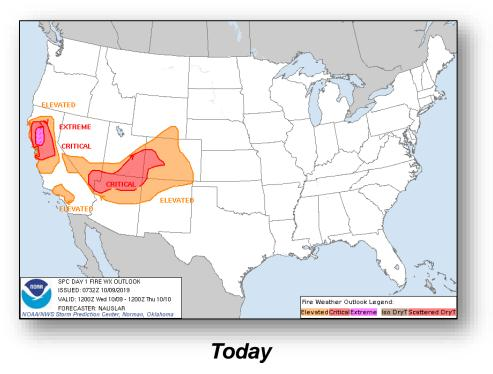
National Weather Forecast

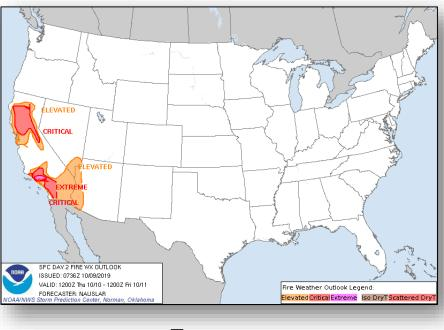




Fire Weather Outlook



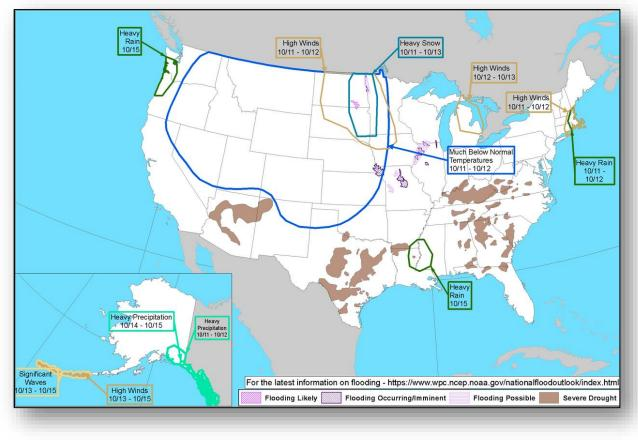




Tomorrow

Hazards Outlook – Oct 11-15

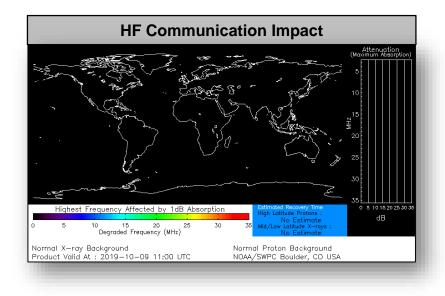





Space Weather



	Space Weather Activity	Geomagnetic Storms	Solar Radiation	Radio Blackouts	
Past 24 Hours	None	None	None	None	
Next 24 Hours	None	None	None	None	
For further information on NOAA Space Weather Scales refer to: <u>http://www.swpc.noaa.gov/noaa-scales-explanation</u>					





Joint Preliminary Damage Assessments



Pagian	State /	Event		Number of	Start – End		
Region	Location	Event	IA/PA	Requested	Completed	Start - Enu	
VII	NE	Flooding and continuing storms	IA	3	0	10/9 – TBD	
VII		Sep 1-2	PA	0	0	N/A	

Declaration Request

Declaration: Major Disaster – Florida **Requested:** Oct 8, 2019

Incident: Hurricane Dorian Incident Period: Aug 28 – Sep 9, 2019

Includes:

- Public Assistance: 24 counties
- Hazard Mitigation: Statewide





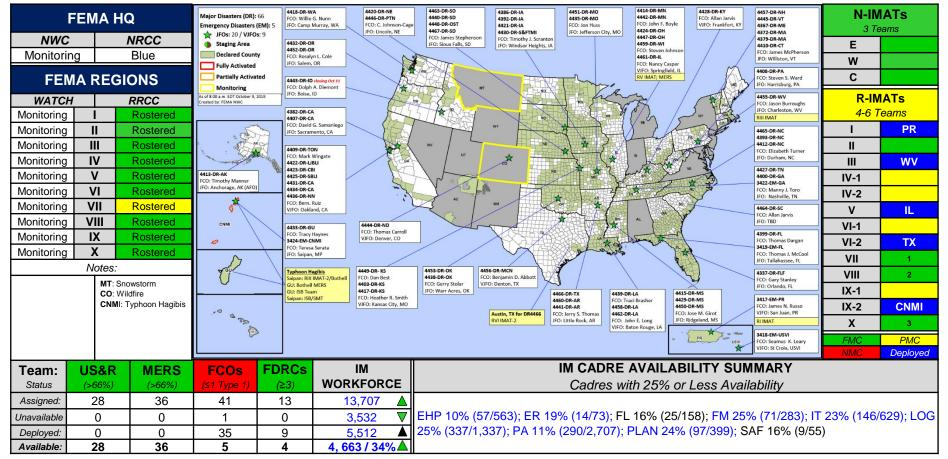
Declaration Requests in Process – 1



State / Tribe / Territory – Incident Description	Туре	IA	PA	НМ	Requested
FL – Hurricane Dorian	DR		Х	Х	Oct 8

FEMA Common Operating Picture







FEMA's mission is helping people before, during, and after disasters.

Click here to subscribe to this briefing.