#### **FEMA National Watch Center**

# Daily Operations Briefing

Wednesday, November 3, 2021 8:30 a.m. ET



# **National Current Ops / Monitoring**

New Significant Incidents / Ongoing Ops  None	<ul> <li>Hazard Monitoring</li> <li>Tropical Activity: <ul> <li>Atlantic:</li> <li>Tropical Storm Wanda</li> <li>Eastern Pacific</li> <li>Disturbance 1: High (70%)</li> <li>Disturbance 2: Low (30%)</li> </ul> </li> </ul>
Disaster Declaration Activity  None	Event Monitoring  None



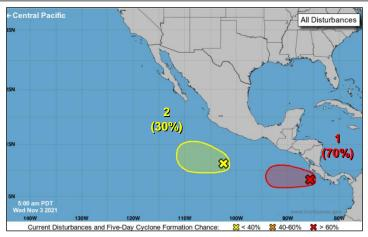
## **Tropical Outlook - Five Day**

#### **Central Pacific**



 No new tropical cyclones are expected during the next five days

#### **Eastern Pacific**



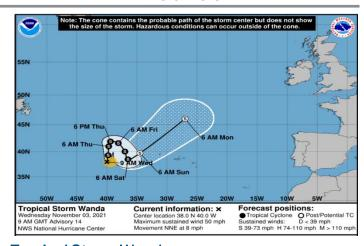
#### Disturbance 1 (as of 8:00 a.m. ET)

- More than 100 miles SW of Costa Rica
- A tropical depression could form during the next couple of days
- Formation chance through 48 hours: Medium (50%); 5 days: High (70%)

#### Disturbance 2 (as of 8:00 a.m. ET)

- Several hundred miles SSW of Acapulco, Mexico
- Moving W to WNW at 5-10 mph
- Formation chance through 48 hours: Low (near 0%); 5 days: Low (30%)

#### **Atlantic**

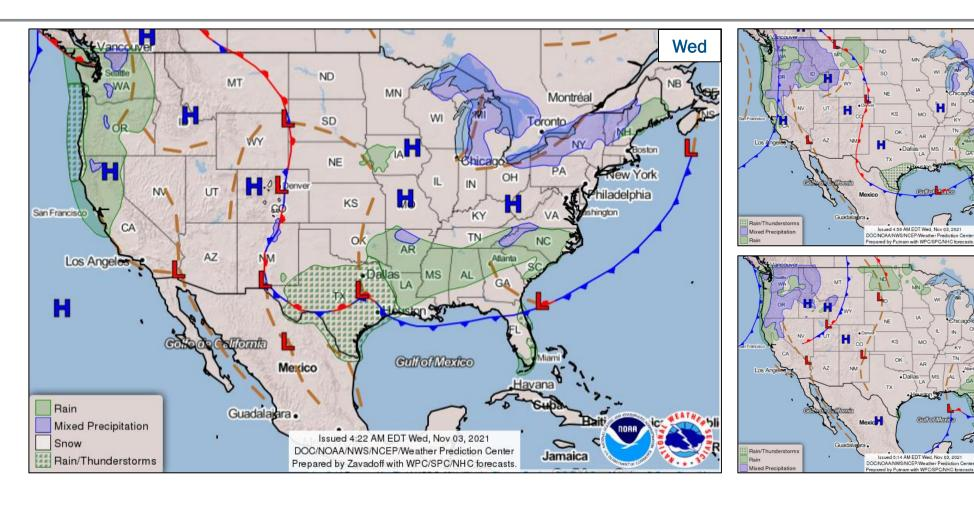


#### Tropical Storm Wanda (Advisory #14 as of 5:00 a.m. ET)

- 705 miles W of the Azores
- Moving NNE at 8 mph
- Maximum sustained winds 50 mph
- Tropical storm force winds extend 90 miles



### **National Weather Forecast**

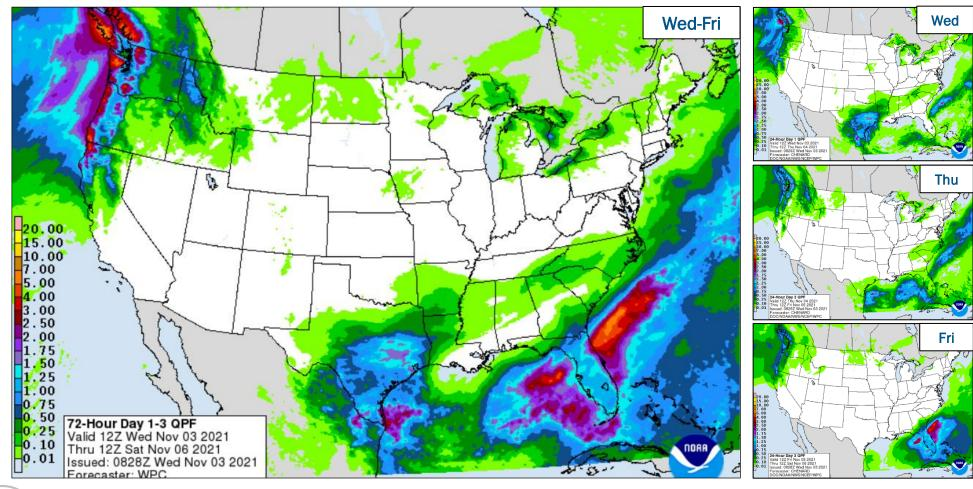




Thu

Fri

# **Precipitation Forecast**

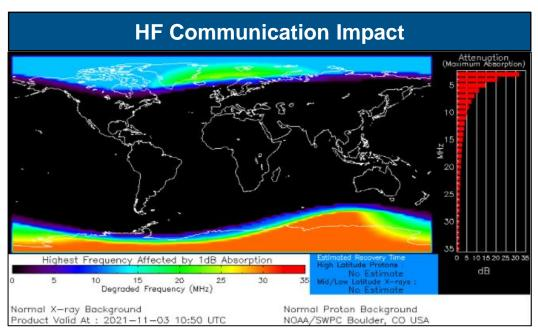


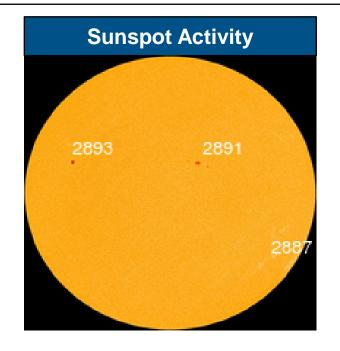


# **Space Weather Outlook**

	Space Weather Activity	Geomagnetic Storms	Solar Radiation	Radio Blackouts	
Past 24 Hours	None	None	None	None	
Next 24 Hours	Minor	G1	None	None	

For further information on NOAA Space Weather Scales refer to: <a href="http://www.swpc.noaa.gov/noaa-scales-explanation">http://www.swpc.noaa.gov/noaa-scales-explanation</a>
For further information on Sunspot Activity refer to: <a href="https://www.swpc.noaa.gov/phenomena/sunspotssolar-cycle">https://www.swpc.noaa.gov/phenomena/sunspotssolar-cycle</a>







# **Joint Preliminary Damage Assessments**

Region	State / Location	Incident	IA	Number of C	Start – End	
			PA	Requested	Complete	Start - Enu
	DI	Ida	IA	0	0	N/A
'	I RI Sep 1-2	PA	1	0	10/12 - TBD	
V	Wildfires	Wildfires	IA	TBD	0	TBD
X *CTCR Jul 12 – Oct 6	PA	TBD	0	TBD		

<sup>\*</sup>Confederated Tribes of the Colville Reservation

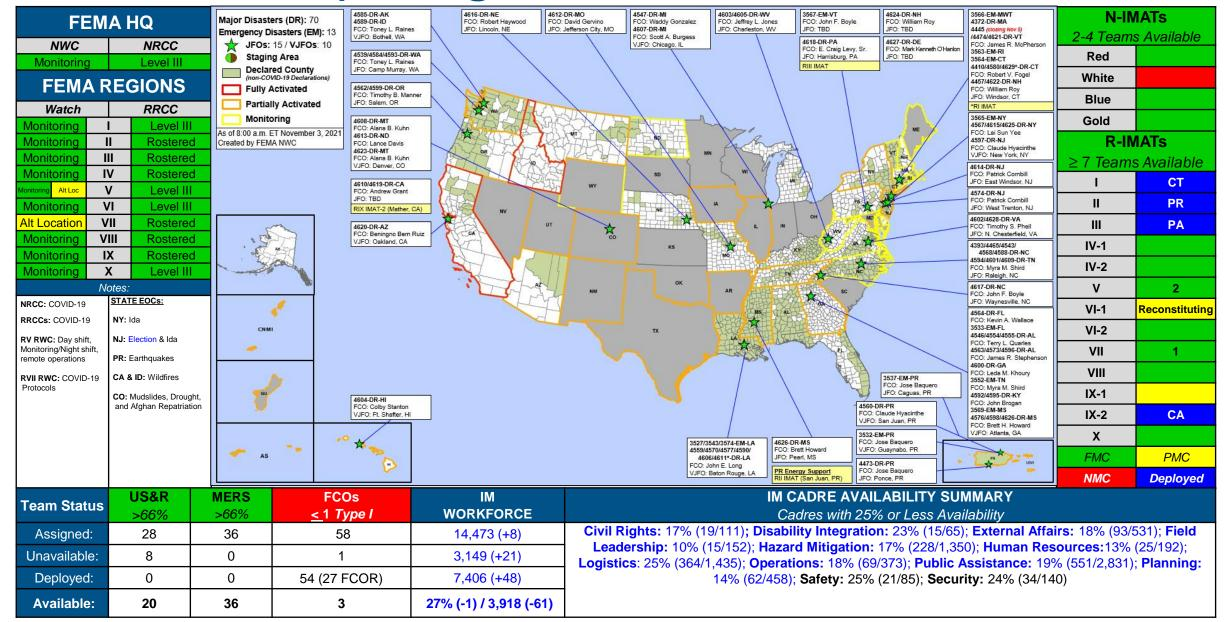


# **Declaration Requests in Process - 1**

State / Tribe / Territory - Incident Description	Туре	IA	PA	НМ	Requested
NM – Severe Storms and Flooding	DR	Χ	Χ	Х	Oct 6



# **FEMA Common Operating Picture**





Helping people before, during, and after disasters.



Scan to subscribe to this briefing.