FEMA National Watch Center

Daily Operations Briefing

Sunday, November 7, 2021 8:30 a.m. ET



National Current Ops / Monitoring

New Significant Incidents / Ongoing Ops	Hazard Monitoring
None	Tropical Activity:
	o Atlantic:
	 Tropical Storm Wanda
	 Eastern Pacific:
	 Tropical Depression Eighteen-E
	Disturbance 1: High (80%)
Disaster Declaration Activity	Event Monitoring
Disaster Declaration Activity None	Event Monitoring None
-	
-	
-	
-	
-	



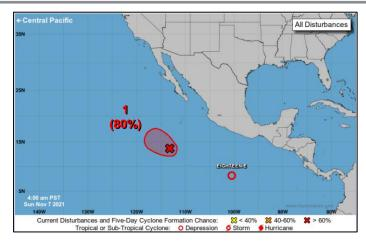
Tropical Outlook - Five Day

Central Pacific

No new tropical cyclones are expected during the next five days. 2:00 am HST un Nov 7 2021 175E 175W 165W 155W 145W 125W 125W

 No new tropical cyclones are expected during the next 5 days

Eastern Pacific



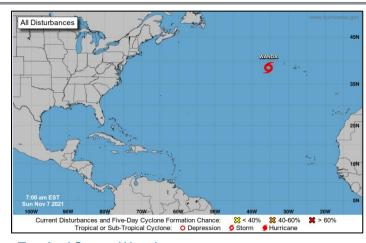
<u>Tropical Depression Eighteen-E</u> (Advisory #12 as of 4:00 a.m. ET)

- 600 miles S of Acapulco, Mexico
- Moving W at 14 mph
- Maximum sustained winds 35 mph

Disturbance 1 (as of 7:00 a.m. ET)

- Several hundred miles SSW of the southern tip of Baja California peninsula
- Moving W to NW at 5-10 mph
- Could become a short-lived tropical depression later today
- Formation chance: 48 hours: High (80%);5 days: High (80%)

Atlantic

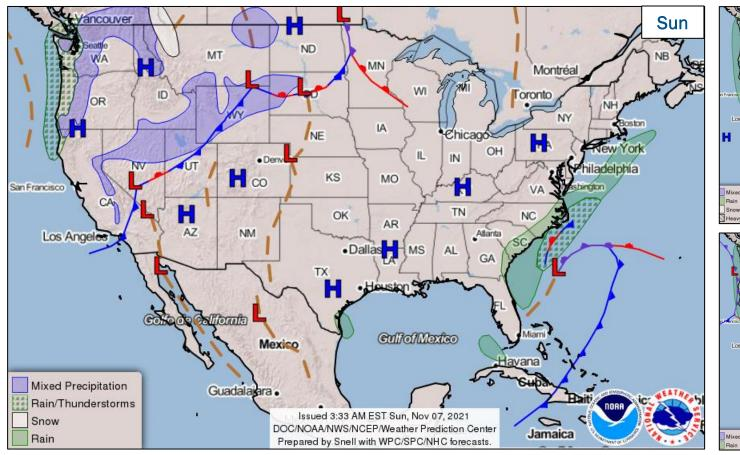


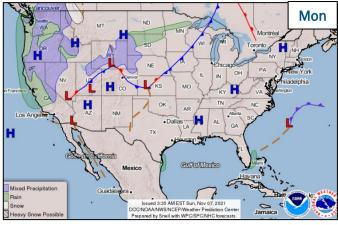
Tropical Storm Wanda (Advisory #30 as of 4:00 a.m. ET)

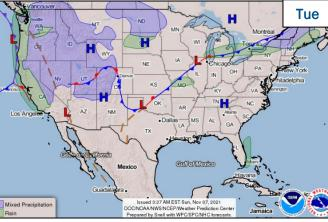
- 460 miles W of the Azores
- Moving NE at 17 mph
- Maximum sustained winds 40 mph
- Tropical-storm-force winds extend 60 miles



National Weather Forecast

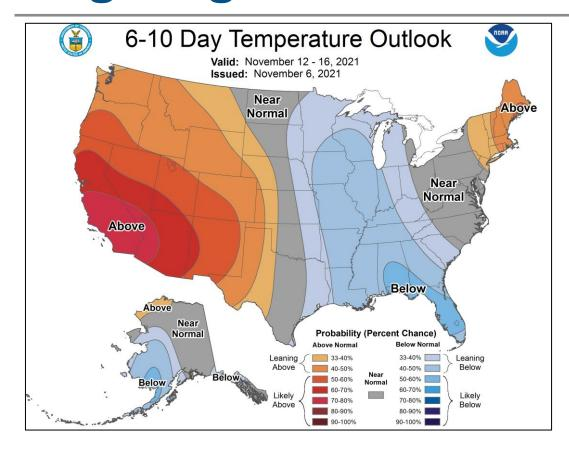


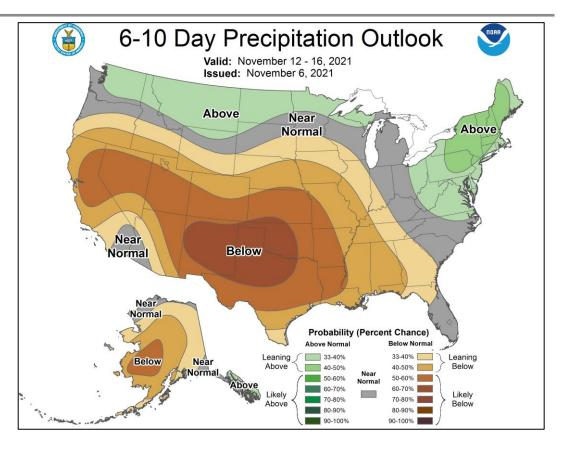






Long Range Outlooks - Nov 12-16





6-10 Day Temperature Probability


6-10 Day Precipitation Probability




Space Weather Outlook

	Space Weather Activity	Geomagnetic Storms	Solar Radiation	Radio Blackouts
Past 24 Hours	None	None	None	None
Next 24 Hours	None	None	None	None

For further information on NOAA Space Weather Scales refer to: http://www.swpc.noaa.gov/noaa-scales-explanation
For further information on Sunspot Activity refer to: https://www.swpc.noaa.gov/phenomena/sunspotssolar-cycle







Joint Preliminary Damage Assessments

Region	State /	Incident	IA	Number of Counties		Start – End
	Location		PA	Requested	Complete	Start - Enu
	RI Sep 1-2	Ida	IA	0	0	N/A
		Sep 1-2	PA	1	0	10/12 - TBD
NAC	NAF	Coastal Storm	IA	0	0	N/A
	ME Oct 30-31	Oct 30-31	PA	4	0	11/8- TBD
IV AL	Severe Storms and Flooding	IA	2	0	TBD	
	AL	Oct 6-7	PA	6	0	TBD
V	*CTCR Wildfires Jul 12 – Oct 6	IA	TBD	0	TBD	
X		PA	1	0	11/8-TBD	

^{*}Confederated Tribes of the Colville Reservation

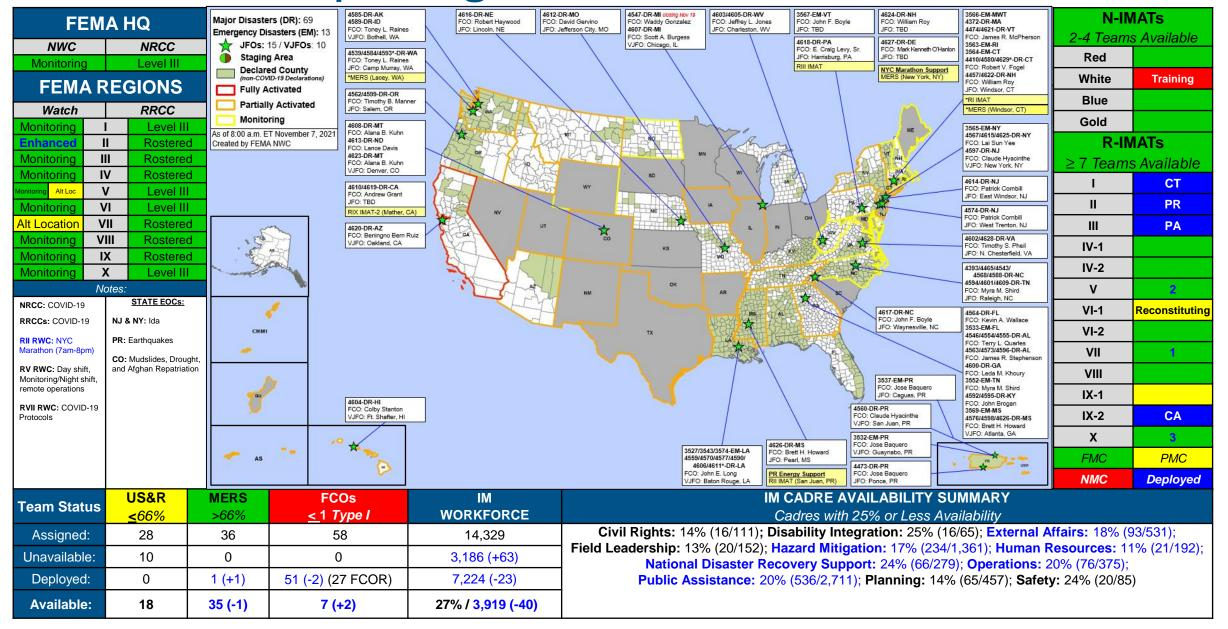


Declaration Requests in Process - 1

State / Tribe / Territory - Incident Description	Туре	IA	PA	НМ	Requested
NM – Severe Storms and Flooding	DR	Χ	Х	X	Oct 6



FEMA Common Operating Picture





Helping people before, during, and after disasters.



Scan to subscribe to this briefing.