The Disaster Center is dedicated to the idea that disaster mitigation is cost effective and individuals pursuing their own interest are the greatest potential force for disaster reduction.

Please consider making a small donation to the Disaster Center



When disaster mitigation is cost effective, we are on the road to bringing disasters to an end.



## **FEMA**

### **Daily Operations Briefing**

Monday, February 25, 2019 8:30 a.m. EST

### Significant Activity – Feb 22-25



Significant Events: Severe Weather – Tennessee Valley

**Tropical Activity:** No activity affecting U.S. interests

#### Significant Weather:

- High winds Great Lakes to Northeast
- Heavy snow possible Pacific Northwest to central CA and Northern Rockies/Plains
- Heavy rain and flash flooding possible northern CA
- Flooding/flash flooding possible Middle and Lower Mississippi valleys and Tennessee Valley

**Declaration Activity:** None

### Severe Weather – Tennessee Valley *FINAL*



#### **Current Situation:**

The severe weather that produced heavy rain, hail and tornadic activity Sunday has passed out of the area. Over the past 14 days the majority of northern MS, AL, and GA along with the majority of TN and southern KY experienced 6-12 inches of rainfall. Flooding threat remains into early this week as run-off continues to flow into the main stem rivers.

#### Lifelines:

#### Safety & Security

MS: approx. 300 homes with varying levels of damage across multiple counties; 30 businesses damaged

#### Food, Water, Sheltering

- Shelters open/number of occupants: MS 2/17; TN 8/13; AL 5/8; KY 2/0 (ESF 6)
- TN: Van Leer Water System outage in Dickson County; boil water notice in effect for 200 customers

#### Health & Medical

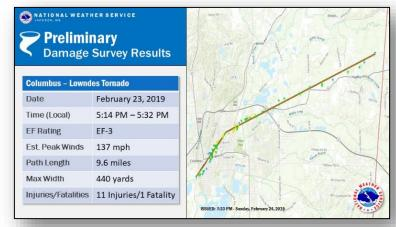
- MS: 2 confirmed storm-related fatalities (Pontotoc and Lowndes counties); 20 injuries
- TN: 1 confirmed fatality (Knox County)

#### Energy:

Minimal power outages across the region; restoration ongoing

#### **Transportation**

- MS: 190 roads affected (16 inaccessible, 2 destroyed); 5 bridges damaged, 1 bridge destroyed
- TN/NC: Interstate 40 near TN/NC border closed with detour in place; road expected to be closed for one month; Interstate 24 eastbound in Davidson County, north of Nashville, closed due to mudslide
- Other states: local road closures due to debris, mudslides and flooding

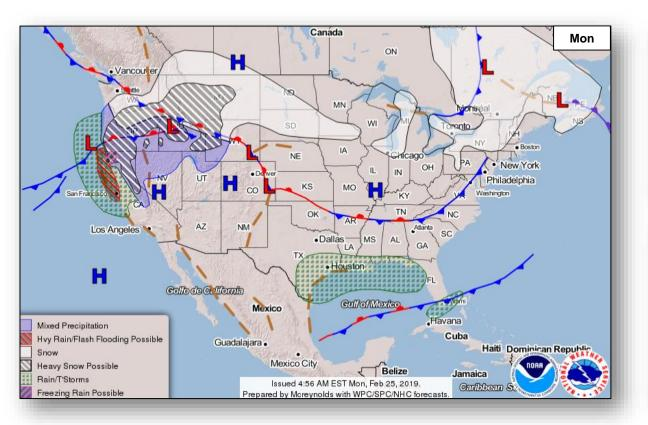


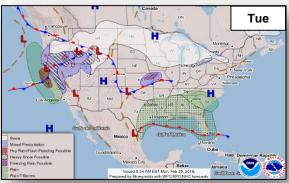
#### State/Federal Response

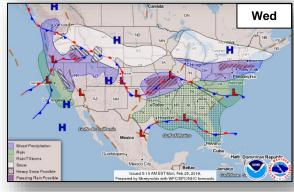
- Joint PDAs started in MS; will begin this week for TN as flood waters recede
- MS & TN EOCs at Partial Activation
- · KY EOC at Monitoring
- AL EOC at Normal Operations
- TN & AL Governors declared a state of emergency
- FEMA Region IV RWC at Steady State, continues to monitor; LNO deployed to TN EOC
- NWC at Steady State, continues to monitor

### National Weather Forecast



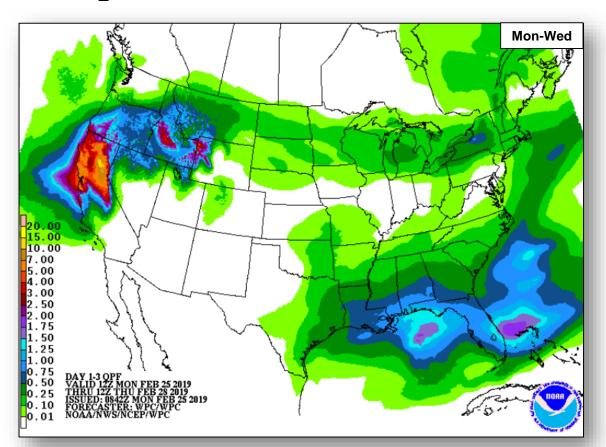






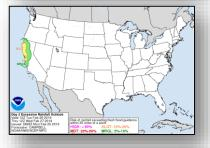
### **Precipitation Forecast**



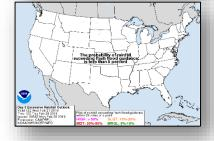




Mon



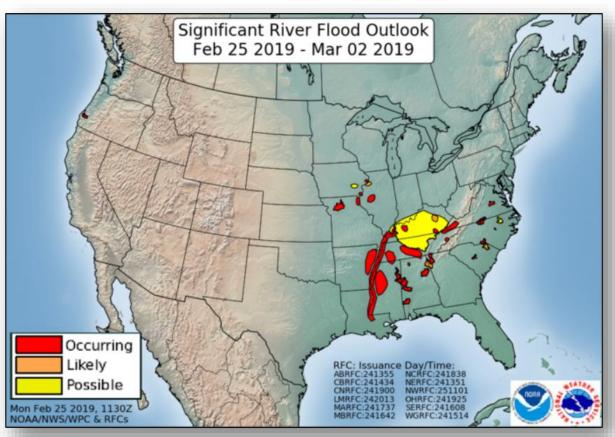
Tue



Wed

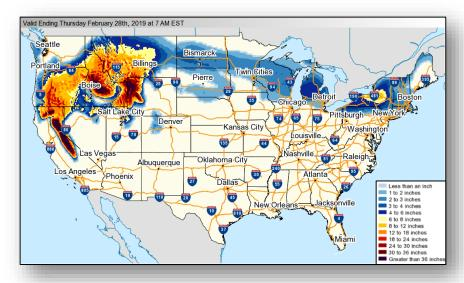
### Significant River Flood Outlook





### Winter Precipitation Outlook





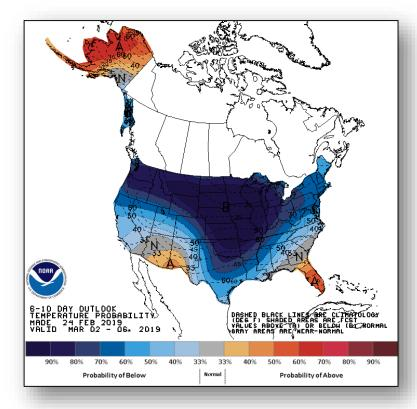
Forecast Snowfall



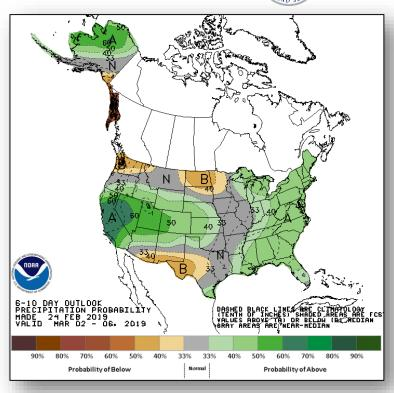
Forecast Ice Accumulation

### Long Range Outlooks – Mar 2-6





6 - 10 Day Temperature Probability



6 - 10 Day Precipitation Probability

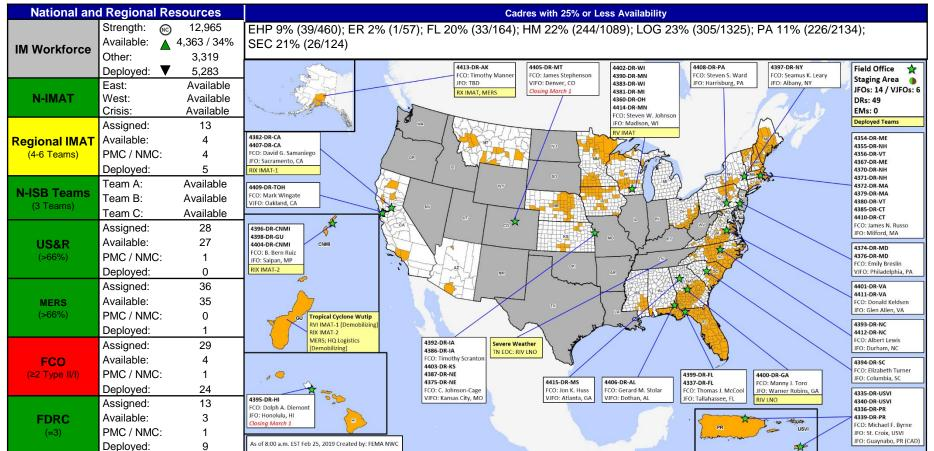
### Disaster Requests & Declarations



Declaration Requests in Pro	Requests APPROVED (since last report)	Requests DENIED (since last report)				
2	IA	PA	нм	Date Requested	0	0
TX – DR Severe Storms and Flooding	х	Х	Х	October 30, 2018		
KS – DR Severe Storms, Straight-line Winds, and Flooding		Х	Х	November 14, 2018		

### Readiness – Deployable Teams and Assets





### FEMA Readiness – Activation Teams



Sta	tus	Activated Team	Activation Level	Activation Times	Reason / Comments
<b>NWC</b> (5 Teams)	Steady State				
NRCC (2 Teams)	Available				Primary - Blue Team
HLT	Available				
RWC / MOCs (10 Regions)	Steady State				
RRCCs (10 Regions)	Available				

Backup Regions: VIII, VI and I



# FEMA's mission is helping people before, during, and after disasters.