The Disaster Center is dedicated to the idea that disaster mitigation is cost effective and individuals pursuing their own interest are the greatest potential force for disaster reduction.

Please consider making a small donation to the Disaster Center



When disaster mitigation is cost effective, we are on the road to bringing disasters to an end.



FEMA

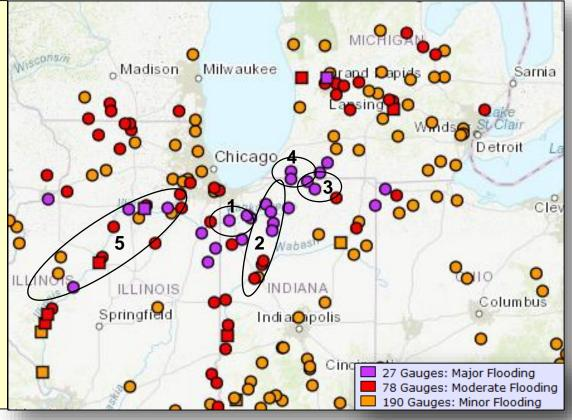
Daily Operations Briefing Thursday, February 22, 2018 8:30 a.m. EST

NWS River Flood Forecasts



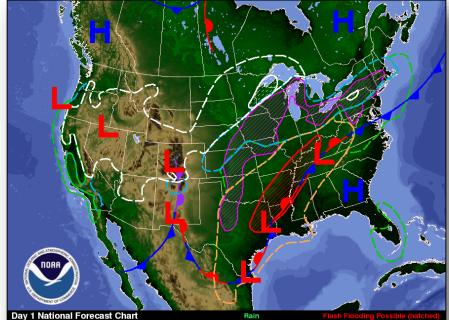
Record or Near Record Flooding

- 1. Kankakee River at Shelby, IN
 - Exceeded record flood stage at 13.2 feet
 - IN Route 55 flooding; extensive flooding to Sumava Resorts area; water approaches top of levees
- 2. Tippecanoe River in northern IN
 - Extensive residential flooding; some evacuations necessary
- 3. Elkhart River at Goshen, IN
 - Major flood in progress; many evacuations of residential areas necessary
 - Extensive road closures in Elkhart, IN
- 4. St. Joseph River at South Bend and at Niles, MI
 - Record Flooding at 15.1 feet; currently at 17.33 feet
 - Extensive flooding in Niles (pop. 11k)
- 5. Illinois River in northeast IL
 - Expected to reach top of levees in Ottawa; threatening St. Elizabeth Medical Center property
 - Residential flooding in Morris, IL (pop. 13k)



National Weather Forecast







Rain Rain and T'Storms Rain and Snow Snow

Today

Flash Flooding Possible (hatched) Severe T'Storms Possible (hatched) Freezing Rain Possible (hatched) Heavy Snow Possible (hatched)

Day 2 National Forecast Chart Valid Fri, Feb 23, 2018, issued 4:49 AM EST Thu, Feb 22, 2018 DOC:NOAA/NWS:NCEP/Weather Prediction Center Prepared by Mcreynolds with WPC/SPC/NHC forecasts

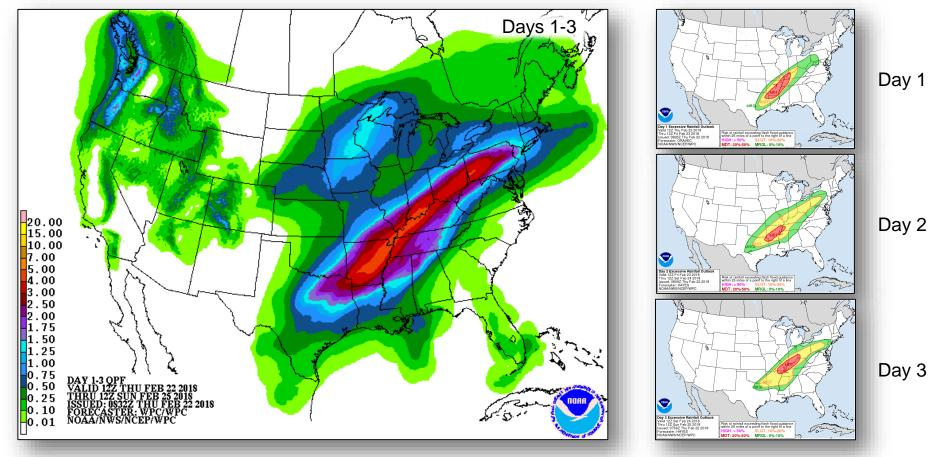
Rain <mark>Rain and T'Storms</mark> Rain and Snow Snow

Flash Flooding Possible (hatched) Severe T'Storms Possible (hatched) Freezing Rain Possible (hatched) Heavy Snow Possible (hatched)

Tomorrow

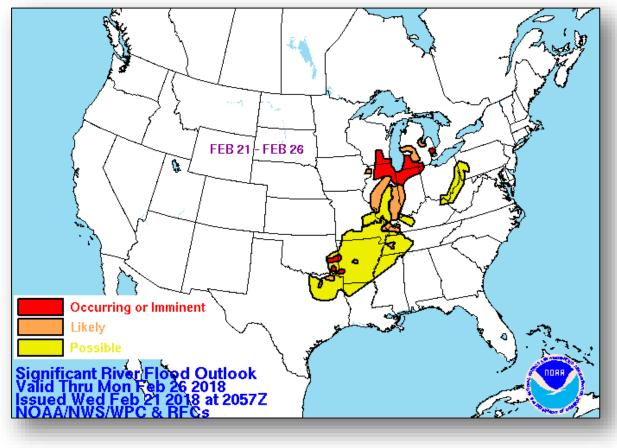
Precipitation & Excessive Rainfall Forecast





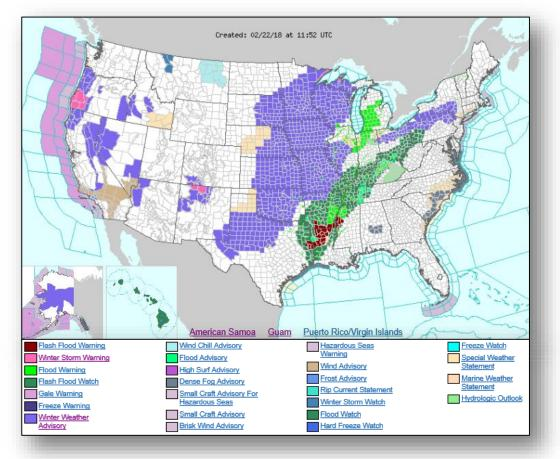
Significant River Flood Outlook





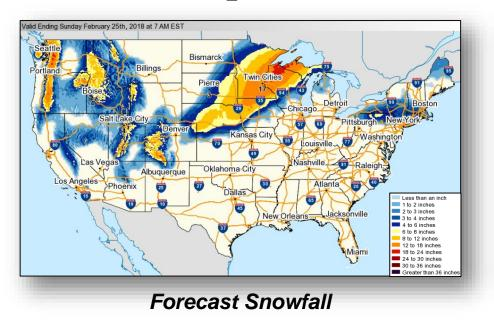
Active Watches and Warnings

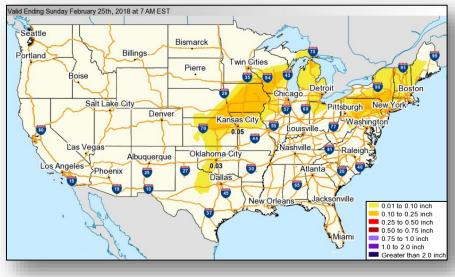




Winter Precipitation Outlook



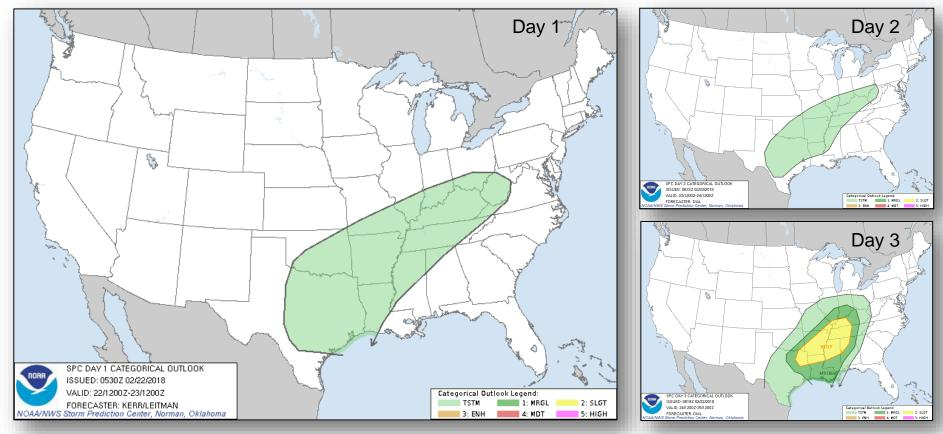




Forecast Ice Accumulation

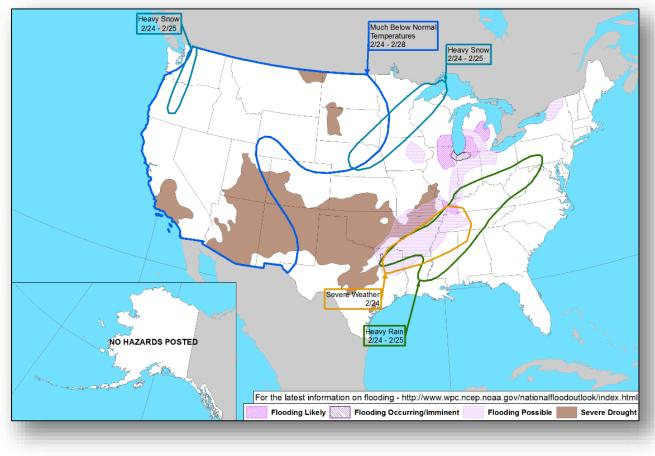
Severe Weather Outlook – Days 1-3





Hazards Outlook – Feb 24-28





Joint Preliminary Damage Assessments



Region	State / Location	Event	IA / PA	Number of Counties		Start – End
		Event		Requested	Completed	Start – Enu
111	WV	Severe Weather and Flooding February 15, 2018	IA	N/A	N/A	N/A
			PA	22	0	2/21 – TBD
IV	KY	Rains, Mudslides and Flooding February 9, 2018 and continuing	IA	N/A	N/A	N/A
			PA	17	0	2/22 – TBD
IX	American Samoa	Tropical Cyclone Gita February 7, 2018 and continuing	IA	1	0	2/14 – TBD
			PA	1	0	2/14 – TBD

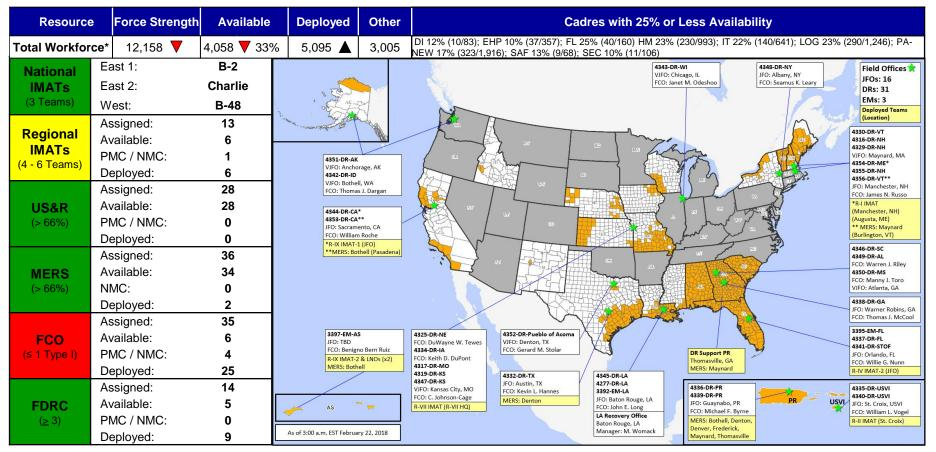
Disaster Requests & Declarations



Declaration Requests in Process	Requests APPROVED (since last report)	Requests DENIED (since last report)				
2	IA	PA	нм	Date Requested	0	0
AK – DR Severe Storm		х	x	January 25, 2018		
MT – (Appeal) Wildfires		х	x	January 26, 2018		

Readiness – Deployable Teams and Assets





*Effective February 20, 2018, the process for reporting Total Workforce numbers has changed and numbers have required a one time adjustment. Numbers are now being pulled directly from DTS.

FEMA Readiness – Activation Teams



Resource	Status	Total	Status	Activated Team	Activation Level	Activation Times	Reason / Comments
NWC		5	Steady State				
NRCC		2	Available				
HLT		1	Available				
RWCs/MOCs		10	Steady State				
RRCCs		10	Available				

Backup Regions: VIII, III, & V





FEMA's mission is to support our citizens and first responders to ensure that as a nation we work together to build, sustain, and improve our capability to prepare for, protect against, respond to, recover from, and mitigate all hazards.