The Disaster Center is dedicated to the idea that disaster mitigation is cost effective and individuals pursuing their own interest are the greatest potential force for disaster reduction.

Please consider making a small donation to the Disaster Center



When disaster mitigation is cost effective, we are on the road to bringing disasters to an end.



# **FEMA**

## Daily Operations Briefing Monday, March 5, 2018 8:30 a.m. EST

Significant Activity – Mar 2-5



#### Significant Events:

Northeast coastal storm

#### **Tropical Activity:**

Western Pacific – No activity affecting U.S. interests

#### Significant Weather:

- Heavy snow possible Northern Plains to Upper Mississippi Valley
- Freezing rain possible portions of Upper Mississippi Valley, Great Lakes, and Central Appalachians
- Red Flag Warnings CO, KS OK & TX; Critical/elevated fire weather conditions NM, TX, OK, KS, NE & CO
- Space Weather: Past 24 hours: none observed; next 24 hours: none predicted

#### Earthquake Activity: No significant activity

#### **Declaration Activity:**

Major Disaster Declaration approved - American Samoa

### Northeast Coastal Storm – March 1-4



#### **Situation**

Recovery from a powerful nor'easter continues

#### Impacts

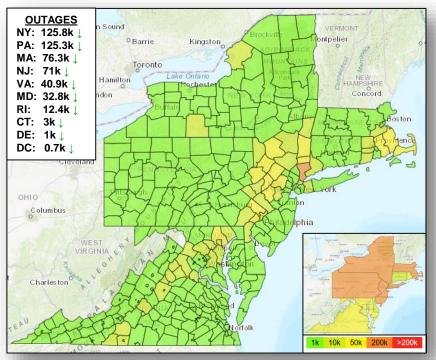
- Confirmed fatalities: VA (2) and MD (1); unconfirmed fatalities: (6) in MA, NJ, NY, and MD
- Power outages trending down from previous reports (as of 7:30 a.m. EST)\*
- · Structures damaged by coastal flooding, backwater inundation & high winds
- Post-storm debris removal and power restoration continue

#### State/Local Response

- MA, MD & VA Governors declared a State of Emergency
- MA EOC at Full Activation; National Guard activated
- PA, MD, VA, DE, NY and NJ EOCs at Monitoring
- Shelters/occupants: MA 2/40, CT 1/0; NY 9/49, NJ 4/0; PA 6/105, MD 2/3 (ARC Midnight Shelter Count as of 5:30 am EST)

#### FEMA Response

- · FEMA Regions I-III continue to monitor
- Region I LNO demobilized from MA
- FEMA NWC rostered Enhanced Watch

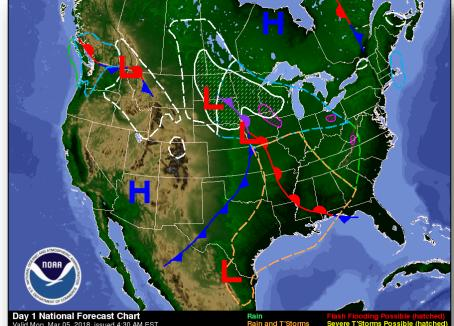


#### Customers without power as of 5:30 a.m. EST FEMA Regions I, II, & III\*

\*Customer outage data is provided by the Department of Energy's EAGLE-I system. Comprehensive National coverage of all electrical service providers is not available.

#### National Weather Forecast





Today



Day 1 National Forecast Chart Valid Mon, Mar 05, 2018, issued 4:30 AM EST DOC/NOA/NWS/NCEP/Weather Prediction Center Prepared by Mcreynolds with WPC/SPC/NHC forecasts

Rain Rain and T'Storms Rain and Snow Snow

Flash Flooding Possible (hatched) Severe T'Storms Possible (hatched Freezing Rain Possible (hatched) Heavy Snow Possible (hatched) Day 2 National Forecast Chart Valid Tue, Mar 06, 2018, issued 4:35 AM EST Mon, Mar 05, 2018 DOC/NOA/NWS/NCEP/Weather Prediction Center Prepared by Mcreynolds with WPC/SPC/NHC forecasts

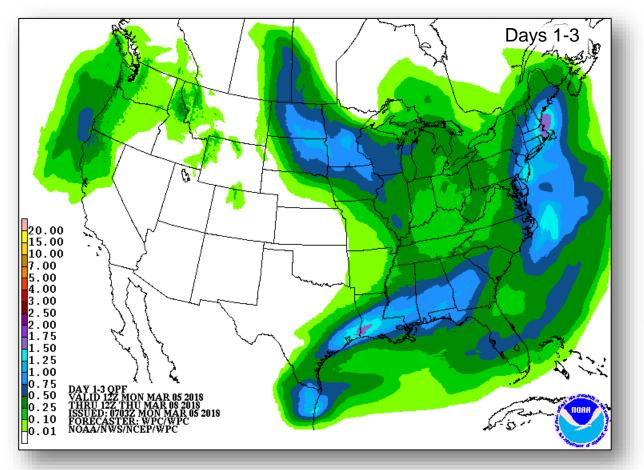
Rain Rain and T'Storms Rain and Snow Snow

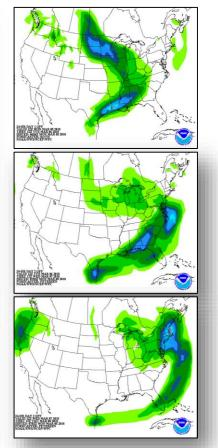
Flash Flooding Possible (hatched) Severe T'Storms Possible (hatched) Freezing Rain Possible (hatched) Heavy Snow Possible (hatched)



### **Precipitation Forecast**







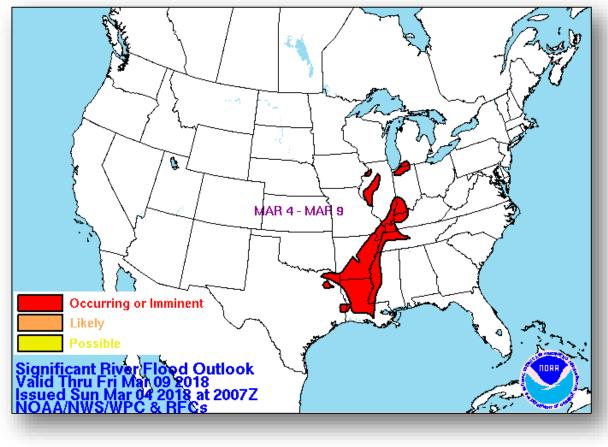
DAY 1

DAY 2

DAY 3

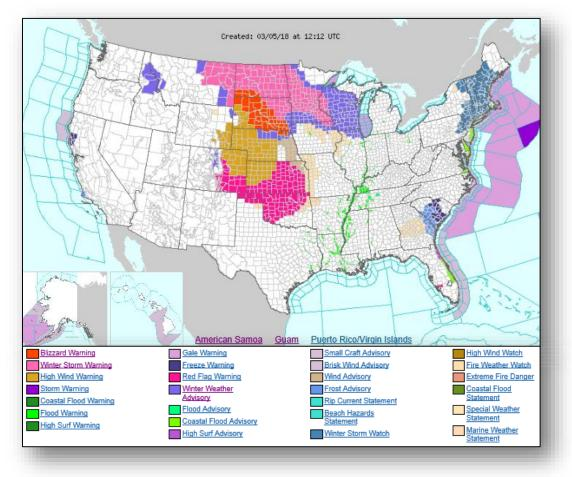
### Significant River Flood Outlook





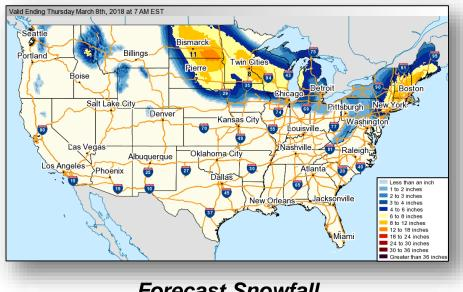
### Active Watches and Warnings





### Winter Precipitation Outlook





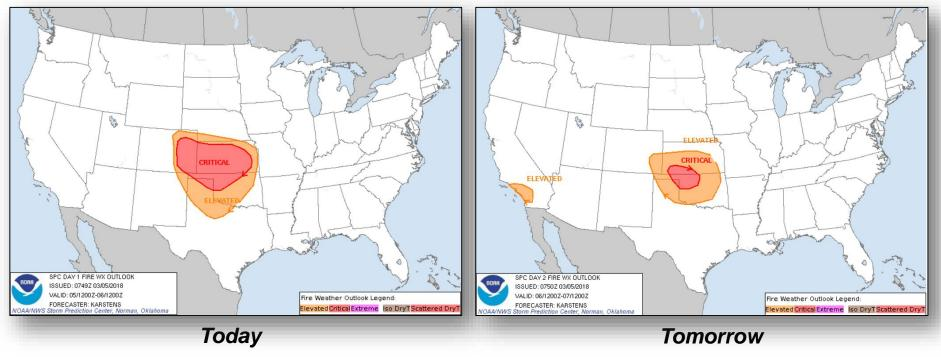




#### Forecast Ice Accumulation

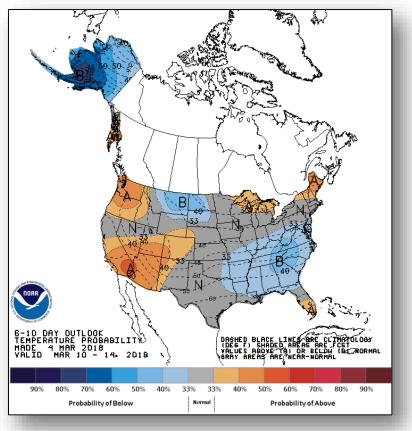
### Fire Weather Outlook



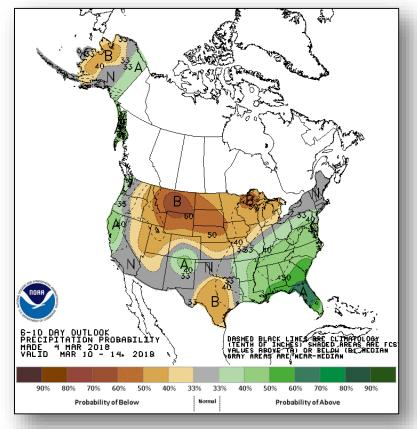


### 6-10 Day Outlooks





6-10 Day Temperature Probability





6-10 Day Precipitation Probability

### Space Weather



	Space Weather Activity	Geomagnetic Storms	Solar Radiation	Radio Blackouts	
Past 24 Hours	None	None	None	None	
Next 24 Hours	None	None	None	None	
For further information on NOAA Space Weather Scales refer to http://www.swpc.noaa.gov/noaa-scales-explanation					





### Joint Preliminary Damage Assessments



Region	State / Location	Event	IA / PA	Number of Counties		Start – End
		Event		Requested	Completed	Start – End
111	WV	Severe Weather and Flooding February 15, 2018	IA	N/A	N/A	N/A
			PA	22	22	2/22 – <mark>3/2</mark>
IV KY	KV	Rains, Mudslides and Flooding	IA	N/A	N/A	N/A
	IN I	February 9, 2018 and continuing	PA	22	22	2/22 – <mark>3/2</mark>

### Declaration Approved



#### FEMA-4357-DR-AS

- Major Disaster Declaration approved March 2, 2018 for Territory of American Samoa for Tropical Storm Gita during the period of February 7-12, 2018
- Provides:
  - o Individual Assistance
  - $\circ~$  Public Assistance, including direct federal assistance
  - $\circ~$  Hazard Mitigation for the entire Territory
- FCO is Benigno Bern Ruiz





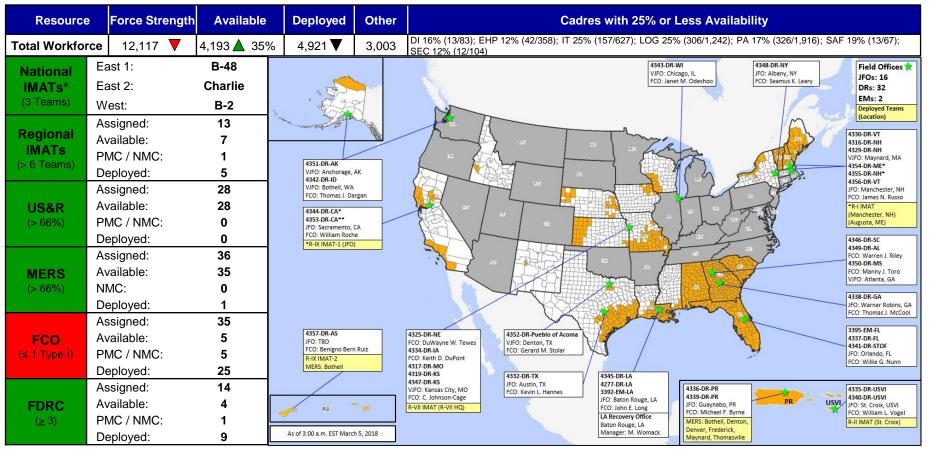
### Disaster Requests & Declarations



Declaration Requests in Process						Requests DENIED (since last report)
2	IA	ΡΑ	нм	Date Requested	1	0
AK – DR Severe Storm		х	x	January 25, 2018		
MT – (Appeal) Wildfires		х	х	January 26, 2018		
AS – DR Tropical Storm Gita	x	х	x	February 25, 2018	Declared March 2, 2018	

### Readiness – Deployable Teams and Assets





\* B-2 Status: Assemble ≤ 2-hrs, On Site ≤ 18-hrs; B-48 Status: Assemble and deploy ≤ 48hrs; Charlie Status: No team assemble time requirement

### FEMA Readiness – Activation Teams



Resource	Status	Total	Status	Activated Team	Activation Level	Activation Times	Reason / Comments
NWC		5	Steady State				
NRCC		2	Available				
HLT		1	Available				
RWCs/MOCs		10	Steady State				
RRCCs		10	Available				

#### Backup Regions: VIII, X, & VI





FEMA's mission is to support our citizens and first responders to ensure that as a nation we work together to build, sustain, and improve our capability to prepare for, protect against, respond to, recover from, and mitigate all hazards.