The Disaster Center is dedicated to the idea that disaster mitigation is cost effective and individuals pursuing their own interest are the greatest potential force for disaster reduction.

Please consider making a small donation to the Disaster Center



When disaster mitigation is cost effective, we are on the road to bringing disasters to an end.



# **FEMA**

# **Daily Operations Briefing**

Thursday, March 10, 2016

8:30 a.m. EST

# Significant Activity: March 10-11



**Significant Events:** Severe Weather/Flooding – Southern Plains/Lower MS Valley **Significant Weather:** 

- Flash Flooding Southern Plains & Lower/Middle Mississippi Valley to Ohio Valley
- Rain/thunderstorms Southern Plains to Ohio valley & Southeast
- Rain/snow northern California, Northwest, Northern Rockies & Northeast
- · Heavy Snow portions of Northern Intermountain & northern California
- Critical/Elevated Fire Weather Areas & Red Flag Warnings none
- Space Weather: None for past 24 hours; none expected for next 24 hours

**Tropical Activity:** No activity affecting U.S. territories

Earthquake Activity: No significant activity

### **Declaration Activity:**

NM – Denied 3/9

# Severe Weather - Southern Plains/Lower MS Vallew FEMA

### **Current Situation**

- Heavy/intense rainfall and thunderstorms continue to impact the southern Great Plains into the Lower Mississippi and Ohio valleys bringing flash flooding and river flooding to these areas
- Rainfall amounts have already exceeded 12 inches in parts of northwest LA

### **State/Local Impacts**

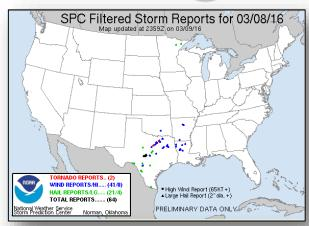
#### Louisiana

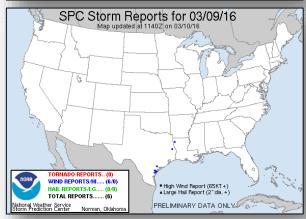
- 3,000 homes under mandatory evacuations in Bossier Parish
- 1 confirmed fatality (Bienville Parish)(1confirmed in OK)
- Portions of I-20 and US 70 closed in Webster Parish
- Schools closed in 5 parishes; state/government offices closed in 17 parishes
- Power outages: 9k customers\* (peak 19,900)
- 6 shelters open with 349 occupants (ARC Midnight Shelter Count)
- 14.40 inches (highest observed rainfall) near Bossier City
- 12.16 inches (observed rainfall) near Minden

#### Texas

- 150 people under voluntary evacuations in Limestone County (central TX)
- Power outages: 4k customers\* (peak 31,010)
- 8 shelters open with 10 occupants (ARC Midnight Shelter Count)

(\*Note: Customer outage data is provided by the Department of Energy's EAGLE-I system. Comprehensive National coverage of all electrical service providers is not available.)





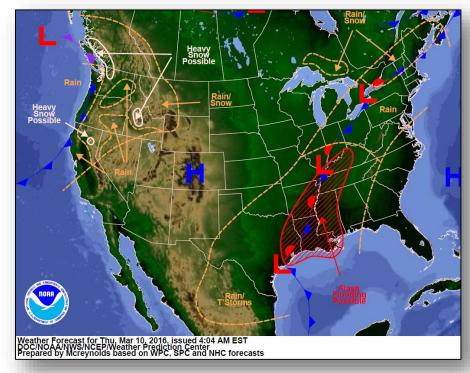
# Severe Weather - Southern Plains/Lower MS Valle FEMA

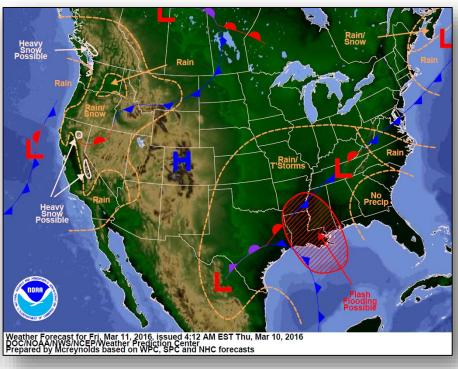
### **State/Federal Response**

- FEMA Region IV RWC at Watch/Steady State; RRCC not activated
  - KY EOC at Monitoring
- FEMA Region VI RWC at Enhanced Watch (Dayshift only); RRCC not activated
  - LNO deployed to LA EOC; LNO demobilized from TX EOC
  - LA EOC at Partial Activation
    - Gov. declared a State of Emergency for 16 parishes
    - National Guard activated to assist in water rescues
  - TX EOC returned to Normal Operations on March 9
- FEMA NWC at Watch/Steady State; NRCC not activated
- No requests for FEMA assistance

### National Weather Forecast



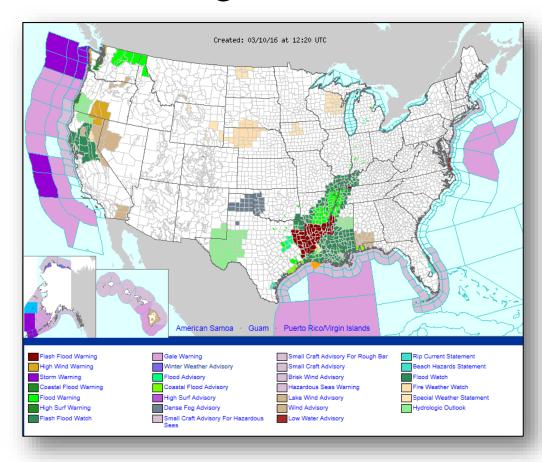




Today Tomorrow

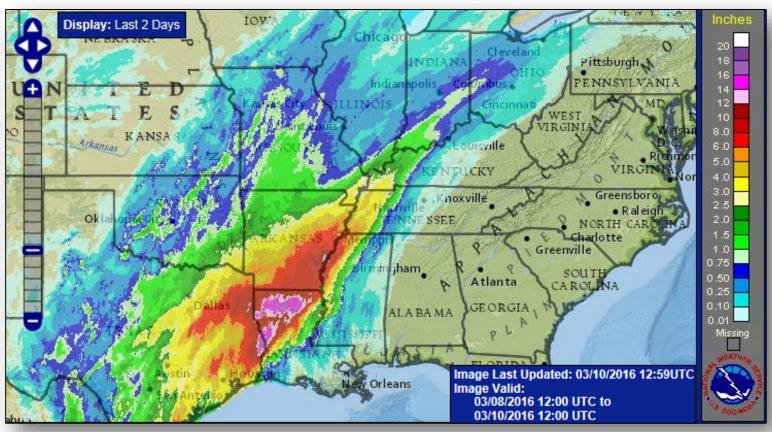
# Active Watches/Warnings





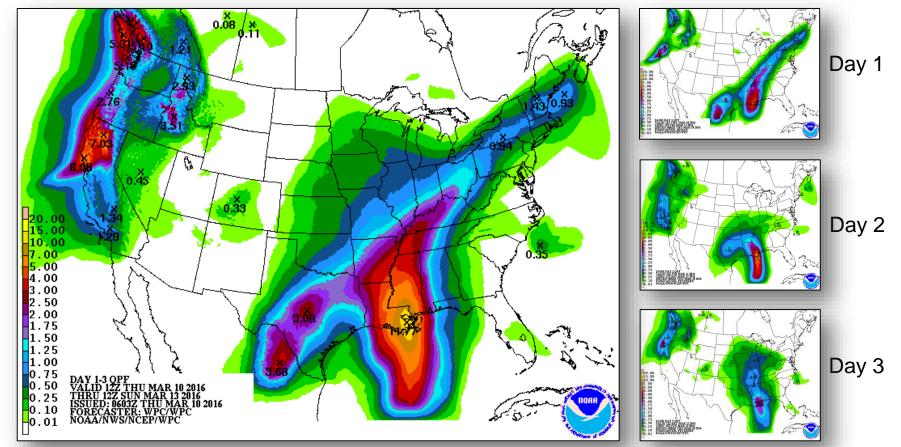
# Observed Precipitation – Last 2 Days





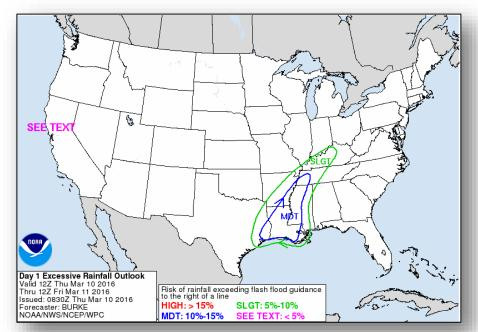
# Precipitation Forecast, 1-3 Day

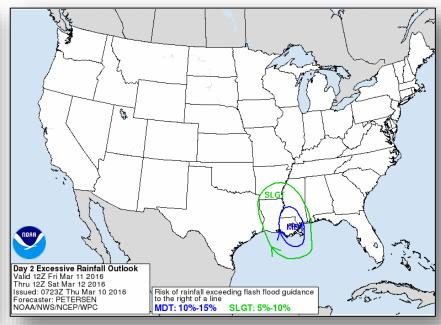




### Flash Flood Potential



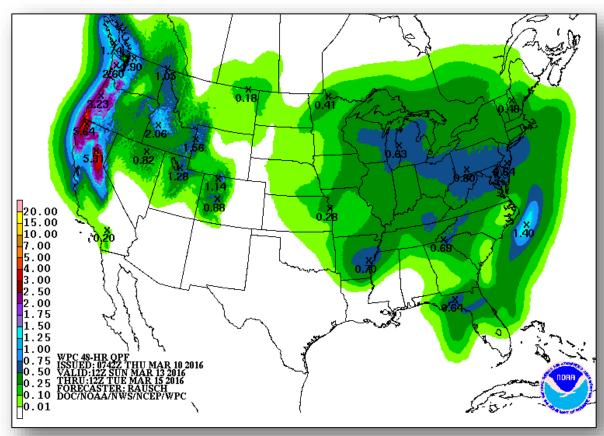




Today Tomorrow

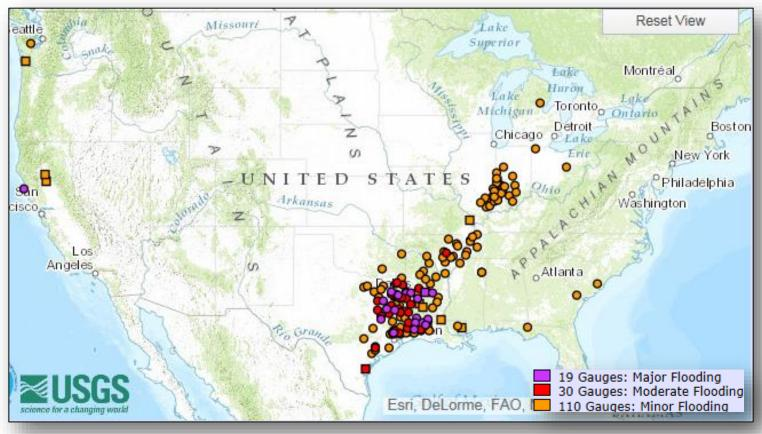
# Precipitation Forecast, 4-5 Day





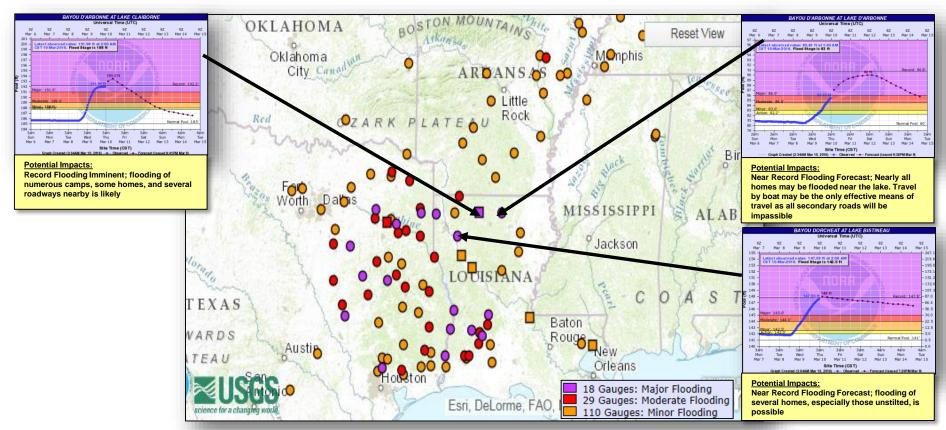
### River Forecast





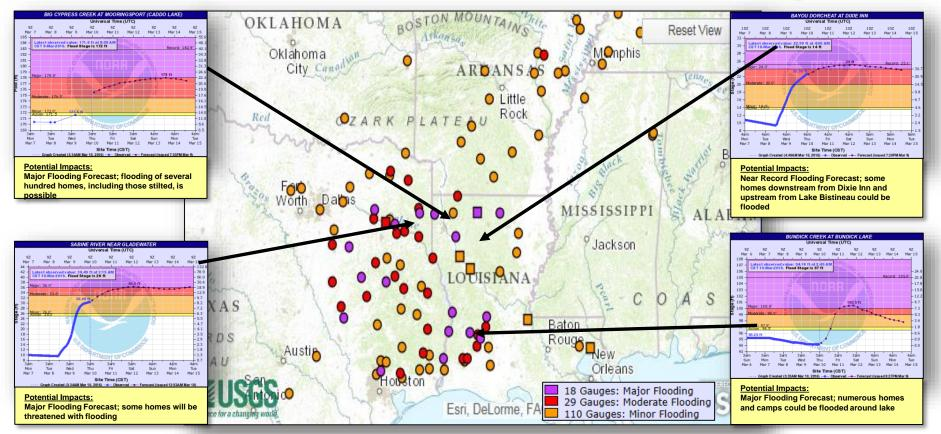
### River Forecast





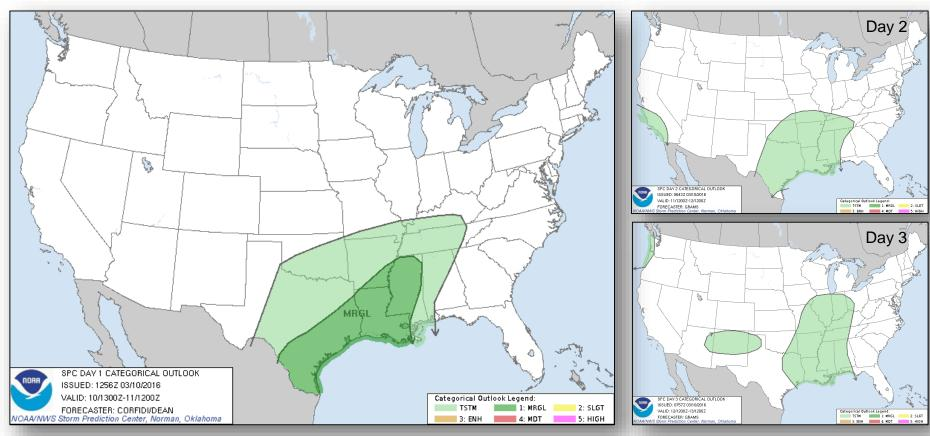
### River Forecast





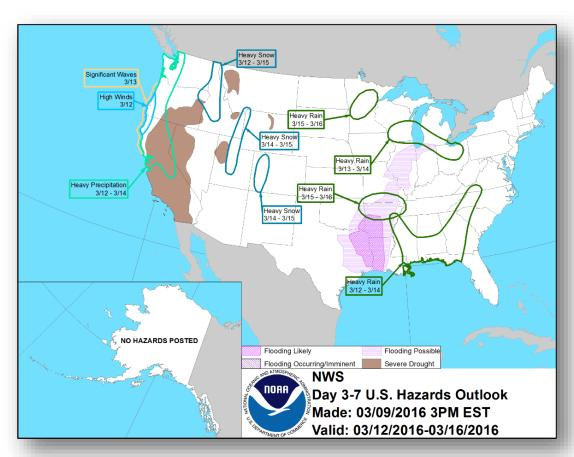
### Convective Outlook





### Hazard Outlook March 12-16




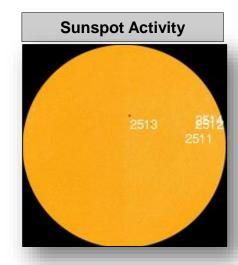


# Space Weather



	Past 24 Hours	Current	Next 24 Hours
Space Weather Activity	None	None	None
Geomagnetic Storms	None	None	None
Solar Radiation Storms	None	None	None
Radio Blackouts	None	None	None





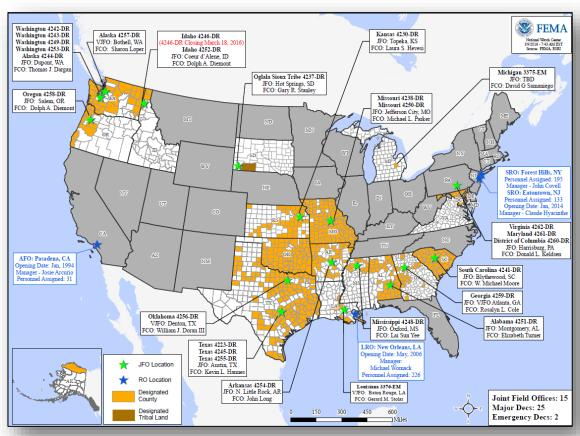
# Disaster Requests & Declarations



Declaration Requests in Process	Requests APPROVED (since last report)	Requests DENIED (since last report)	
6	Date Requested	0	1
NJ – DR Severe Winter Storms, Snowstorm	February 11, 2016		
NM – DR Severe Winter Storm and Snowstorm	February 16, 2016		Denied March 9, 2016
DE – DR Severe Winter Storm and Flooding	February 18, 2016		
PA – DR Severe Winter Storm and Snowstorm	February 19, 2016		
IL – DR Severe Winter Storm and Flooding	February 26, 2016		
FL – EM Severe Storms, Tornadoes, and Straight-Line Winds	February 29, 2016		
LA – DR Flooding	March 2, 2016		

## Open Field Offices as of March 10, 2016





# Joint Preliminary Damage Assessments



Region	State / Location	Event	IA/PA	Number of Counties  Requested Complete		Start – End	
III	WV	Severe Winter Storm/Snowstorm January 22-23, 2016	PA	33	30 (+30)	2/17-TBD	
111	PA	Severe Winter Storm/Snowstorm January 22-23, 2016	PA	31	17 (+17)	2/23-TBD	
VI	LA	Severe Weather & Tornadoes February 15 -29, 2016	PA	3	3	3/8-3/8	

## FEMA Readiness – Deployable Teams /Assets



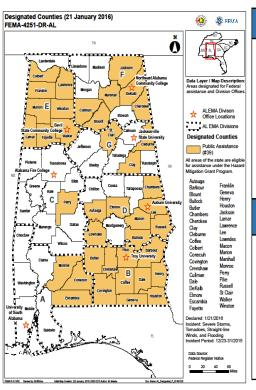
	Deployable Teams/Assets														
Resource	Status	Total	FMC Available		1 •		1				Partially Available	Not Available	Detailed, Deployed, Activated	Comments	Rating Criterion
FCO		32	14	44%	0	1	17		OFDC Readiness: <u>FCO Green Yellow Red</u> Type 1 3+ 2 1  Type 2 4+ 3 2						
FDRC		8	5	63%	0	0	3		Type 3 4 3 2  FDRC 3 2 1						
US&R		27	27	100%	0	0	0		Green = Available/FMC     Yellow = Available/PMC     Red = Out-of-Service     Blue = Assigned/Deployed						
National IMAT		3	3	100%	0	0	0		Green: 3 avail     Yellow: 1-2 avail     Red: 0 avail (Individual N-IMAT red if 50% of Section Chiefs and/or Team Leader is unavailable for deployment.)						
Regional IMAT		13	6	46%	0	0	8*	Deployed: RIII Deployed to PA (4260/4261) and AL (Training) RV (Team 1) Deployed to MI RVI (Team 1) Deployed to AR; (Team 2) Deployed to AL (Training) RVII Deployed to MO RIX (Team 2) Deployed to OR RX Deployed to WA *Deployed but Available to re-deploy: RII (Deployed in place for Regional Relocation Taskforce)	Green: 7 or more avail Yellow: 4 - 6 teams available Red: > 8 teams deployed/unavailable R-IMAT also red if TL Ops/Log Chief is unavailable & has no qualified replacement						
MERS Teams		18	18	100%	0	0	0	Deployed: None	Green = >66% available     Yellow = 33% to 66% available     Red = <33% available						

### FEMA Readiness – National/Regional Teams



	National/Regional Teams										
Resource	Status	Total	tal FMC Available				Partially Available	Not Available	Status	Comments	Rating Criterion
NWC		5	5	100%	0	0	Not Activated		• Green = FMC		
NRCC		2	344	89%	0	44	Not Activated		• Yellow = PMC • Red = NMC		
HLT		1	N/A	N/A	0	0	Not Activated				
DEST							Not Activated				
RRCCs		10	10	100%	0	0	Not Activated				
RWCs/MOCs		10	10	100%	0	0	Not Activated	Region VI: Enhanced Watch (Dayshift)			

#### **DESIGNATED COUNTIES / DISASTER SUMMARY**



#### **Disaster Overview**

- Designated counties: 39 Public Assistance only
- Incident: 12/23/2015 12/31/2015
- FEMA-4152-DR-AL was declared on 01/21/2016 for 39 PA counties and Hazard Mitigation statewide
- Joint Field Office opened on 02/01/2016
- External Affairs transitioned to Region IV on COB 03/03/2016

#### **Joint State-FEMA Priorities**

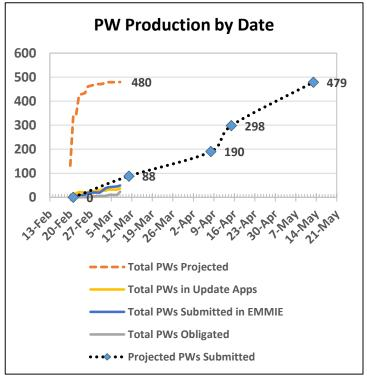
- Safety and security of all personnel
- 2. Obligate Public Assistance funds to eligible applicants
- 3. Apply 406 Mitigation to every Public Assistance Project possible and educate applicants on participation in the Hazard Mitigation Grant Program for this disaster





#### PUBLIC ASSISTANCE / ENVIRONMENTAL AND HISTORIC PRESERVATION

Requests for Public Assistance								
Eligible RPAs	143							
Percent Received			100%					
	Kick-Off Meet	ings						
All Kick-Off Meetings Co	mpleted		146					
	<b>Project Worksh</b>	<u>ieets</u>						
Projected Project Works	sheets		480					
Project Worksheets in E	MMIE		49					
Percent of Project Work	sheets in EMMIE		10.2%					
Obligated Project Work	sheets		23					
Federal Share Obligated			\$604,011					
PA S.5 100% Dollars of Project Workseets								
Category	Value	Under Review	Obligated					
A. Debris Removal	\$589,200	\$33,095	\$14,409					
B. Protective Measure	\$2,311,800	\$144,185	\$81,901					
C. Roads and Bridges	\$23,620,765	\$1,757,733	\$697,708					
D. Water Facilities	D. Water Facilities \$7,414,000 \$0							
E. Public Buildings	\$0							
F. Public Utilities	\$3,488,100	\$10,461	\$10,461					
G. Recreation/Other	\$2,143,909	\$0	\$0					
Total	\$42,098,074	\$1,945,475	\$804,479					









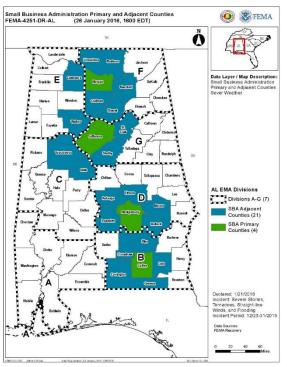
### **NFIP / HAZARD MITIGATION**

National Flood Insurance Program Clai	<u>ms</u>	Hazard Mitigation				
Total No. of Claims	331	Floodplain Insurance	Projected	Completed As of COB 03/07/2016	Total Completed	Percent Complete d
No. of Claims Closed with Payment	161	Total Non-Participating Community Visits	61	1	43	70%
No. of Claims Closed without Payment	60	Non-Participating Community Visits-4251 Designated	40	1	37	93%
Total No. of Closed Claims	221	Non-Participating Community Visits-Not 4251 Designated	21	0	6	29%
% Closed	66.77%	Non-Participating Communities Joining NFIP	61	1	2	3%
Total Paid on All Claims	\$4,044,254	Insurance Agencies Contacted	65	0	31	48%





#### **SMALL BUSINESS ADMINISTRATION**

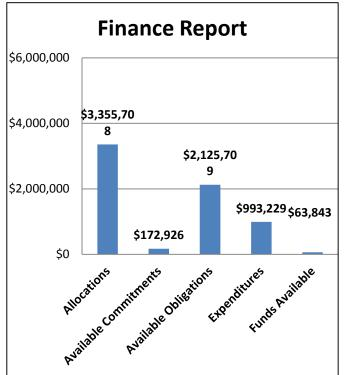


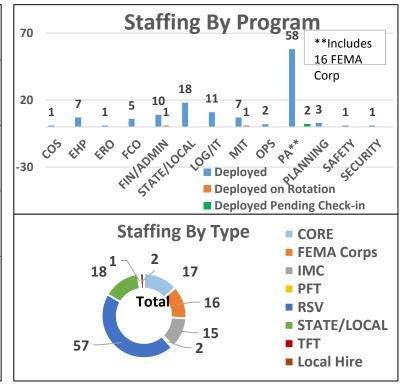
Small Business Administration Loan Status									
Loan Applications	Home	Business	Economic Injury	Total					
Applications Received	117	18	0	135					
Applications Approved	51	6	0	57					
Dollars Approved	\$2,534,900	\$321,200	\$0	\$2,856,100					





#### **STAFFING**











FEMA's mission is to support our citizens and first responders to ensure that as a nation we work together to build, sustain, and improve our capability to prepare for, protect against, respond to, recover from, and mitigate all hazards.