The Disaster Center is dedicated to the idea that disaster mitigation is cost effective and individuals pursuing their own interest are the greatest potential force for disaster reduction.

Please consider making a small donation to the Disaster Center



When disaster mitigation is cost effective, we are on the road to bringing disasters to an end.



## FEMA Daily Operations Briefing Sunday, May 13, 2018 8:30 a.m. EDT

### Kīlauea Eruption – Hawai'i County, HI



#### **Situation**

On May 3, a lava flow broke to the surface in lower Puna on the Big Island of HI. Numerous fissure vents have formed in and around the Leilani estates subdivision. Aftershocks continue. No major damage to critical infrastructure has occurred.

#### Impacts

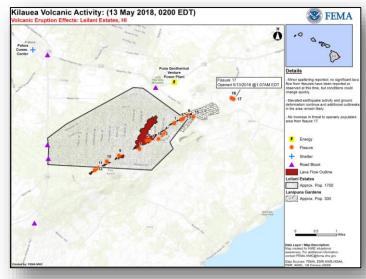
- Evacuations: Approximately 2k residents (900 homes)
- Shelters: 2 shelters / 311 (+125) occupants (ARC Midnight Shelter Count, 7:36 a.m. EDT)
- Damage: 36 structures (27 homes) affected
- Portions of Highway 130 and Pohoiki Road remain closed
- Water supply to lower Puna shut down; a 50% "restricted use" in effect (pop 3,500)
- FAA extended Temporary Flight Restriction through May 15
- · Hawaii Volcanoes National Park closed until further notice

#### <u> State / Local Response</u>

- HI EOC at Partial Activation (days only)
- Governor declared a State of Emergency & activated HI National Guard
- Major Disaster Declaration FEMA-4366-DR-HI approved on May 11, 2018

#### FEMA Response

- FEMA Region IX RWC & Pacific Area Watch at Steady State; continue to monitor
- Two FEMA Region IX LNOs deployed to HI EOC & Hawai'i County Civil Defense
- National IMAT East-1 deployed to HI-EMA (O'ahu) & Hawai'i County, HI
- Portions of National IMAT East-2 & Region IX personnel deployed to HI-EMA (O'ahu)
- FEMA NWC is monitoring

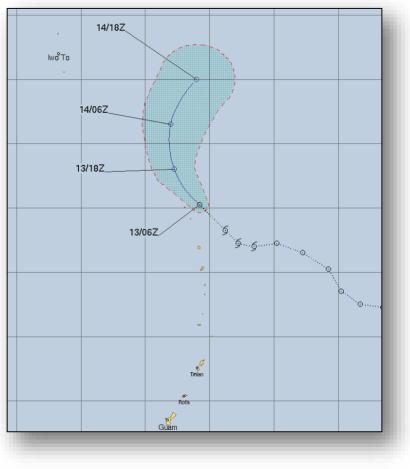


#### Tropical Outlook – Western Pacific



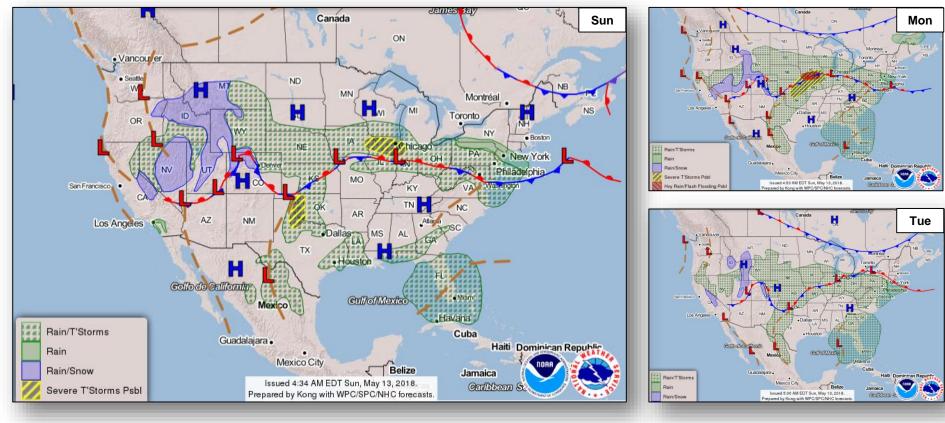
<u>Tropical Depression 04W</u> (Warning #6 as of 5:00 a.m. EDT)

- Located 433 miles NNE of Andersen Air Base, Guam
- Moving NE at 12 mph, away from Guam
- Maximum sustained winds 35 mph
- No threat to U.S. interests



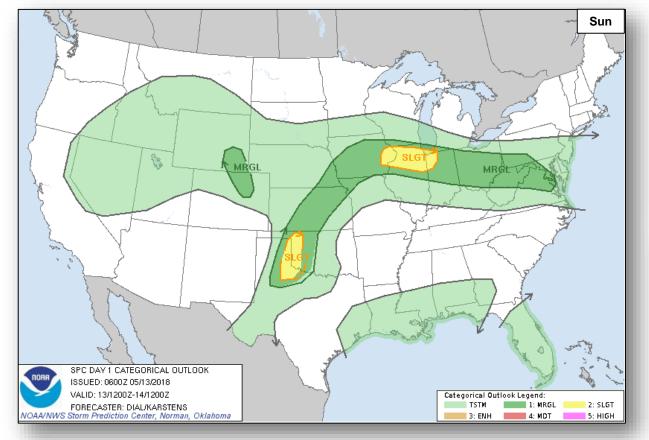
#### National Weather Forecast

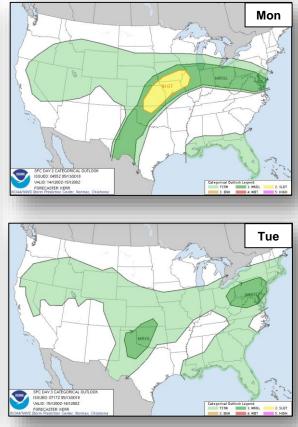




#### Severe Weather Outlook







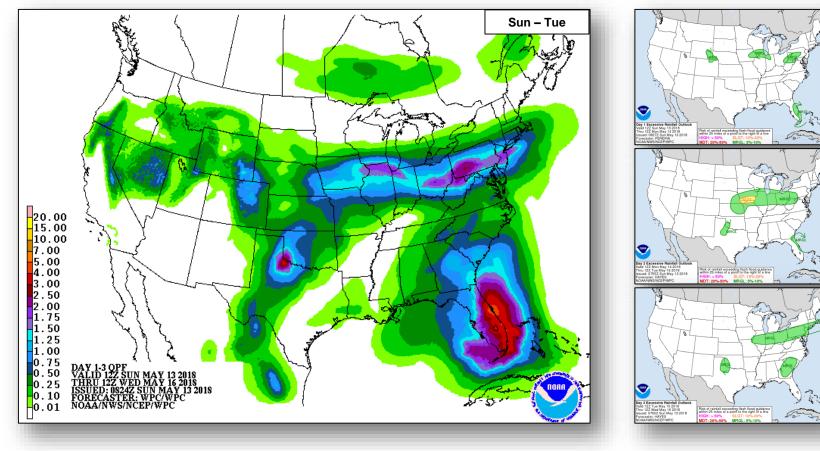
#### Precipitation / Excessive Rainfall Forecast



Sun

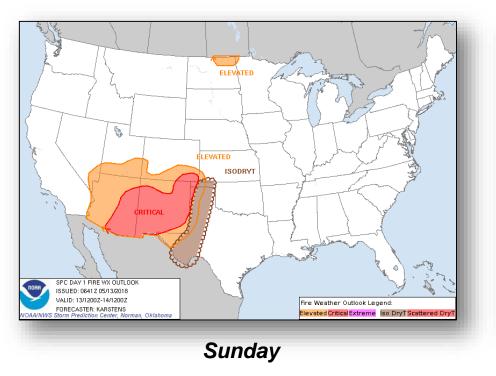
Mon

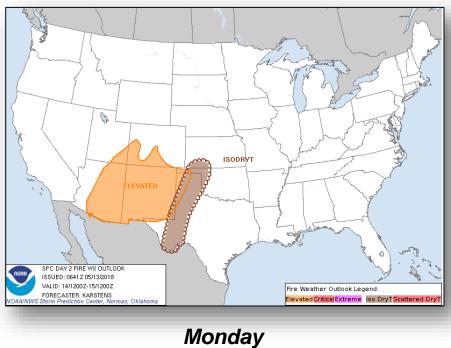
Tue



#### Fire Weather Outlook

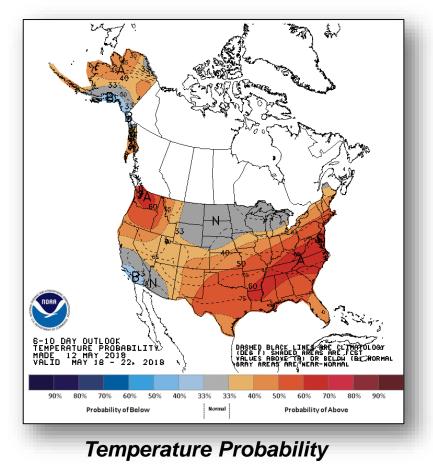


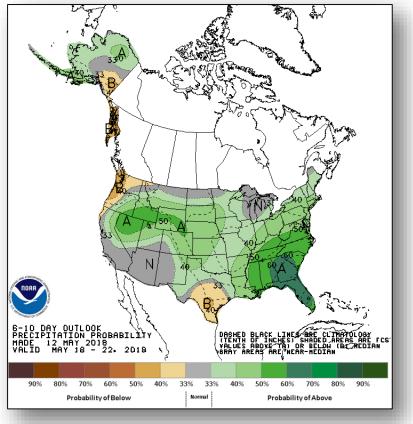




#### Long Range Outlooks – May 18-22









**Precipitation Probability** 

#### Space Weather



	Space Weather Activity	Geomagnetic Storms	Solar Radiation	Radio Blackouts			
Past 24 Hours	None	None	None	None			
Next 24 Hours	None	None	None	None			
For further information on NOAA Space Weather Scales refer to: <u>http://www.swpc.noaa.gov/noaa-scales-explanation</u>							





### Wildfire Summary



Fire Name	FMAG #	Acres	Percent	Evacuations		Fatalities /				
(County)	(County) FMAG # Burned Contained (Residents)		Threatened	Damaged	Destroyed	Injuries				
	Arizona (1)									
Viewpoint Fire (formerly 89 East Fire) - <b>FINAL</b> (Yavapai)	xxxx-FM-AZ	5,600	80%	Lifted	0	14 (2 homes)	0	0 / 0		

### Joint Preliminary Damage Assessments



Pagion	State /	Event	IA / PA	Number of Counties		Start – End	
Region	Location	Event		Requested	Completed	Start - Enu	
	NH	Snow March 13-14, 2018		0	0	N/A	
				3	3	3/29 – 5/10	
	N40	Snow March 13-14, 2018	IA	0	0	N/A	
	MA		PA	5	0	4/25 – TBD	
VT	Vт	Heavy Rain and Wind May 4-5, 2018	IA	0	0	N/A	
	VI		PA	6	0	TBD	
VII NE		Winter Storm	IA	0	0	N/A	
		April 13-18, 2018	PA	34	16	4/30 – TBD	

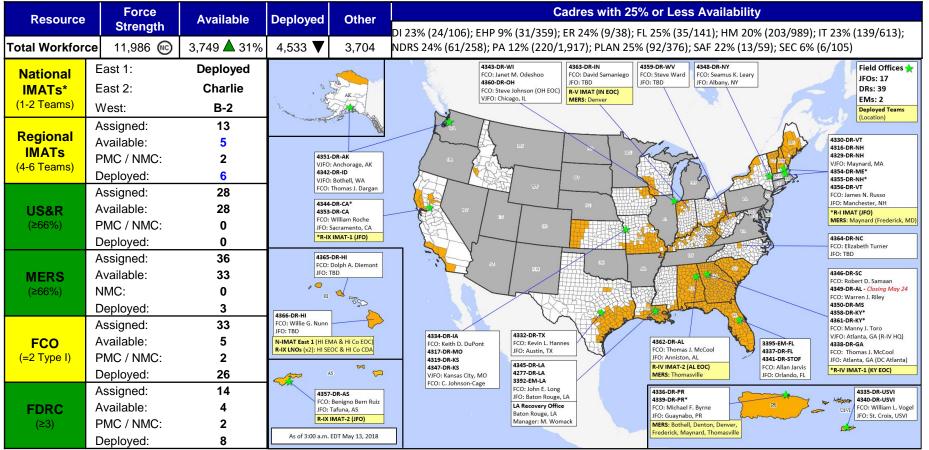
#### **Disaster Requests and Declarations**



Declaration Requests in Process	Requests APPROVED (since last report)	Requests DENIED (since last report)				
6	IA	ΡΑ	нм	Date Requested	0	0
AK – DR Severe Storm		х	х	January 25, 2018		
ME – DR Severe Storms and Flooding		х	х	March 30, 2018		
NH – DR Severe Storms and Flooding		х	х	April 5, 2018		
MA – DR Severe Winter Storm		х	х	April 30, 2018		
NJ – DR Severe Winter Storm and Snowstorm		х	х	May 7, 2018		
NH – DR Severe Storms and Snowstorms		х	х	May 10, 2018		

### Readiness – Deployable Teams and Assets





\* B-2 Status: Assemble ≤2-hrs, On Site ≤ 18-hrs; B-48 Status: Assemble and deploy ≤ 48hrs; Charlie Status: No team assemble time requirement

#### FEMA Readiness – Activation Teams



Stat	tus	Activated Team	Activation Level	Activation Times	Reason / Comments
<b>NWC</b> (5 Teams)	Steady State				
<b>NRCC</b> (2 Teams)	Available				
<b>HLT</b> (1 Team)	Available				
RWC/MOCs (10 Regions)	Available				
RRCCs (10 Regions)	Available				

Backup Regions: VI, II & VII



# FEMA's mission is helping people before, during, and after disasters.