The Disaster Center is dedicated to the idea that disaster mitigation is cost effective and individuals pursuing their own interest are the greatest potential force for disaster reduction.

Please consider making a small donation to the Disaster Center



When disaster mitigation is cost effective, we are on the road to bringing disasters to an end.



FEMA

Daily Operations Briefing

Monday, July 4, 2016

8:30 a.m. EDT

Significant Activity: July 3 - 4

FEMA

Significant Events: None

Tropical Activity:

- Atlantic Tropical cyclone activity not expected next 48 hours
- Eastern Pacific Tropical Storm Agatha; Tropical Storm Blas
- Central Pacific No tropical cyclones expected through Tuesday evening
- Northwest Pacific Tropical Storm Nepartak

Significant Weather:

- Severe Thunderstorms Northern Plains, Upper Mississippi Valley, Ohio/Tennessee valleys
- Flash Flooding Ohio/Tennessee valleys
- Rain and Thunderstorms Most of the country from the Rockies to the East Coast
- Red Flag Warnings WA, OR, ID & MT
- Space Weather No space weather storms observed past 24 hours, none predicted for the next 24 hours

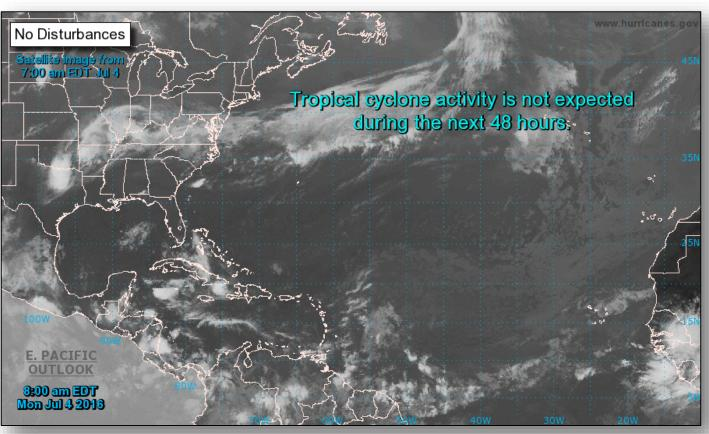
Earthquake Activity: No significant activity

Wildfire Activity: Saddle Fire (FEMA-5130-FM-UT)

Declaration Activity: None

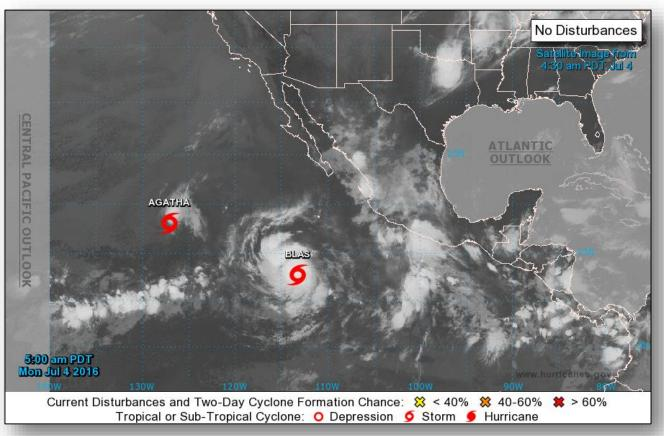
Tropical Outlook: Atlantic





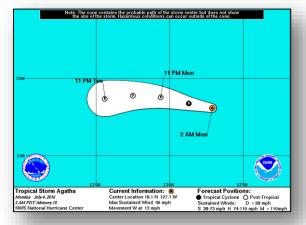
Tropical Outlook: Eastern Pacific





Tropical Outlook: Eastern Pacific







Tropical Storm Agatha: (Advisory #10– as of 8:00 a.m. EDT)


- Located 1,160 miles WSW of the southern tip of Baja California Peninsula
- Moving WNW at 13 mph
- · Maximum sustained winds of 40 mph
- Expected to weaken soon and become a remnant low by Tuesday
- No coastal watches or warnings in effect for U.S. interests

Tropical Storm Blas: (Advisory #6– as of 8:00 a.m. EDT)

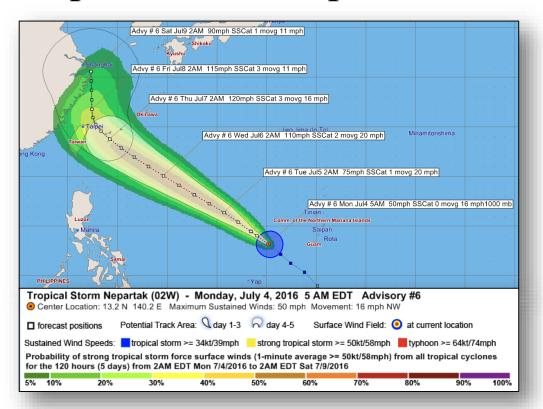
- Located 735 miles SW of Manzanillo, Mexico
- Moving steadily WNW at 9 mph
- Maximum sustained winds of 70 mph
- Quickly strengthening; expected to become a hurricane by late Tuesday
- No coastal watches or warnings in effect for U.S. interests

Tropical Outlook: Central Pacific





Tropical Storm Nepartak (02W)



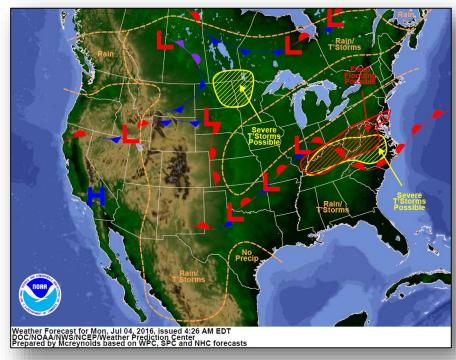


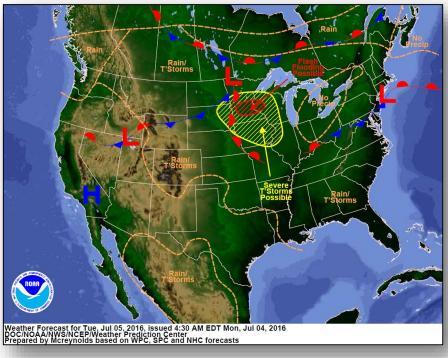
Advisory #6: (as of 11:00 p.m. EDT) FINAL

- Located 300 miles W of Guam
- Moving NW at 16 mph
- No projected threat to U.S. interests

National Weather Forecast



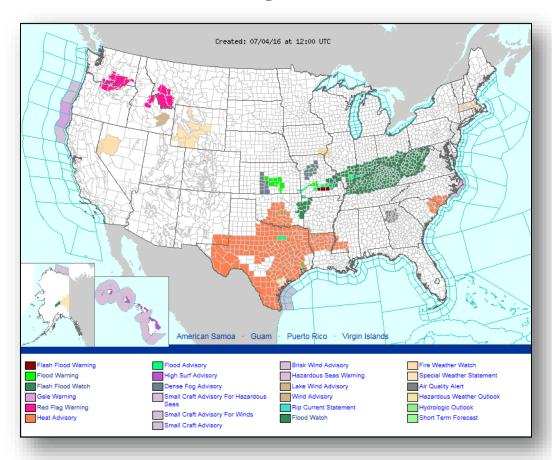




Today Tomorrow

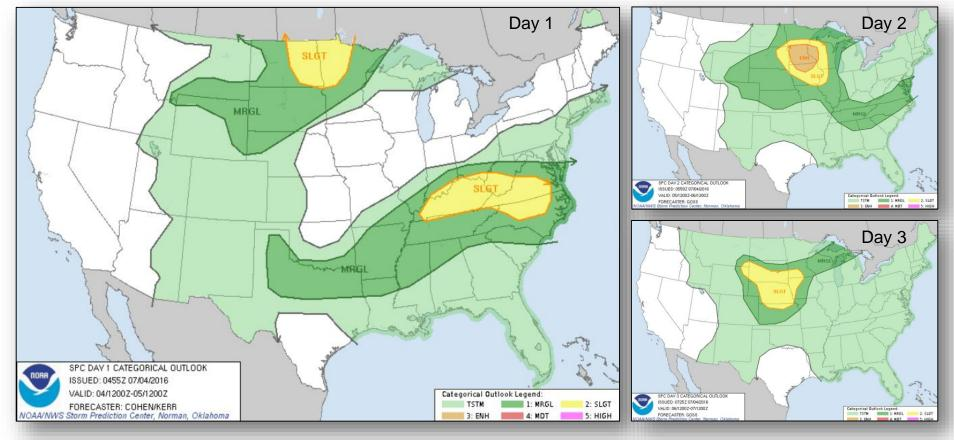
Active Watches & Warnings





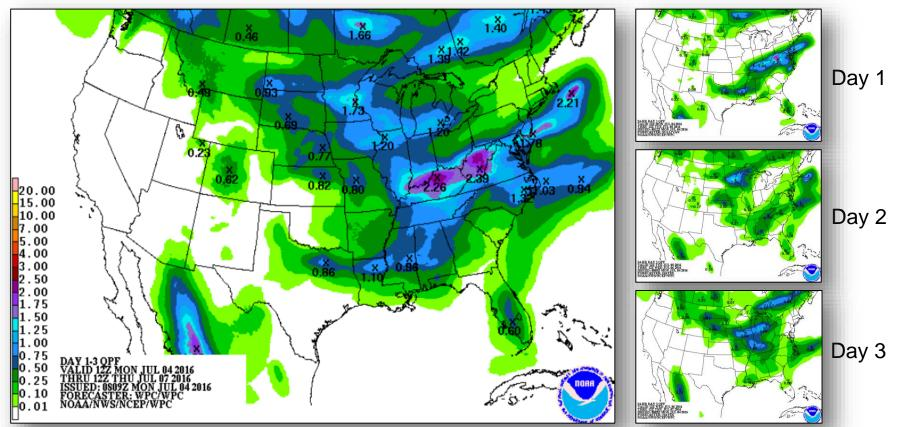
Severe Weather Outlook: Day 1 - 3





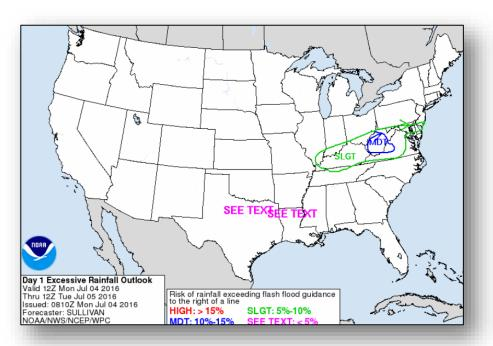
Precipitation Forecast: 1 - 3 Day

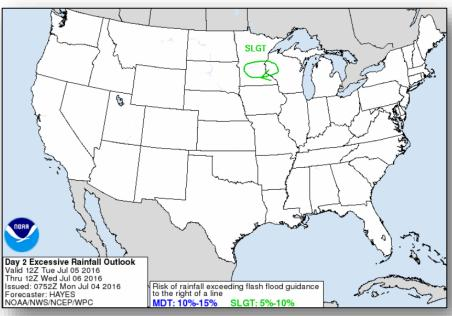




Flash Flood Potential



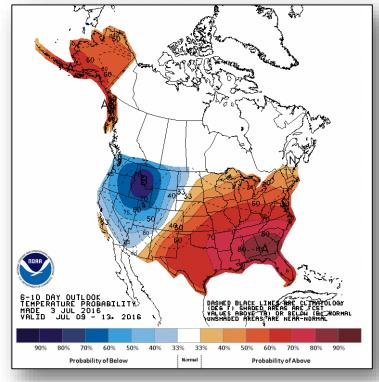




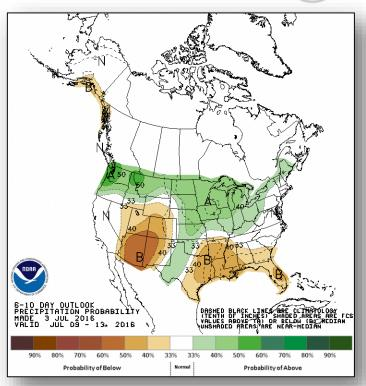
Day 1 Day 2

6 - 10 Day Outlooks





6 - 10 Day Temperature Probability





6 - 10 Day Precipitation Probability

Space Weather



	Past 24 Hours	Current	Next 24 Hours
Space Weather Activity	None	None	None
Geomagnetic Storms	None	None	None
Solar Radiation Storms	None	None	None
Radio Blackouts	None	None	None





Wildfire Summary



Fire Name (County)	FMAG #	Acres Burned	% Contained	Evacuations (Residents)	Structures Threatened	Structures Damaged / Destroyed	Fatalities / Injuries					
	Utah											
Saddle - FINAL (Washington County)	FEMA-5130-FM-UT (Approved June 21)	1,640 (+7)	42% (+13)	Lifted	54 Homes	0/0	0/2					

Joint Preliminary Damage Assessments



Region	State /	Event IA/PA		Number of	Start – End	
itogion	Location	276.11	., 41 / 1	Requested	Complete	Otart Ena
VI	ОК	Severe Weather June 11 - 14, 2016	PA	6	6	6/28 - 6/30
VII	KS	Severe Storms and Flooding May 22 - 31, 2016	PA	23 (+8)	23	6/20 - 7/1

Disaster Requests & Declarations



Declaration Requests in Process	Requests APPROVED (since last report)	Requests DENIED (since last report)	
1	Date Requested	0	0
OK: DR Severe storms, tornadoes, straight-line winds & flooding	June 28, 2016		

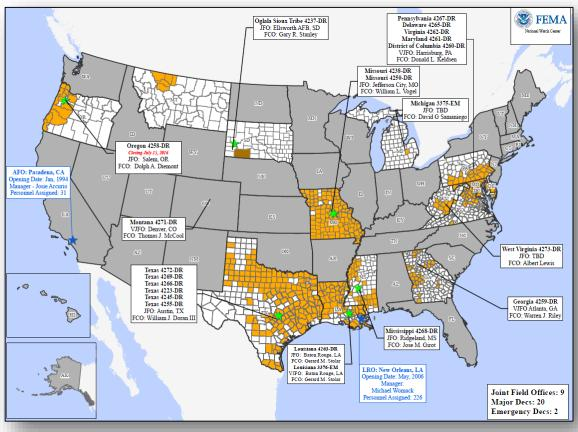
Disaster Amendments



Amendment	Effective Date	Action
Amendment No. 3 to FEMA-4273-DR-WV	July 1, 2016	Added 2 Counties for IA and PA

Open Field Offices as of July 4, 2016





FEMA Readiness: Deployable Teams & Assets



	Deployable Teams & Assets										
Resource	Status	Total	otal FMC Available		Partially Available	Not Available	Detailed, Deployed, Activated	Comments	Rating Criterion		
FCO		33	15	45%	0	1	17		OFDC Readiness: FCO Green Yellow Red Type 1 3+ 2 1		
FDRC		9	5	56%	0	0	4		Type 2 4+ 3 2 Type 3 4 3 2 FDRC 3 2 1		
US&R		28	27	96%	1	0	0	NJ TF-1 Partially Mission Capable	Green = Available/FMC Yellow = Available/PMC Red = Out-of-Service Blue = Assigned/Deployed		
National IMAT		3	3	100%	0	0	0	West – On call as of July 1	Green: 3 available Yellow: 1-2 available Red: 0 avail (Individual N-IMAT red if 50's Section Chiefs and/or Team Leader is unavailable for deployment.)		
Regional IMAT		13	8	62%	0	0	5	Deployed: RI: To WV (4273-WV) RIII: To WV (4273-WV) RIV: Team 1 to WV (4273-WV) RVI: Team 1 to TX (4266-TX) RVII: To TX (4272-TX)	Green: >6 teams available Yellow: 4 - 6 teams available Red: < 4 teams available R-IMAT also red if TL Ops/Log Chief is unavailable & has no qualified replacement		
MERS Teams		18	13	70%	0	0	5	Deployed: Denton: 2 teams to TX (4272-TX) Frederick: 1 team to WV (4273-WV) Thomasville: 1 team to WV (4273-WV) Maynard: 1 team to WV (4273-WV)	Green = >66% available Yellow = 33% to 66% available Red = <33% available		

FEMA Readiness: National & Regional Teams



	National/Regional Teams												
Resource	Status	Total	FMC Available				∩tal I		Partially Available	Not Available	Status	Comments	Rating Criterion
NWC		5 5 100% 0		0	0	Watch / Steady State							
NRCC		2	2	100%	0	0	Not Activated						
HLT		1	1 100%		0	0	Activated		• Green = FMC • Yellow = PMC				
DEST					Not Activated		• Red = NMC						
RRCCs		10	10	100%	0	0	Not Activated						
RWCs/MOCs		10	10	100%	0	0	Not Activated						



FEMA's mission is to support our citizens and first responders to ensure that as a nation we work together to build, sustain, and improve our capability to prepare for, protect against, respond to, recover from, and mitigate all hazards.