The Disaster Center is dedicated to the idea that disaster mitigation is cost effective and individuals pursuing their own interest are the greatest potential force for disaster reduction.

Please consider making a small donation to the Disaster Center



When disaster mitigation is cost effective, we are on the road to bringing disasters to an end.



# **FEMA**

## **Daily Operations Briefing**

Saturday, July 7, 2018

8:30 a.m. EDT

## Significant Activity – July 6-7



**Significant Events:** Hurricane Beryl preparations

### **Tropical Activity:**

- Atlantic Hurricane Beryl (CAT 1); Tropical Depression Three
- Eastern Pacific Tropical Storm Fabio has dissipated
- Central Pacific No tropical cyclones expected next five days
- Western Pacific no activity affecting U.S. interests

### **Significant Weather:**

- Critical and elevated fire weather CA, NV and OR
- Isolated dry thunderstorms NV, UT, CO and WY
- Red Flag Warnings CA, NV and UT

### **Declaration Activity:**

- Major Disaster Declaration approved Texas
- Amendment No. 1 to FEMA-4357-DR-AS
- FMAGs approved West Fire and Holiday fires, California

## Hurricane Beryl



### Hurricane Beryl (CAT 1) (Advisory #8A as of 8:00 a.m. EDT)

- Located 780 miles ESE of the Lesser Antilles
- Moving WNW at 14 mph
- On the forecast track, the center will approach the Lesser Antilles over the weekend and cross the island chain late Sunday or Monday
- Maximum sustained winds 75 mph
- Beryl may be downgraded to a tropical storm later this morning but short term changes in intensity, up or down, could continue to occur over the next day or two; Beryl could still be near hurricane strength as it nears Lesser Antilles
- Weakening expected once it reaches eastern Caribbean Sea on Monday
- System may not degenerate into an open trough until it reaches vicinity of Hispaniola and central Caribbean Sea on Tuesday or Wednesday
- Hurricane force winds extend 10 miles; tropical storm force winds extend 35 miles

### Preparation / Response

- PR EOC will go to Partial Activation at 10 am tomorrow and will fully activate at 2 pm
- FEMA Region II activated to Enhanced Watch (8:00 a.m.-8:00 p.m. EDT)
- FEMA Region II IMAT deploying to St. Croix, USVI today
- FEMA NWC Enhanced Watch has been rostered



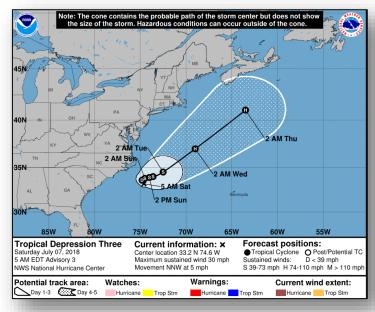


## Tropical Outlook – Atlantic

### <u>Tropical Depression Three</u> (Advisory #3 as of 5:00 a.m. EDT)

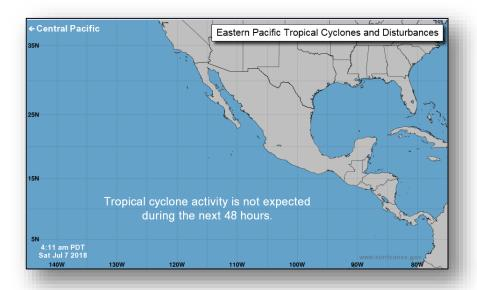
- Located 145 miles SSE of Cape Hatteras, NC
- Moving NNW at 5 mph
- Maximum sustained winds 30 mph
- Gradual strengthening forecast during next few days
- Expected to become tropical storm by Sunday
- No coastal watches or warnings in effect





## Tropical Outlook – Eastern Pacific

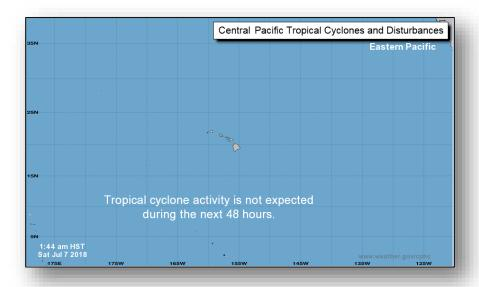


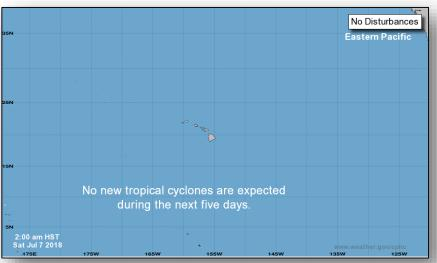




## Tropical Outlook – Central Pacific







**48 Hour Outlook** 

5 Day Outlook

### West Fire – CA



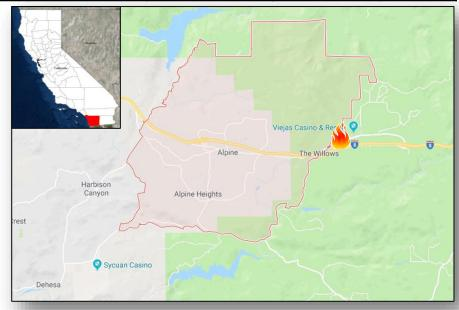
Fire Name	FMAG#/	Acres	Percent	Evacuations		Fatalities		
(County)	Approved	burned	Contained	(Residents)	Threatened	Damaged	Destroyed	Injuries
West Fire (San Diego County)	XXXX-FM-CA July 6, 2018	210	0%	Mandatory (1,000 people)	480 (455 homes)	0	0	0/0

### **Current Situation**

- Fire began July 6, 2018, and is burning in and around the community of Alpine (population 10,000)
- Threatening 455 homes (70% are primary homes, 30% are secondary homes), 25 buildings, infrastructure, and utilities
- Mandatory evacuations in effect for 1,000 people, with potential for 3,000 additional evacuations
- 5 shelters open with 78 occupants statewide (ARC Midnight Shelter Count as of 4:24 a.m. EDT)

#### Response

- CA EOC remains at Normal Operations
- Region IX RWC at Steady State, but continues to monitor



## Holiday Fire – CA



Fire Name	FMAG#/	Acres	Percent	Evacuations		Fatalities		
(County)	Approved	burned	Contained	(Residents)	Threatened	Damaged	Destroyed	Injuries
Holiday Fire (Santa Barbara County)	XXXX-FM-CA July 7, 2018	100	5%	Mandatory (3,700 people)	1,340 homes	0	0	0/0

#### **Current Situation**

- Fire began July 6, 2018, and is burning in and around the communities of Goleta and Santa Barbara (combined population 160,000)
- Threatening 1,340 homes (90% are primary homes, 10% are secondary homes), infrastructure, utilities, and watershed
- Mandatory evacuations in effect for 3,700 people
- 5 shelters open with 78 occupants statewide (ARC Midnight Shelter Count as of 4:24 a.m. EDT)

### Response

- CA EOC remains at Normal Operations
- · Region IX RWC at Steady State, but continues to monitor



## Wildfire Summary



Fire Name	FMAG	Acres	Percent	Evacuations		Fatalities /			
(County)	Number	Burned	Contained	(Residents)	Threatened	Damaged	Destroyed	Injuries	
	Colorado (2)								
Spring Creek (Costilla)	5246-FM-CO	105,733 (+2,076)	40% (+5%)	Mandatory	2,878 (2,076 homes)	119 homes	169 (+28) (160 homes)	0 / 5 (+2)	
Lake Christine (Eagle)	5249-FM-CO	4,917	3% (+3%)	Mandatory	575 (500 homes)	0	3 homes	0/3(+3)	
	Utah (1)								
Dollar Ridge (Wasatch / Duchesne)	5248-FM-UT	47,683 (+5,639)	5% (+1%)	Mandatory	1,000 homes	0	90 homes	0/0	
				California (3)					
Klamathon Fire (Siskiyou)	5250-FM-CA July 5, 2018	9,600 (+4,600)	5% (+5)	Mandatory	560 (+135) (350 homes)	0	15 (+15) (6 homes)	0 / 2 (+2)	
West Fire (San Diego)	XXXX-FM-CA July 6, 2018	400 (+190)	5% (+5)	Mandatory	480 (455 homes)	0	0	0 / 1 (+1)	
Holiday Fire (Santa Barbara)	XXXX-FM-CA July 7, 2018	100	5%	Mandatory	1,340 homes	0	0	0/0	

## FMAG Requests and Declarations



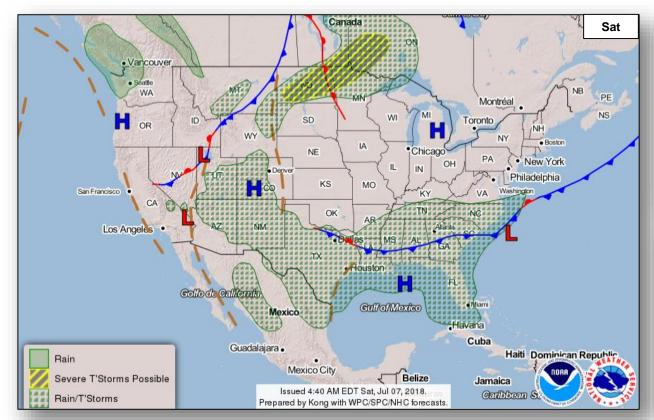
Actio	on (since last repo	rt)	Total	FMAG No. and State					
Requests DENIE	ED .		0						
Requests APPR	OVED		1	FEMA-5250-FM: California					
	Approved FMAG Data								
Fiscal Year	Current FYTD	MTD	Monthly Average*	Cumulative Acres Burned FYTD	Cumulative Denied FMAGs FYTD				
2018	27	3	7.3	354, 126	4				
Fiscal Year	Total Previous FY	Yearly Average**		Total Acres Burned Previous Fiscal Year	Total Denied FMAGs Previous Fiscal Year				
2017	60	37	7.7	870,016	16				

<sup>\*</sup> Reflects the three year average for current month

<sup>\*\*</sup> Reflects three year total average

## National Weather Forecast



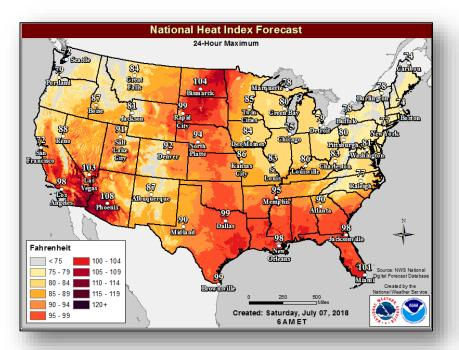


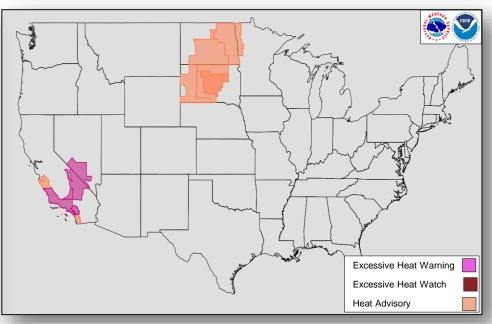




### Forecast Heat Index





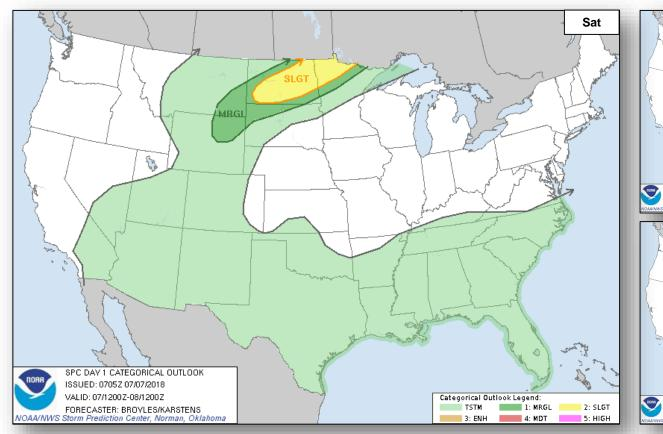


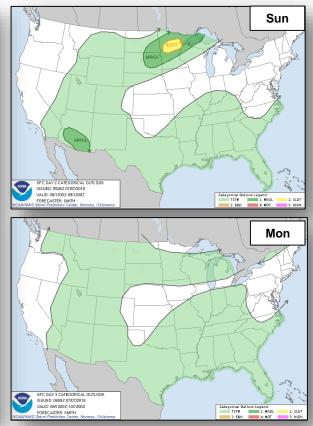
National Heat Index

Watches, Warnings, and Advisories

## Severe Weather Outlook

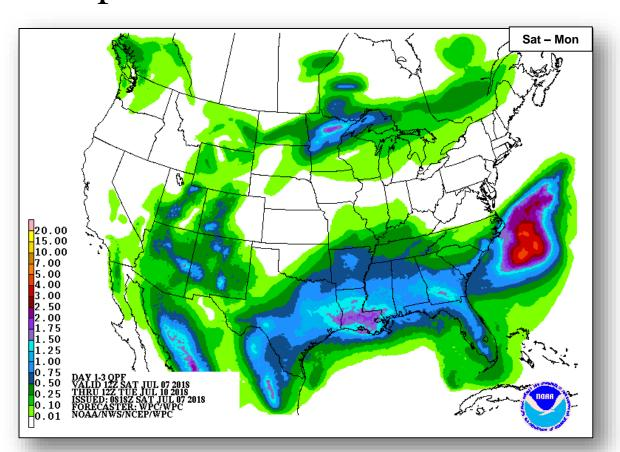


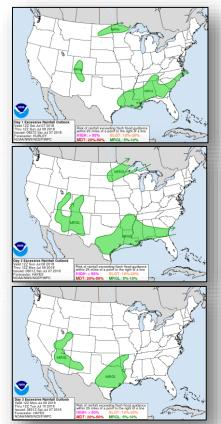




## Precipitation / Excessive Rainfall Forecast







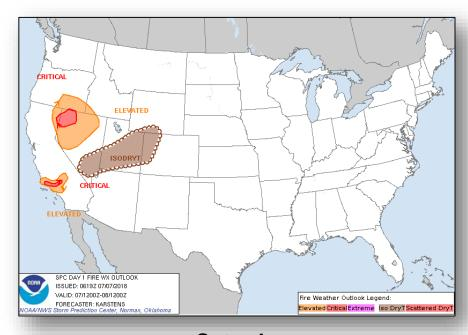
Sat

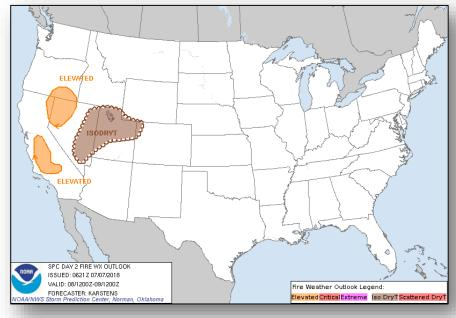
Sun

Mon

## Fire Weather Outlook





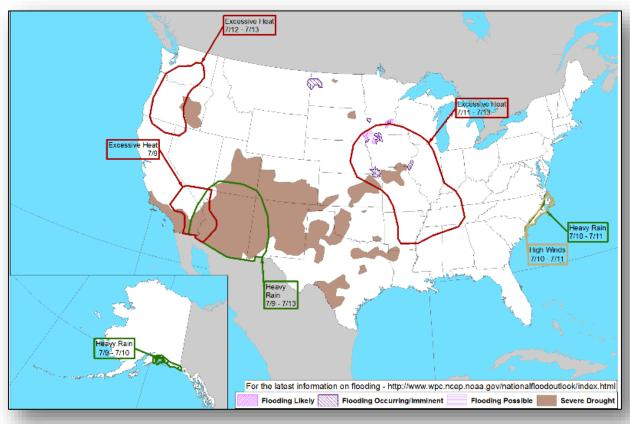


Saturday

Sunday

## Hazards Outlook – July 9-13






## Space Weather



	Space Weather Activity	Geomagnetic Storms	Solar Radiation	Radio Blackouts
Past 24 Hours	None	None	None	None
Next 24 Hours	None	None	None	None

For further information on NOAA Space Weather Scales refer to: http://www.swpc.noaa.gov/noaa-scales-explanation





## Joint Preliminary Damage Assessments



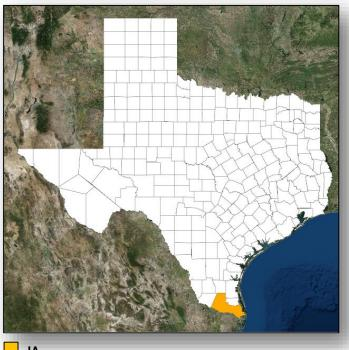
Dogion	State /	Event	IA / PA	Number o	Start – End		
Region Location		Event	IA/PA	Requested	Completed		
	СТ	Tornadoes and Severe Storms	IA	3	3	6/11 – 6/15	
'		May 15, 2018	PA	3	2	6/11 – TBD	

## Declaration Approved

### *FEMA-4377-DR-TX*

- On July 6, 2018 Major Disaster Declaration was approved for the State of Texas
- For severe storms and flooding that occurred on June 19, 2018 and continuing
- Provides:
  - Individual Assistance for 2 counties
  - Hazard Mitigation statewide
- FCO is Jerry S. Thomas





## Disaster Requests and Declarations



Declaration Requests in Proces	Requests APPROVED (since last report)	Requests DENIED (since last report)				
10	IA	PA	НМ	Date Requested	1	0
MA – DR Severe Winter Storm and Snowstorm		Х	Х	June 12, 2018		
Federated States of Micronesia (FSM) – Flooding *Request made pursuant to the Compacts of Free Association, not under Stafford Act.				June 13, 2018		
SD – DR Severe Storms and Flooding		Х	Х	June 14, 2018		
MT – DR Flooding		Х	Х	June 18, 2018		
VT – DR Severe Storm and Flooding		Х	Х	June 21, 2018		
PA – DR Severe Storms, Flooding, and Landslides		Х	Х	June 22, 2018		
LA – DR Severe Storms, Tornadoes, and Straight-line Winds (Appeal)	Х		Х	June 22, 2018		
TX – DR Severe Storms and Flooding	Х		Х	June 26, 2018	Declared July 6, 2018	
WV – DR Severe Winter Storms, Flooding, Landslides, and Mudslides		Х	Х	June 28, 2018		
LA – DR Flooding		Х	Х	June 29, 2018		
AK – DR Flooding		Х	Х	June 28, 2018		

## Disaster Amendments



Amendment	Date Issued	Action
Amendment No. 1 to FEMA-4357-DR-AS	June 28, 2018	Amends cost-sharing arrangements

## Readiness – Deployable Teams and Assets



Resource	Force Strength	Available	Deployed	Other	Cadres with 25% or Less Availability
IM Workforce	11,602 🛕	4,156 🔻 36%	3,945▲	3,501	EHP 7% (28/380); FM 24% (65/269); HM 24% (230/948); OPS 25% (62/253); PA 15% (269/1,822); SAF 6% (3/53); SEC 21% (22/104)
National	East 1:	B-48	4351-DR-AK 4369-DR-AK		4319-DR-KS - Closing Jul 13 4343-DR-WI 4363-DR-IN 4359-DR-WV Field Offices **  4369-DR-KS   Foc. Janet M. Odeshoo   JFO: Indianapolis, IN   JFO: Charleston, WV   Foc. Janet M. Odeshoo   JFO: Indianapolis, IN   JFO: Charleston, WV   Foc. Janet M. Odeshoo   JFO: Indianapolis, IN   JFO: Charleston, WV   JFO: C
IMATs*	East 2:	Charlie	VJFO: Anchorage, A		4375-DR-NE 4360-DR-OH FCO: Steven W. Johnson FCO: Steven W. Johnson FCO: Steven S. Ward DRs: 34
(3 Teams)	West:	B-2		1 Edin	VJFO: Kansas City, MO  VJFO: Chicago, IL  EMs: 1  Deployed Teams
(Deciend	Assigned:	13		OF THE PERSON NAMED IN COLUMN TO PERSON NAME	(Location)
(Regional	Available:	8		-	4355-DR-NH* 4356-DR-VT
IMATs (>6 Teams)	PMC / NMC:	3			4367-DR-ME 4370-DR-NH
(>0 Teams)	Deployed:	2			4371-DR-NH 4372-DR-MA
	Assigned:	28			FCO: James N. Russo JFO: Manchester, NH
US&R	Available:	28			*R-IMAT (IFO)
(≥ 66%)	PMC / NMC:	0			4368-DR-NJ IFO: Colts Neck, NJ IFO: Sits Neck, NJ
	Deployed:	0			4374-DR-MD
	Assigned:	36			4376-DR-MD JFO: TBD
MERS	Available:	35			FCO: Emily Breslin  4346-DR-SC
(≥ 66%)	PMC / NMC:	0			FCO. Robert D. Samaan
	Deployed:	1	4365-		4358-DR-KY 4361-DR-KY
	Assigned:	33	FCO:	lonolulu, HI Dolph A. Diemont	FCO: Manny J. Toro VJFO: Atlanta, GA (R-IV HQ)
FCO	Available:	9 (-3)	,0		4338-DR-GA
(≤ 1 Type I)	PMC / NMC:	1		* 500	4337-DR-FL 4341-DR-STOF
, , , ,	Deployed:	23 (+3)	4366-DR-HI JFO: Honolulu, HI	₹ En	4377-DR-TX   4373-DR-OK   3395-EM-FL   JFO: TBD   JFO: Denton, TX   JFO: Orlando, FL   JFO: Anniston, AL
	Assigned:	14	FCO: Willie G. Nuni R-IX IMAT-1 (JFO)	<u> </u>	FCO: Jerry S. Thomas   FCO: Traci L. Brasher   FCO: Allan L. Jarvis   FCO: Inolmas J. Miccoli
FDRC	Available:	3 (-2)	MERS: Bothell		4336-DR-PR 4339-DR-PR 439-DR-PR
(≥ 3)	PMC / NMC:	2			JFO: Guaynabo, PR FCO: Michael F. Byrne  JFO: St. Croix, USVI FCO: William L. Vogel
,	Deployed:	9 (+2)	As of 3:00 a.	m. EDT July 7, 2018	MERS: Bothell, Denton, Denver, Frederick, Maynard, Thomasville

<sup>\*</sup> B-2 Status: Assemble ≤ 2-hrs, On Site ≤ 18-hrs; B-48 Status: Assemble and deploy ≤ 48hrs; Charlie Status: No team assemble time requirement

## FEMA Readiness – Activation Teams



Status		Activated Team	Activation Level	Activation Times	Reason / Comments
NWC (5 Teams)	Steady State				
NRCC (2 Teams)	Available				
HLT (1 Team)	Activated				
RWC / MOCs (10 Regions)	Activated	Region II	Enhanced Watch	8:00 am -8:00 pm EDT	Hurricane Beryl
RRCCs (10 Regions)	Available				

Backup Regions: VI, VIII, and IV



FEMA's mission is helping people before, during, and after disasters.