The Disaster Center is dedicated to the idea that disaster mitigation is cost effective and individuals pursuing their own interest are the greatest potential force for disaster reduction.

Please consider making a small donation to the Disaster Center



When disaster mitigation is cost effective, we are on the road to bringing disasters to an end.



FEMA

Daily Operations Briefing Wednesday, July 12, 2017 8:30 a.m. EDT

Significant Activity – July 11-12



Significant Events: None

Tropical Activity:

- Atlantic No tropical cyclones expected next 48 hours
- Eastern Pacific Tropical Storm Eugene; Tropical Disturbance Six-E
- Central Pacific No tropical cyclones expected next 48 hours
- Western Pacific No activity affecting U.S. interests

Significant Weather:

- Severe Thunderstorms Central Plains to Great Lakes
- Flash Flooding Possible Central Plains, Upper/Middle Mississippi valleys, and Great Lakes
- Space Weather Past 24 hours: none observed; Next 24 hours: none predicted

Earthquake Activity: No significant activity

Declaration Activity: Major Disaster Declaration Request – Wyoming

Tropical Outlook – Atlantic



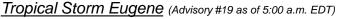




5 Day Outlook

Tropical Outlook – Eastern Pacific

FEMA




- · Located 505 miles SW Punta Eugenia, Mexico
- Expected to become a remnant low today
- Producing life-threatening surf and rip currents in southern
 California through tonight

<u>Tropical Depression Six-E</u> (Advisory #2 as of 5:00 a.m. EDT)

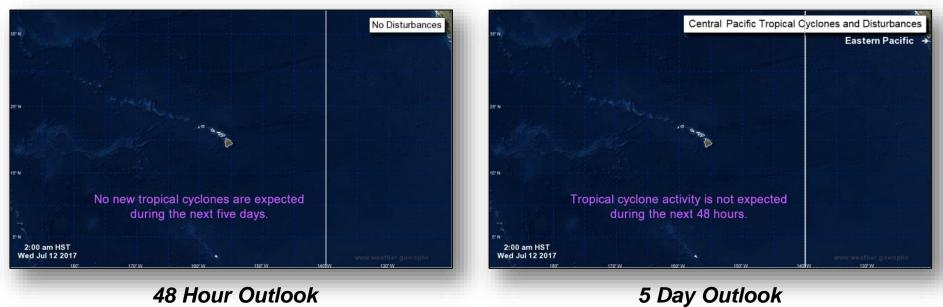
- Located 750 miles S of Baja California, Mexico
- Maximum sustained winds are 35 mph
- Strengthening during next 48 hours; projected to become a tropical storm today

Based on current advisory, there is no threat to U.S. interests



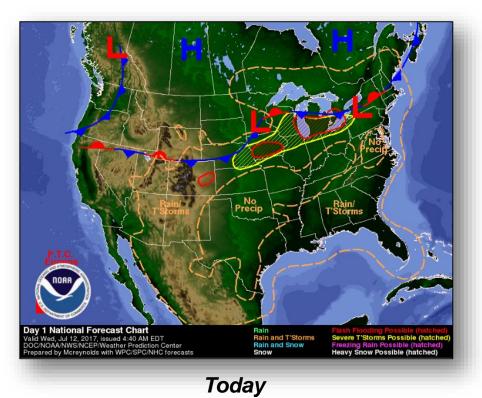
Tropical Outlook – Central Pacific

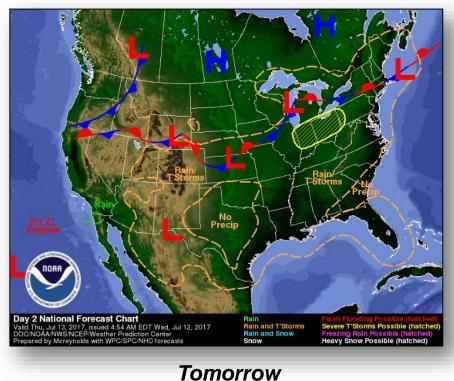




National Weather Forecast

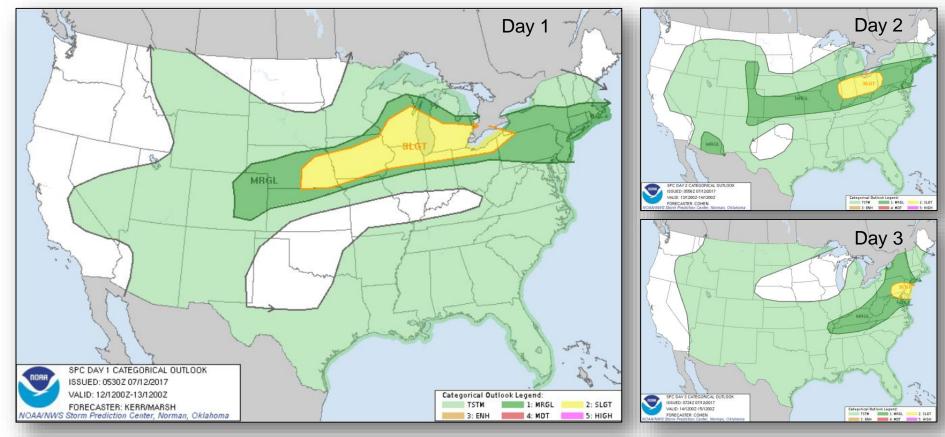






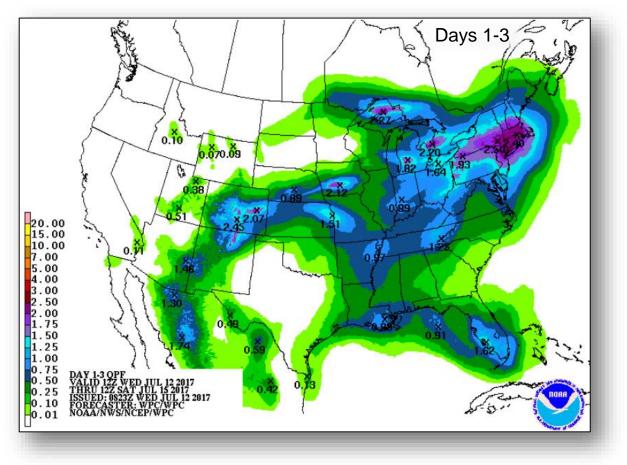
Severe Weather Outlook – Days 1-3

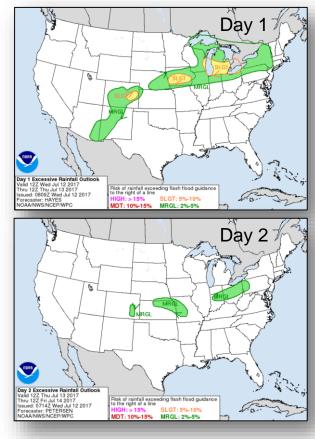




Precipitation Forecast / Flash Flood Risk

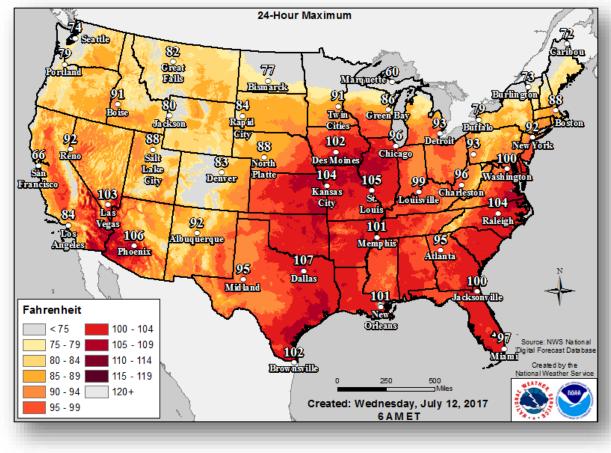






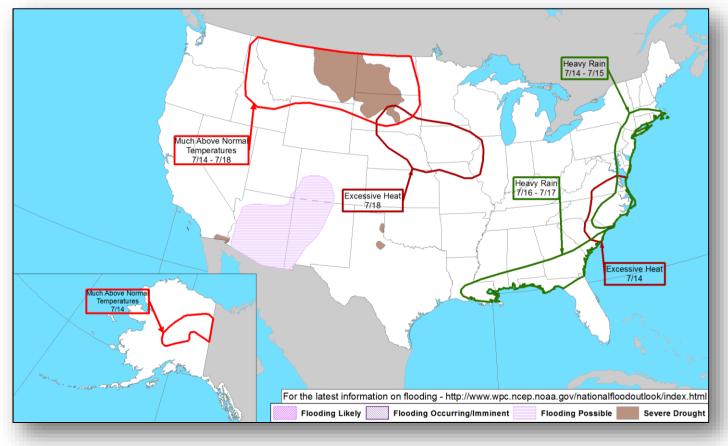
National Heat Index Forecast





Hazards Outlook – July 14-18





Whittier Fire – California



Fire Name	FMAG #/	Acres burned	Percent Contained	Evacuations (Residents)		Fatalities /		
(County)	Approved				Threatened	Damaged	Destroyed	Injuries
Whittier (Santa Barbara)	Not Requested	11,823	48%	Mandatory	262 homes	0	20 (8 homes)	0 / 0

Current Situation

- Fire began July 8, 2017 and is burning 8.5 miles northwest of Santa Barbara (pop. 92k)
- 220kV transmission lines serving Santa Barbara are threatened; potential for rolling blackouts
- Mandatory evacuations: approximately 800 people
- 2 shelters open, 17 occupants (ARC Shelter Count as of 4:30 a.m. EDT)

<u>Response</u>

- CA EOC at Normal Operations
- FEMA Region IX RWC at Steady State
- No request for FEMA assistance



Wildfire Summary



Fire Name	FMAG #	Acres Burned	Percent Contained	Evacuations		Fatalities			
(County)	(Approved Date)			(Residents)	Threatened	Damaged	Destroyed	/ Injuries	
	California (1)								
Wall Fire (Butte)	5189-FM-CA July 9, 2017	5,800	55% (+10%)	Mandatory (4,000 residents)	5,400 homes	10 (3 homes)	91 (43 homes)	0/0	

Joint Preliminary Damage Assessments



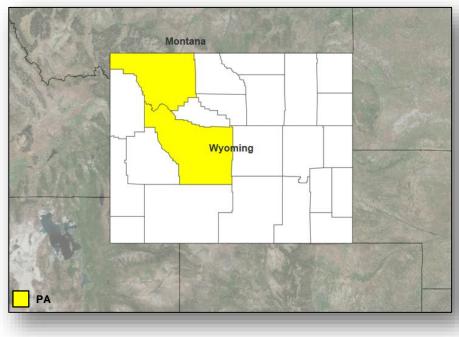
Pagion	State /	Event		Number o	f Counties	Start – End
Region	Location			Requested	Completed	Start – Enu
	New Hampshire	Severe Weather Jun 30 – Jul 1, 2017	IA	0	0	N/A
			PA	1	0	Jul 6 – TBD
	Vermont	Severe Weather Jun 30 – Jul 1, 2017	IA	0	0	N/A
			PA	5	0	Jul 12 – TBD

Declaration Request



<u>Wyoming</u>

- Governor requested a Major Disaster Declaration on July 10, 2017
- For flooding during the period of June 3-28, 2017
- Requesting:
 - Public Assistance for 2 counties
 - Hazard Mitigation statewide



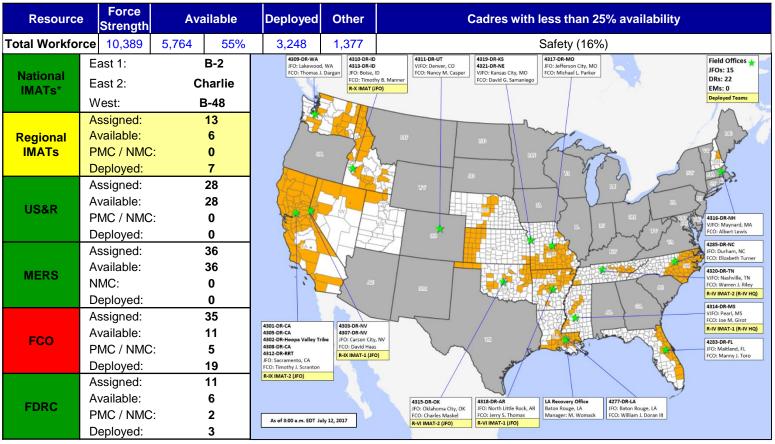
Disaster Requests & Declarations



Declaration Requests in Process	Requests APPROVED (since last report)	Requests DENIED (since last report)	
6	Date Requested	0	0
NY – DR Severe Winter Storm and Snowstorm	May 29, 2017		
ND – DR Flooding	June 5, 2017		
OR – DR (Appeal) Severe Winter Storm	June 9, 2017		
OK – DR Severe Storms, Tornadoes, Straight-line Winds, and Flooding	July 6, 2017		
NY – Expedited DR Flooding	July 10, 2017		
WY – Flooding	July 10, 2017		

Readiness – Deployable Teams and Assets





*B-2 Status: Assemble ≤ 2-hrs, On Site ≤ 18-hrs; B-48 Status: Assemble and deploy ≤ 48hrs; Charlie Status: No team assemble time requirement

FEMA Readiness – Activation Teams



Resource	Status	Total	Status	Activated Team	Activation Level	Activation Times	Reason/Comments
NWC		5	Not Activated				
NRCC		2	Not Activated				NRCS Gold Team – July primary
HLT		1	Activated				
RWCs/MOCs		10	Not Activated				
RRCCs		10	Activated	Region X	Exercise	1:00 – 3:00 p.m. (EDT)	RRCS Training

Back-up Regions (July 10-16): I, VIII, and II





FEMA's mission is to support our citizens and first responders to ensure that as a nation we work together to build, sustain, and improve our capability to prepare for, protect against, respond to, recover from, and mitigate all hazards.