The Disaster Center is dedicated to the idea that disaster mitigation is cost effective and individuals pursuing their own interest are the greatest potential force for disaster reduction.

Please consider making a small donation to the Disaster Center



When disaster mitigation is cost effective, we are on the road to bringing disasters to an end.



# **FEMA**

# **Daily Operations Briefing**

Monday, July 16, 2018

8:30 a.m. EDT

# Significant Activity – July 13-16



### Significant Events: None

#### **Tropical Activity:**

- Atlantic Post-Tropical Cyclone Beryl FINAL
- Eastern Pacific Disturbance 1 High (80%) crossing into Central Pacific basin, Disturbance 2 Low (30%)
- Central Pacific Disturbance 1 High (80%) moving from Eastern Pacific basin
- Western Pacific No activity affecting U.S. interests

#### Significant Weather:

- Severe thunderstorms possible Northern Rockies to Central Plains
- Flash flooding possible Southwest to Central Rockies
- Isolated dry thunderstorms OR, NV, UT & ID
- Red Flag Warnings NV

#### **Declaration Activity:**

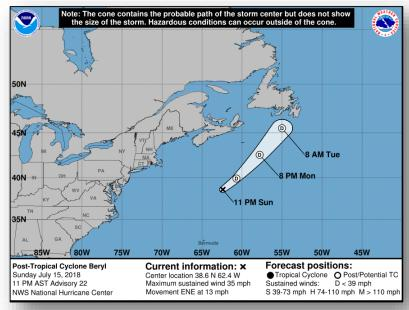
- Amendment No. 3 to FEMA-4341-DR-STOF
- Amendment No. 2 to FEMA-4366-DR-HI
- Amendment No. 1 to FEMA-4368-DR-NJ

## Tropical Outlook – Atlantic



- Located 420 miles S of Halifax, Nova Scotia
- Moving ENE at 13 mph
- Maximum sustained winds 35 mph
- Forecast to dissipate on Tuesday





# Tropical Outlook – Eastern Pacific

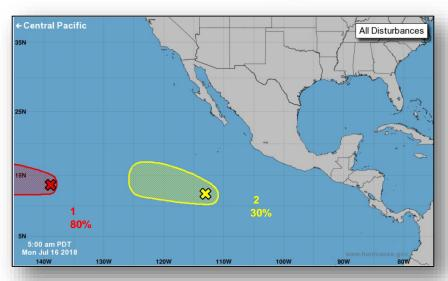


#### <u>Disturbance 1</u> (as of 5:00 a.m. EDT)

- Located 1,150 miles ESE of the Big Island of Hawaii
- Moving W and expected to cross into Central Pacific basin later today
- Conditions expected to be conducive for development of tropical depression next day or so before upper level winds become less conducive by mid-week
- Formation chance through 48 hours: High (80%)
- Formation chance through 5 days: High (80%)

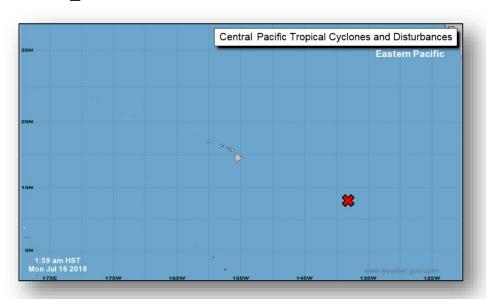
#### Disturbance 2 (as of 5:00 a.m. EDT)

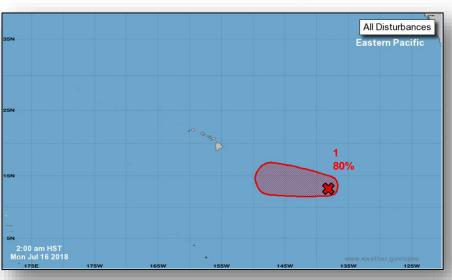
- Located several hundred miles SSW of the southern tip of Baja California Peninsula
- · Moving W to WNW
- Some additional development is possible during the next day or so
- Formation chance through 48 hours: Low (30%)
- Formation chance through 5 days: Low (30%)



# Tropical Outlook – Central Pacific





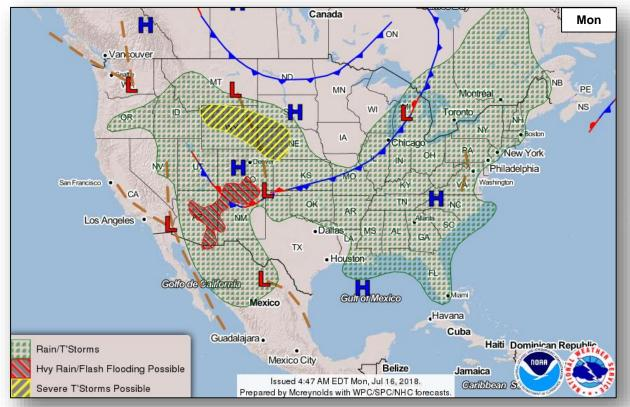


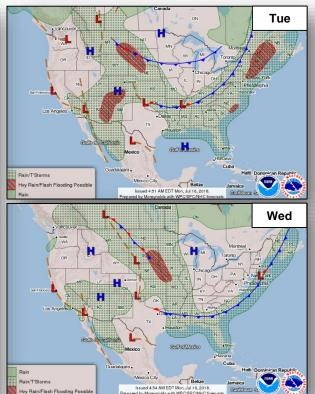
48 Hour Outlook

5 Day Outlook

### National Weather Forecast

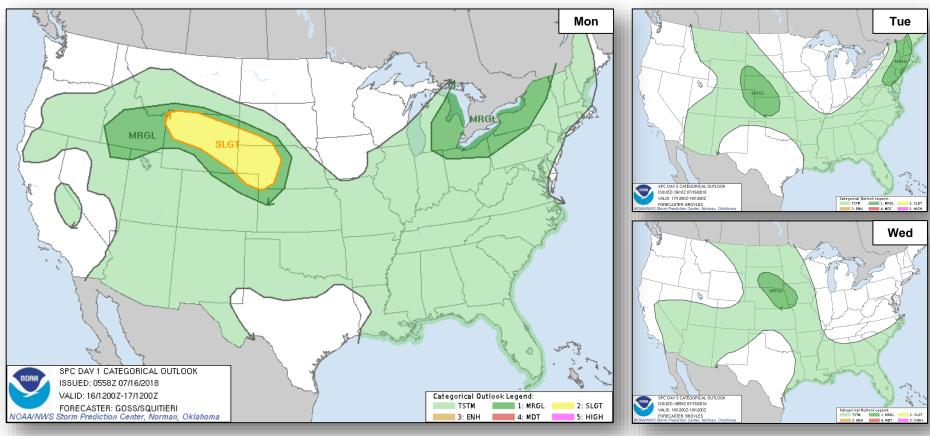






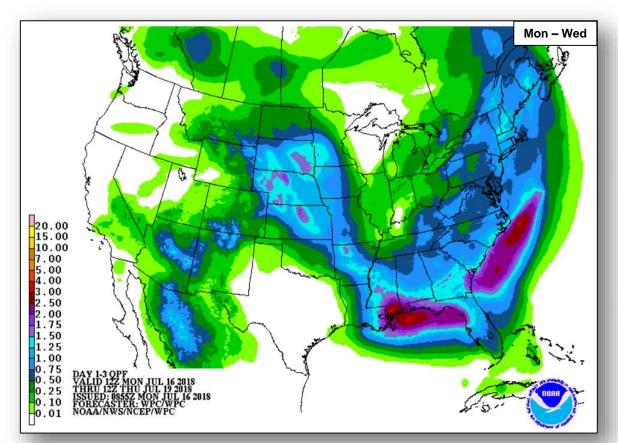
### Severe Weather Outlook

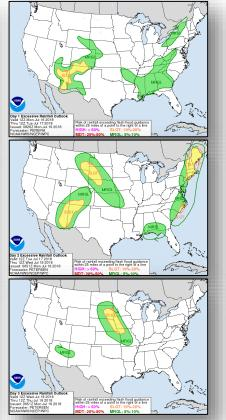




# Precipitation / Excessive Rainfall Forecast







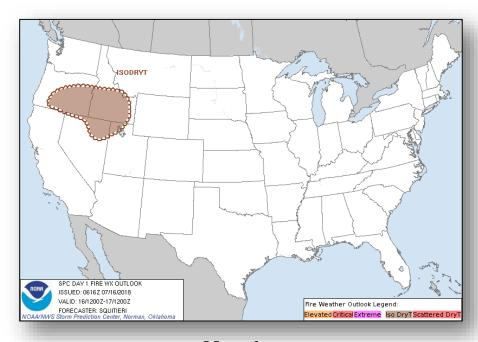
Mon

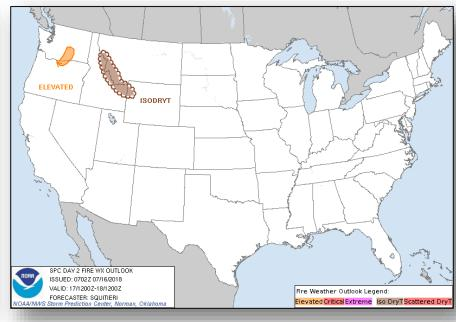
Tue

Wed

### Fire Weather Outlook



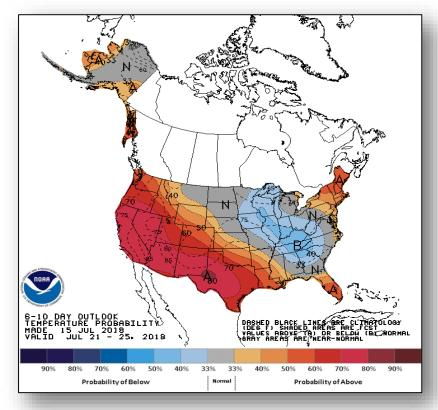




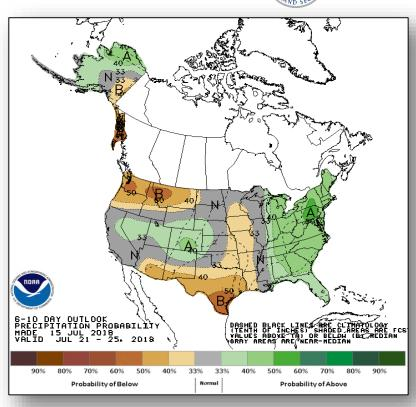
Monday Tuesday

# Long Range Outlooks – July 21-25





Temperature Probability




Precipitation Probability


# Space Weather



	Space Weather Activity	Geomagnetic Storms	Solar Radiation	Radio Blackouts
Past 24 Hours	None	None	None	None
Next 24 Hours	None	None	None	None

For further information on NOAA Space Weather Scales refer to: http://www.swpc.noaa.gov/noaa-scales-explanation





# Disaster Requests and Declarations



Declaration Requests in Proces	Requests APPROVED (since last report)	Requests DENIED (since last report)				
9	IA	PA	нм	Date Requested	0	0
MA – DR Severe Winter Storm and Snowstorm		Х	Х	June 12, 2018		
Federated States of Micronesia (FSM) – Flooding *Request made pursuant to the Compacts of Free Association, not under Stafford Act.				June 13, 2018		
SD – DR Severe Storms and Flooding		Х	х	June 14, 2018		
MT – DR Flooding		Х	Х	June 18, 2018		
VT – DR Severe Storm and Flooding		Х	Х	June 21, 2018		
LA – DR Flooding		Х	Х	June 29, 2018		
AK – DR Flooding		Х	Х	June 28, 2018		
CT – DR Severe Storms, Tornadoes, and Straight-line Winds	Х	Х	Х	July 9, 2018		
MI – DR Severe Storms, Flooding, Landslides, and Mudslides	Х	Х	Х	July 9, 2018		

# Joint Preliminary Damage Assessments



Region State / Location		Front		Number of Counties		Ctout Fuel
		Event	IA / PA	Requested	Completed	Start – End
	MAN	Flooding	IA	0	0	N/A
V	MN	June 15 – July 8, 2018		30 & 2 Tribes*	0	7/19 – TBD
V	WI	Flooding June 6-19, 2018	IA	0	0	N/A
	VVI		PA	7	0	7/16 – TBD
VII	IA	Severe Weather	IA	0	0	N/A
VII	IA	June 6 – July 2, 2018	PA	31	0	7/17 – TBD
x w	١٨/ ٨	Flooding	IA	0	0	N/A
	VVA	May 5-22, 2018	PA	1 Tribe**	0	7/18 – TBD

<sup>\*</sup>Red Lake Nation and White Earth Nation

<sup>\*\*</sup>Confederated Tribes of the Colville Reservation

### Disaster Amendments



Amendment	Date Issued	Action
Amendment No. 3 to FEMA-4341-DR-STOF	July 12, 2018	Amends cost sharing arrangements
Amendment No. 2 to FEMA-4366-DR-HI	July 13, 2018	Changes the FCO to Benigno Bern Ruiz
Amendment No. 1 to FEMA-4368-DR-NJ	July 13, 2018	Adds 1 county for Public Assistance

# Readiness – Deployable Teams and Assets



Resource	Force Strength	Available	Deployed	Other	Cadres with 25% or Less Availability
IM Workforce	11,631 🔻	4,053 🛕 35%	4,182 ▼		EHP 8% (32/383); ER 24% (8/33); HM 24% (225/957); PA 16% (296/1,822); SAF 21% (11/53); SEC 18% (19/104)
National IMATs* (3 Teams)	East 1: East 2: West:	B-48 Charlie B-2	4351-DR-AK 4369-DR-AK VJFO: Anchorage, A FCO: Thomas J. Dan		4347-DR-KS   4343-DR-WI   4359-DR-WI   Field Offices ★ JFO: Janet M. Odeshoo   4360-DR-OH   4379-DR-WV   JFO: Charleston, WV   4378-DR-WV   4378-DR-WV   JFO: T8D   DRs: 35   A350-DR-IN   FCO: Steven W. JFO: T8D   DRs: 35   EMS: 1   Deployed Teams   DRS: 1
Regional IMATs (4 - 6 Teams)	Assigned: Available: PMC / NMC: Deployed:	13 5 4 4	***		4354-DR-ME* 4355-DR-MI* 4356-DR-VIT 4366-DR-VIT 4370-DR-NH 4371-DR-NH 4371-DR-NH
<b>US&amp;R</b> (≥ 66%)	Assigned: Available: PMC / NMC: Deployed:	28 28 0 0			FCC: James N. Russo JFC: Manchester, NH *R.I IMAT (JFC) 4368-DR-NJ JFC: Colts Neck, NJ FCC: Lai Sun Yee 4374-DR-MD
<b>MERS</b> (≥ 66%)	Assigned: Available: PMC / NMC: Deployed:	36 35 0 1		365-DR-HI	1976-0R-MD JPO-TBD JPO
<b>FCO</b> (≤ 1 Type I)	Assigned: Available: PMC / NMC: Deployed:	33 8 1 24		FO: Honolulu, HI CO: Dolph A. Diemo	4373-DR-OK VIFO: Denton, TX IFO: Austin, TX IFO: Jerry S. Thomas  FCC: Manny J. Toro VJFO: Atlanta, GA (R-IV MQ)  4338-DR-GA - Closing Jul 20 JFO: Atlanta, GA (DC Atlanta) FCO: Thomas J. McCool  4362-DR-AL JFO: Anniston, AL FCO: Jerry S. Thomas
<b>FDRC</b> (≥ 3)	Assigned: Available: PMC / NMC: Deployed:	14 4 1 9	As of 3:00 a.m	n. EDT July 16, 2018	R-VI IMAT-1 (Austin, TX) MERS: Denton (McAllen)  4336-DR-PR 4336-DR-PR 4336-DR-PR JFO: Guaynabo, PR FCO: Michael F. Byrne MERS: Bothell, Denton, Denver, Frederick, Maynard, Thomasville  4336-DR-PR 436-DR-PR 436-DR-PR 4376-DR-PR 437

<sup>\*</sup> B-2 Status: Assemble ≤ 2-hrs, On Site ≤ 18-hrs; B-48 Status: Assemble and deploy ≤ 48hrs; Charlie Status: No team assemble time requirement

### FEMA Readiness – Activation Teams



Sta	itus	Activated Team	Activation Level	Activation Times	Reason / Comments
NWC (5 Teams)	Steady State				
NRCC (2 Teams)	Available				
HLT (1 Team)	Activated				
RWC / MOCs (10 Regions)	Steady State				
RRCCs (10 Regions)	Available				

Backup Regions: VIII, IV, and V



FEMA's mission is helping people before, during, and after disasters.