The Disaster Center is dedicated to the idea that disaster mitigation is cost effective and individuals pursuing their own interest are the greatest potential force for disaster reduction.

Please consider making a small donation to the Disaster Center



When disaster mitigation is cost effective, we are on the road to bringing disasters to an end.



# **FEMA**

## **Daily Operations Briefing**

**Tuesday, July 25, 2017** 

8:30 a.m. EDT

### Significant Activity – July 24-25



Significant Events: None

#### **Tropical Activity:**

- Atlantic No tropical cyclones expected next 48 hours
- Eastern Pacific Tropical Storm Greg; Hurricane Hilary; Hurricane Irwin
- Central Pacific No activity affecting U.S. interests
- Western Pacific No activity affecting U.S. interests

#### **Significant Weather:**

- Severe thunderstorms Northern Plains to Great Lakes
- Flash flooding possible Central Great Basin/Southwest to Central Rockies and Northern Plains to Upper Mississippi Valley
- Significant river flooding IA and IL
- Isolated dry thunderstorms CA, OR, NV, ID, ND, and WY
- Space weather:
  - Past 24 hours: None observed
  - Next 24 hours: None predicted

**Earthquake Activity:** No significant activity affecting U.S. interests

#### **Declaration Activity:**

FMAG Declared: Preacher Fire, NV

#### Preacher Fire – NV



Fire Name	FMAG#/	Acres	Percent	Evacuations		Fatalities /		
(County)	Approved	burned	Contained	(Residents)	Threatened	Damaged	Destroyed	Injuries
Preacher (Douglas)	5193-FM-NV July 25, 2017	3,130	10%	Voluntary	535 homes	0	0	0/0

#### **Current Situation**

- Fire began July 24, 2017 burning in around community of Gardnerville, NV (pop. 1,350) in Douglas County
- Voluntary evacuations for 1,350 people
- Threatening power substation and watershed for Washoe Tribe

#### Response

- NV EOC at Partial Activation (for flooding)
- Region IX RWC remains at Steady State



#### Tropical Outlook – Atlantic







48 Hour Outlook

5 Day Outlook

#### Tropical Outlook – Eastern Pacific



Based on current advisories and forecasts, none of the storms below threaten U.S. interests

#### <u>Tropical Storm Greq</u> (Advisory #32 as of 5:00 a.m. EDT)

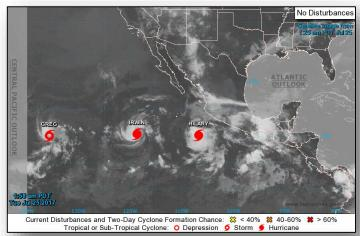
- Located 1,345 miles E of the south point of Hawaii
- Moving WNW at 9 mph; maximum sustained winds 45 mph

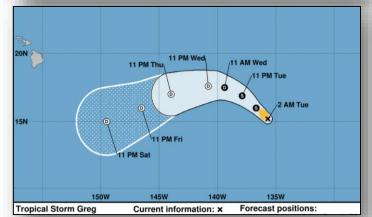
#### Hurricane Irwin (CAT 1) (Advisory #12 as of 5:00 a.m. EDT)

- Located 770 miles SW of Baja California, Mexico
- Moving WNW at 5 mph; maximum sustained winds 75 mph
- Little change in strength expected today

#### Hurricane Hilary (CAT 1) (Advisory #16 as of 5:00 a.m. EDT)

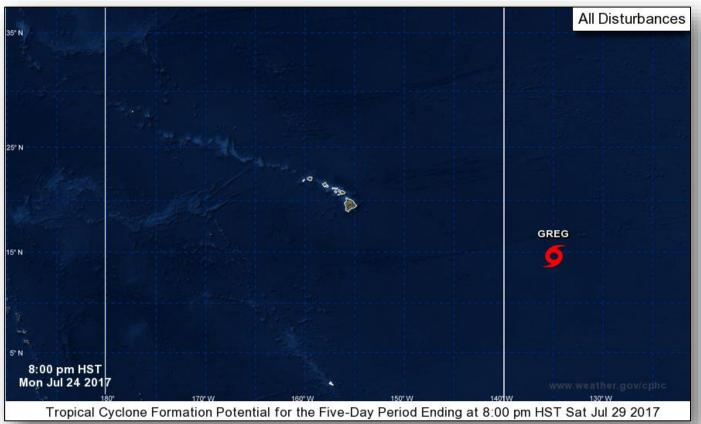
- Located 360 miles S of Cabo Corriethes, Mexico
- Moving WNW at 10 mph; maximum sustained winds 105 mph
- Continue strengthening during next 48 hours; Major hurricane today





#### Tropical Outlook – Central Pacific

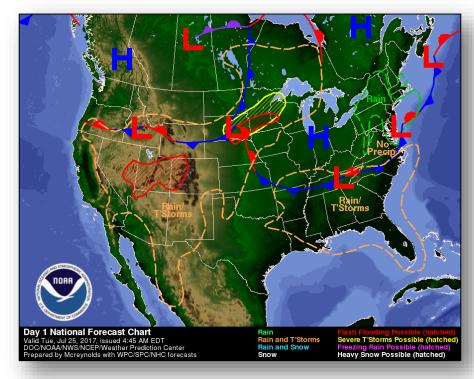


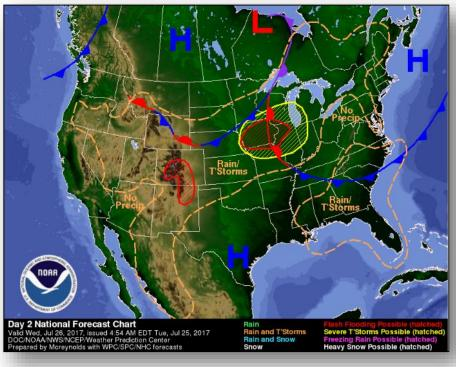


5 Day Outlook

#### National Weather Forecast



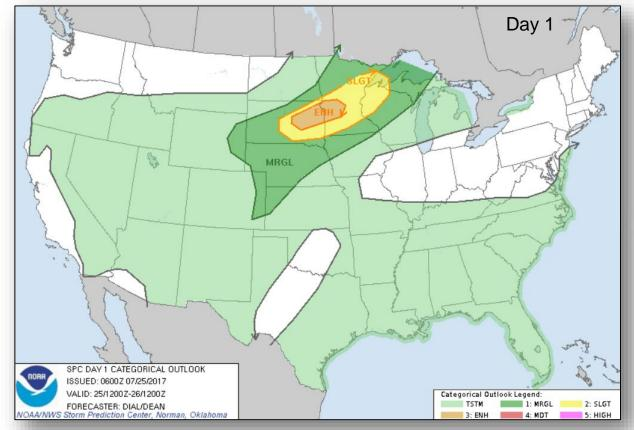


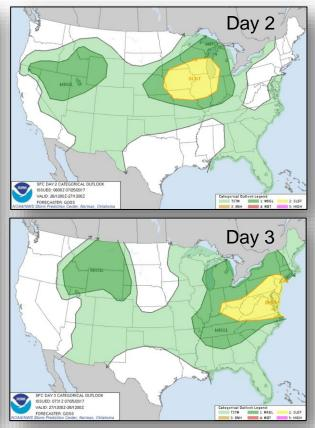


Today Tomorrow

### Severe Weather Outlook – Days 1-3

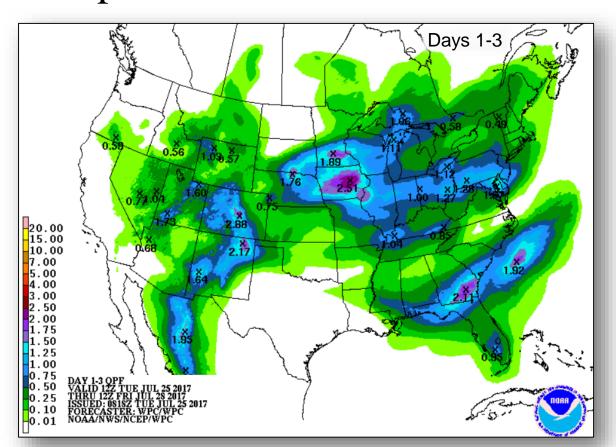


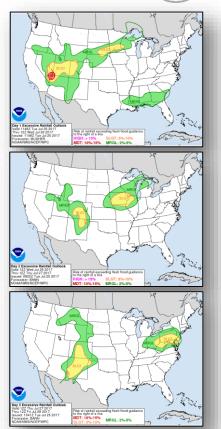




### Precipitation Forecast / Flash Flood Risk







Day 1

Day 2

Day 3

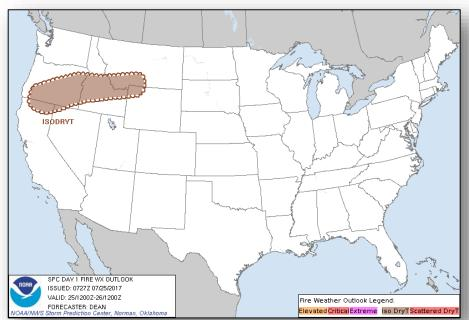
### Major River Flooding – Mid-Mississippi Valley

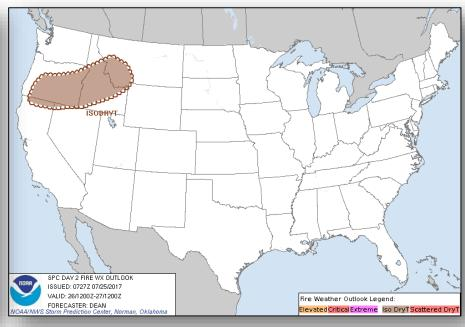




#### Fire Weather Outlook



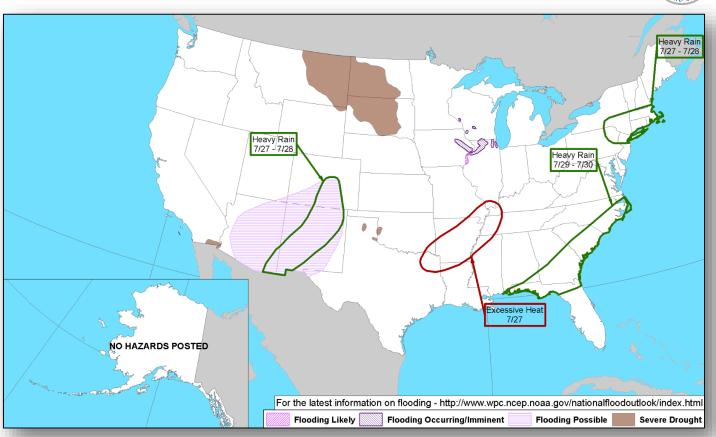




Today Tomorrow

### Hazards Outlook – July 27-31



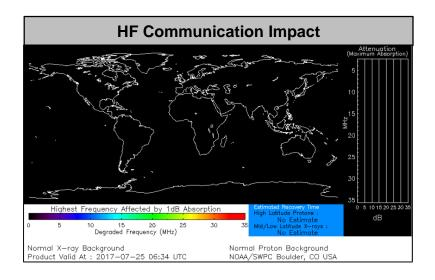



### Space Weather



	Space Weather Activity	Geomagnetic Storms	Solar Radiation	Radio Blackouts
Past 24 Hours	None	None	None	None
Next 24 Hours	None	None	None	None

For further information on NOAA Space Weather Scales refer to <a href="http://www.swpc.noaa.gov/noaa-scales-explanation">http://www.swpc.noaa.gov/noaa-scales-explanation</a>





### Wildfire Summary



Fire Name	FMAG#	Acres	Percent	Evacuations		Fatalities			
(County)	(Approved Date)	Burned	Contained	(Residents)	Threatened	Damaged	Destroyed	/ Injuries	
California (1)									
Detwiler (FINAL) (Mariposa)	5192-FM-CA July 17, 2017	78,900 (+2,650)	60% (+15)	Mandatory & Advisory	1,500 homes	21 (13 homes)	131 (63 homes)	0/0	

### Joint Preliminary Damage Assessments



	Decien	State /	Frant	IA/PA	Number o	f Counties	Stort End	
	Region	Location	Event		Requested	Completed	Start – End	
	ı	Varmont	Severe Weather	IA	0	0	N/A	
		Vermont	Jun 30 – Jul 1, 2017	PA	8	7	Jul 12 – TBD	

### Disaster Requests & Declarations



Declaration Requests in Process	Requests APPROVED (since last report)	Requests DENIED (since last report)	
8	Date Requested	0	0
OR – DR (Appeal) Severe Winter Storm	June 9, 2017		
OK – DR Severe Storms, Tornadoes, Straight-line Winds, and Flooding	July 6, 2017		
NY – DR (Expedited) DR Flooding	July 6, 2017		
WY – DR Flooding	July 10, 2017		
NE – DR Severe Storms, Tornadoes, and Straight-line Winds	July 13, 2017		
ID – DR Flooding, Landslides, and Mudslides	July 19, 2017		
ID – DR Flooding	July 20, 2017		
MI – DR Severe Storms and Flooding	July 21, 2017		

### Readiness – Deployable Teams and Assets



Resour	се	Force Strength	Ava	ilable	Deployed	Other	Cadres with less than 25% availability
Total Workf	Total Workforce 1		5,916	56%	56% 3,108		Security (6%)
National IMATs*	East 1		B-2 Charlie				331-DR-UT   331-DR-NE   3321-DR-NE   3321-DR-NE   3323-DR-ND   4323-DR-ND   4323
IMAIS	West:		B-48				//FO: Denver, CO CO: Thomas J. McCool Deployed Teams
Regional IMATs	Assign Availa PMC / Deplo	ible: / NMC:	13 3 1 9	4309-DR-WA JFO: Lakewood, V FCO: Thomas J. D  4310-DR-ID 4313-DR-ID JFO: Boise, ID FCO: Timothy B. N	argan		4322-DR-NY IFO: Albany, NY FCO: Seamus K. Leary R-II IMAT  4316-DR-NH VJFO: Maynard, MA
US&R	Assigr Availa	ned: able: / NMC:	28 28 0 0	4303-DR-NV* 4307-DR-NV JFO: Carson City, FCO: David Haas *R-IX IMAT-1 (JFI) 4301-DR-CA	NV		FCO: Albert Lewis  Flood Support Geneva, IL R-V.INO  2017 BSA Jamboree Summit Bechtel Reserve, WV R-III IMAT
MERS	Assign Availa NMC: Deplo	ned: lble:	36 36 0	4305-DR-CA 4302-DR-Hoopa \ 4308-DR-CA* 4312-DR-RRT JFO: Sacramento, FCO: Timothy J. S *R-IX IMAT-2 (JF6	CA cranton	CA	4285-DR-NC JPO: Durham, NC FCO: Elizabeth Turner
FCO	Assigr Availa	ned: able: / NMC:	35 9 6 20				4230-DR-TN VJFO: Nashville, TN VFO: Warren J. Riley R-IV IMAT-2 (TN EOC)  4283-DR-FL I/FO: Maitland, FL FCO: Manny J. Toro
FDRC	Assigr Availa	ned: lble: / NMC:	11 6 2 3	As of 3:00 a.m.	EDT July 25, 2017		4315-DR-OK JFO: Oklahoma City, OK FCO: Charles Maskel R-VI IMAT-2 (JFO)  R-VI IMAT-1 (JFO)  4318-DR-AR JFO: Baton Rouge, LA JFO: Baton Rouge, LA JFO: Baton Rouge, LA JFO: Dean, III LA Recovery Office Baton Rouge, LA Manager: M. Womack

<sup>\*</sup>B-2 Status: Assemble < 2-hrs, On Site < 18-hrs; B-48 Status: Assemble and deploy < 48hrs; Charlie Status: No team assemble time requirement

#### FEMA Readiness – Activation Teams



Resource	Status	Total	Status	Activated Team	Activation Level	Activation Times	Reason/Comments
NWC		5	Not Activated				
NRCC		2	Not Activated				NRCS Gold Team – July primary
HLT		1	Activated				Hurricane Season
RWCs/MOCs		10	Not Activated				
RRCCs		10	Not Activated				

Back-up Regions (July 24-31): I, V, and VII



FEMA's mission is to support our citizens and first responders to ensure that as a nation we work together to build, sustain, and improve our capability to prepare for, protect against, respond to, recover from, and mitigate all hazards.