The Disaster Center is dedicated to the idea that disaster mitigation is cost effective and individuals pursuing their own interest are the greatest potential force for disaster reduction.

Please consider making a small donation to the Disaster Center



When disaster mitigation is cost effective, we are on the road to bringing disasters to an end.



FEMA

Daily Operations Briefing

Saturday, August 4, 2018 8:30 a.m. EDT

Significant Activity – Aug 3-4



Significant Events: Wildfires

Tropical Activity:

- Atlantic Disturbance 1 Low (20%)
- Eastern Pacific Hurricane Hector (CAT 3); Disturbance 1 High (90%); Disturbance 2 High (90%); Disturbance 3 Low (40%)
- Central Pacific Hurricane Hector may move into Central Pacific area of responsibility late Sunday
- Western Pacific No activity affecting U.S. interests

Significant Weather:

- Severe thunderstorms possible Northern Plains and Upper Mississippi Valley
- Flash flooding possible Northeast
- Elevated/critical fire weather and isolated dry thunderstorms— CA, NV, OR, ID, UT, CO and WY
- Red Flag Warnings CA, NV & UT

Declaration Activity: None

Carr Fire – Shasta and Trinity counties, CA



<u>Current Situation:</u> Acres burned: 134k (+7k); Containment: 39% (+2%)

Impacts:

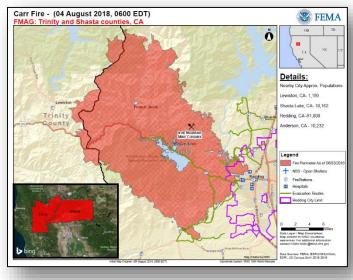
- Structures / Homes:
 - o Threatened: 1,324 homes, 22 multiple residences, 12 commercial properties
 - Damaged: 188 homes, 2 mixed commercial/residential, 23 commercial, 58 minor structures (-13)
 - Destroyed: 1,070 (+10) homes, 21 commercial, 492 minor structures (+20)
- Minimal customers without power in Shasta County
- No immediate threats to power quality/generation, or dam operations

Health and Medical:

- Fatalities / Injuries: 6 confirmed / 1
- All 6 general acute care facilities are operational
- 2 of 16 intermediate care facilities remain non-operational
- 217 patients remain evacuated, primarily from skilled nursing facilities

Food, Water and Sheltering:

- Shelters / Occupants: 4 open / 152 occupants (ARC Midnight Shelter Count as of 7:30 am EDT)
- Evacuations: Mandatory evacuations in effect for about 22k (-2k) people (Lake Redding Estates residents allowed to return home)
- Surface water treatment plants remain threatened
- Staging Area established at Redding Municipal Airport
 - o ISB Team and cache deployed
 - Commodities prepositioned: Cots, blankets, meals, and water



Carr Fire – Shasta and Trinity counties, CA



Response

State / Local Response

- CA EOC at Full Activation
- Governor declared a State of Emergency for six counties

FEMA Response

- Emergency Declaration FEMA-3398-EM-CA approved July 28, 2018
- FMAG FEMA-5259-FM-CA approved July 23, 2018; Trinity County was added on August 2, 2018
- National Watch Center continues to monitor and report as warranted
- Region IX:
 - RWC at Steady State, continues to monitor
 - LNOs deployed to CA EOC and Shasta County EOC
 - IMAT-2 deployed to CA EOC (supported by ESFs 1, 3, 4, 6, 7, 12, & DCO; ESF-8 demobilized on August 2)

Wildfire Summary



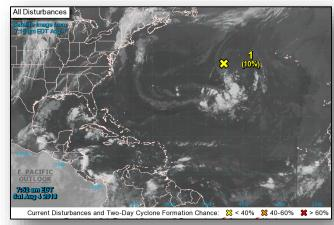
Fire Name	FMAG	Acres	Percent	Evacuations		Fatalities /			
(County)	Number	Burned	Contained	(Residents)	Threatened	Damaged	Destroyed	Injuries	
	California (1)								
Mendocino Fire Complex (Mendocino & Lake)	5262-FM-CA	157,450 (+32,282)	30% (-9)	Mandatory	9,200 (+1,000) (9,000 homes)	19 (+7) (10 homes)	88 (+55) (41 homes)	0/0	
Oregon (1)									
South Valley (Wasco)	5265-FM-OR	21,675 (+1,675)	25% (+25)	Mandatory & Voluntary	172 (-47) (all homes)	0	14 (+14) (4 homes)	0/0	

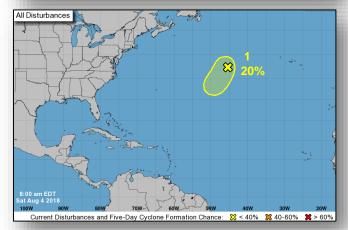
Tropical Outlook – Atlantic

Disturbance 1 (as of 8:00 a.m. EDT)

- Located 800 miles WSW of the Azores
- Moving SW at 10 mph
- Formation chance through 48 hours: Low (10%)
- Formation chance through 5 days: Low (20%)





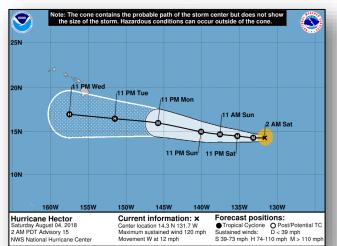


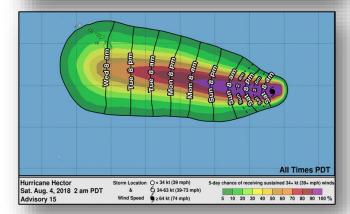
Tropical Outlook – Eastern Pacific



Hurricane Hector (Advisory #15 as of 5:00 a.m. EDT) (CAT 3)

- Located 1,590 miles E of Hilo, HI Expected to reach the Central Pacific basin early Monday
- Moving W at 12 mph; Maximum sustained winds 120 mph
- Expected to remain at or near major hurricane intensity through early next week
- Hurricane-force winds extend 15 miles; tropical storm force winds extend 80 miles
- No coastal watches or warnings in effect
- 2 FEMA ISB teams deploying to HI (ETA: Aug 5)





Tropical Outlook – Eastern Pacific



Disturbance 1 (as of 8:00 a.m. EDT)

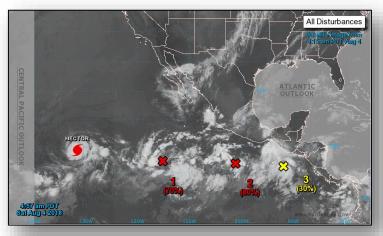
- Located 825 miles SSW of the southern tip of Baja California peninsula
- Tropical depression likely to form by early next week
- Formation chance through 48 hours: High (70%)
- Formation chance through 5 days: High (90%)

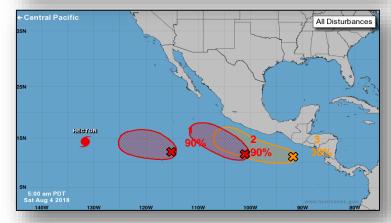
Disturbance 2 (as of 8:00 a.m. EDT)

- Centered several hundred miles S of Acapulco
- Tropical depression or tropical storm is expected to form within the next few days
- Formation chance through 48 hours: High (80%)
- Formation chance through 5 days: High (90%)

Disturbance 3 (as of 8:00 a.m. EDT)

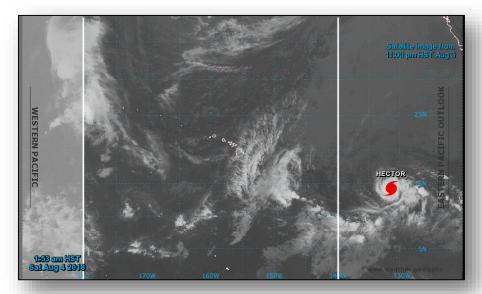
- Located SSW of coast of Guatemala
- Potential to become a tropical depression early next week
- Formation chance through 48 hours: Low (30%)
- Formation chance through 5 days: Medium (40%)

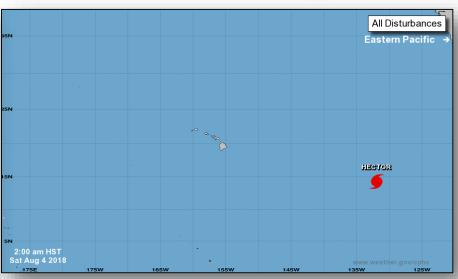




Tropical Outlook – Central Pacific





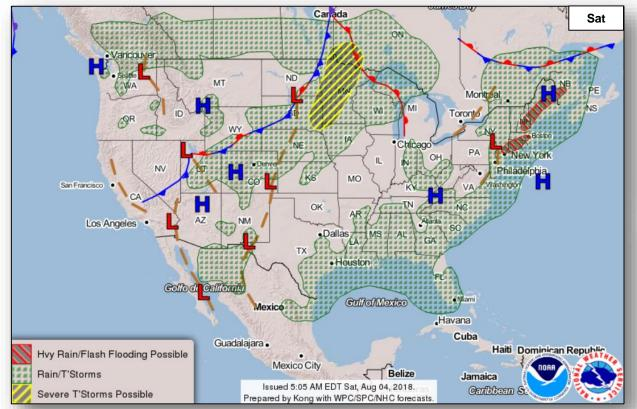


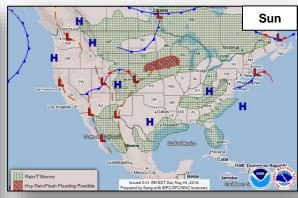
48 Hour Outlook

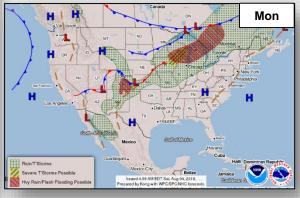
5 Day Outlook

National Weather Forecast



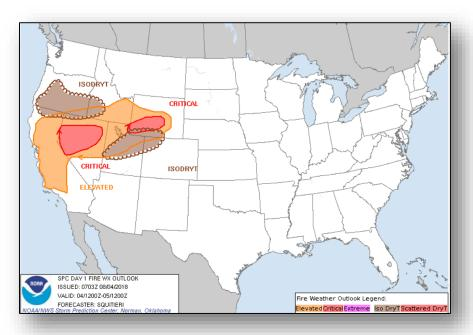


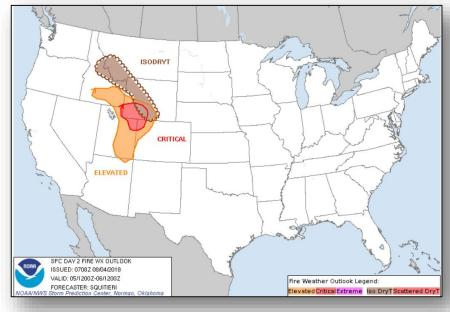




Fire Weather Outlook







Saturday

Sunday

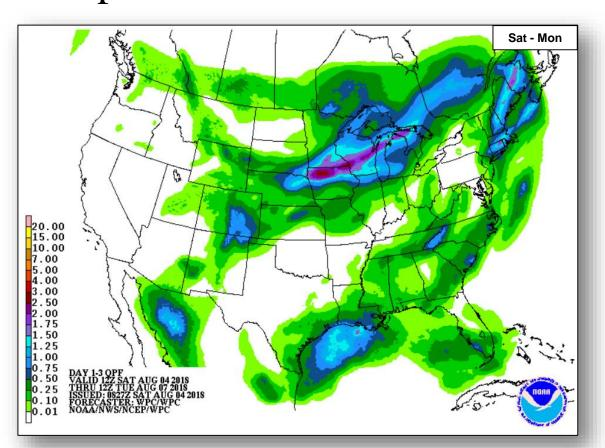
Precipitation / Excessive Rainfall Forecast

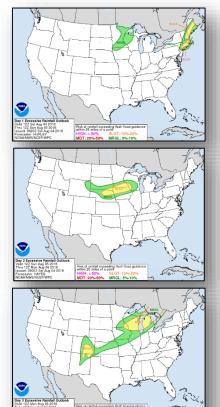


Sat

Sun

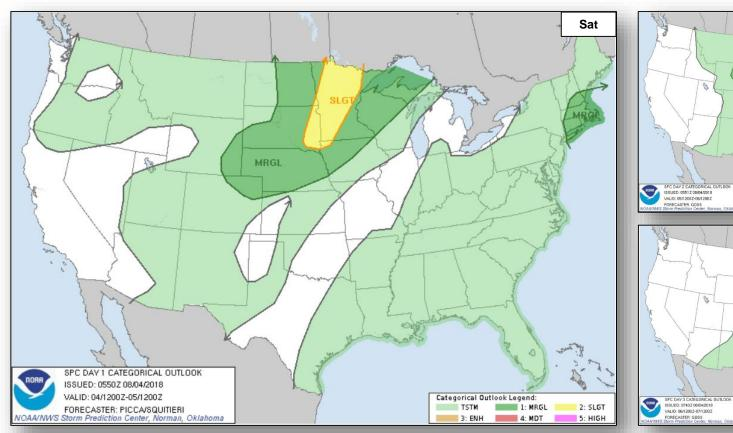
Mon

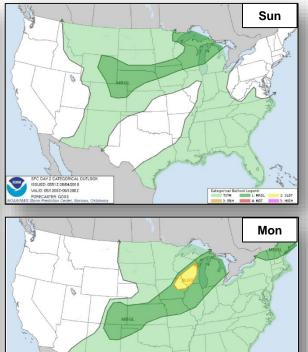




Severe Weather Outlook

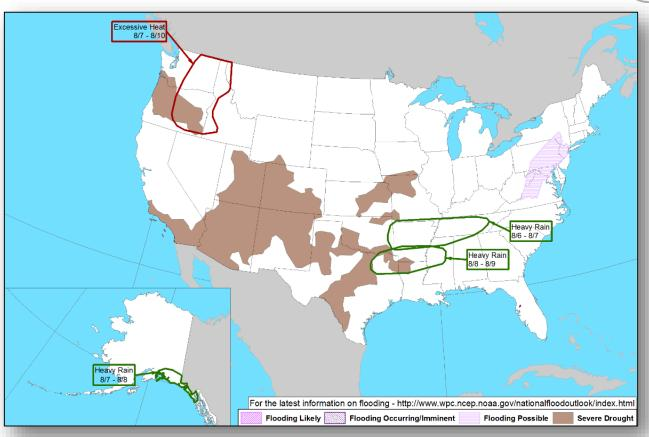






Hazards Outlook – Aug 6-10







Space Weather



	Space Weather Activity	Geomagnetic Storms	Solar Radiation	Radio Blackouts
Past 24 Hours	None	None	None	None
Next 24 Hours	None	None	None	None

For further information on NOAA Space Weather Scales refer to: http://www.swpc.noaa.gov/noaa-scales-explanation





Joint Preliminary Damage Assessments



Dogion	State /	Event	10 / D0	Number o	f Counties	Start – End	
Region	Location	Event	IA / PA	Requested	Completed	Start - Ellu	
.,,	NANI	Flooding		0	0	N/A	
V	MN	June 15 – July 8, 2018	PA	28 & 3 Tribes*	28 & 3 Tribes	7/19 – 8/3	
VI	NM	Flooding	IA	3 (-1)	1 (-1)	7/31 – TBD	
VI	INIVI	July 5, 2018 and continuing	PA	0	0	N/A	
\/II	IA	Tornado	IA	0	0	N/A	
VII	IA	July 19, 2018	PA	5	0	8/7 – TBD	
IX	CA	Wildfires	IA	1	0	8/1 – TBD	
	CA	July 23, 2018 and continuing	PA	1	0	8/1 – TBD	

Disaster Requests & Declarations



Declaration Requests in Pro	Requests APPROVED (since last report)	Requests DENIED (since last report)				
8	IA	PA	нм	Date Requested	0	0
SD – DR Severe Storms and Flooding		Х	Х	June 14, 2018		
MT – DR Flooding		Х	Х	June 18, 2018		
LA – DR Flooding		Х	Х	June 29, 2018		
AK – DR Flooding		Х	Х	June 28, 2018		
CT – DR Severe Storm, Tornado, and Straight-line Winds	Х	Х	Х	July 9, 2018		
WI – DR Severe Storms, Straight-line Winds, and Flooding		Х	Х	July 20, 2018		
NC – DR Severe Storms, Flooding, Landslides, and Mudslides	Х	Х	Х	July 30, 2018		
IA – DR Severe Storms, Tornadoes, Straight-Line Winds, and Flooding	Х	Х	Х	August 1, 2018		

Readiness – Deployable Teams and Assets



Resource	Force Strength	Available	Deployed	Other	Cadres with 25% or Less Availability
IM Workforce	11,771	4,139 🛕 35%	4,167 ▼	3,465	EHP 8% (32/393); ER 25% (9/36); HM 22% (215/971); OPS 19% (49/253); PA 13% (239/1,837); SAF 8% (4/53); SEC 17% (17/102)
National	East 1:	B-48	4351-DR-AK 4369-DR-AK		4347-DR-KS 4360-DR-OH 4368-DR-NJ Field Offices ** 4375-DR-NE FCO: Steven W. Johnson FCO: Jai Sun Yee
IMATs*	East 2:	Charlie	FCO: Thomas J. Da VJFO: Anchorage,		4375-DR-NE FCO: C. Johnson-Cage VJFO: Kansas City, MO VJFO: Kansas City, MO VJFO: Kansas City, MO VJFO: Kansas City, MO
(3 Teams)	West:	B-2		A EE	FCO: David G. Samaniego VIFO: Chicago, IL Deployed Teams
	Assigned:	13		AK.	(Location)
Regional	Available:	5	**	no constitution	4354-DR-WE* 4355-DR-WT* 4356-DR-VT
IMATs (4 - 6 Teams)	PMC / NMC:	4			4390 DR-VT 4367-DR-ME
(4 - 6 Teams)	Deployed:	4	3398-EM-CA		4370-DR-NH 4371-DR-NH
	Assigned:	28	FCO: William Roch		4372-DR-MA 4379-DR-MA
US&R	Available:	28	R-IX IMAT-2 (Sacra FSA: Redding Muni	icipal Airport	FCO: James N. Russo JFO: Manchester, NH
(≥ 66%)	PMC / NMC:	0	ISB Team Alpha (F LNOs (SEOC & Sha: MERS: Bothell		*R-I IMAT (JFO) 4374-DR-MD
	Deployed:	0	WERS: Bothell		4376-DR-MD FCO: Emily Breslin
	Assigned:	36			170 MC JFO: TBD 4359-DR-WV
MERS	Available:	35			AR 4378-DR-WV FCO: Steven S. Ward
(≥ 66%)	PMC / NMC:	0	Hurricane Hector ISB Team Bravo (K		JFO: Charleston, WV
	Deployed:	1	ISB Team Charlie (ETA Aug 5	DC HI)	4346-DR-SC FCO: Robert D. Samaan Closing Aug 17
	Assigned:	33		\	4359-DR-MS 4358-DR-KY
FCO	Available:	14		* ~ ~ ~ ~	4361-DR-KY FCO: Manny J. Toro
(≤ 1 Type I)	PMC / NMC:	1		200	FCO: Traci L. Brasher V/FO: Denton, TX 4362-DR-AL 4367-DR-FL
	Deployed:	18	4365-DR-HI FCO: Dolph A. Dier		FCO: Thomas J. McCool FCO: Allan L. Jarvis JFO: Anniston, AL JFO: Orlando. FL
5556	Assigned:	14	4366-DR-HI* FCO: Benigno Bern	Ruiz	4377-DR-TX 4335-DR-PR 4335-DR-USVI
FDRC	Available: PMC / NMC:	0	*R-IX IMAT-1 (JFO)	JFO: Austin, TX FCO: Milchael F. Byrne FCO: William L. Vogel
(≥ 3)		1 7	As of 3:00 a.m	n. EDT August 4, 20:	IFO: Suaynabo, PR MERS: Denton (McAllen) MERS: Denton (McAllen) MERS: Bothell, Denton, Denver, Frederick, Maynard, Thomasville
	Deployed:			Ex.	Frederick, Maynard, Thomasville

^{*} B-2 Status: Assemble ≤ 2-hrs, On Site ≤ 18-hrs; B-48 Status: Assemble and deploy ≤ 48hrs; Charlie Status: No team assemble time requirement

FEMA Readiness – Activation Teams



Status		Activated Team	Activation Level	Activation Times	Reason / Comments
NWC (5 Teams)	Steady State				
NRCC (2 Teams)	Available				
HLT (1 Team)	Activated				
RWC / MOCs (10 Regions)	Steady State				
RRCCs (10 Regions)	Available				

Backup Regions: VIII, IV & X



FEMA's mission is helping people before, during, and after disasters.