The Disaster Center is dedicated to the idea that disaster mitigation is cost effective and individuals pursuing their own interest are the greatest potential force for disaster reduction.

Please consider making a small donation to the Disaster Center



When disaster mitigation is cost effective, we are on the road to bringing disasters to an end.



# **FEMA**

# Daily Operations Briefing Sunday, August 7, 2016 8:30 a.m. EDT

Significant Activity - August 6 - 7



#### Significant Events: None

#### **Tropical Activity:**

- Atlantic Disturbance 1 (Low 10%); Disturbance 2 (Low 10%)
- Eastern Pacific Tropical Storm Ivette; Tropical Depression Eleven-E
- Central Pacific No tropical cyclones are expected through early Tuesday morning
- Western Pacific No activity threatening U.S. territories

#### Significant Weather:

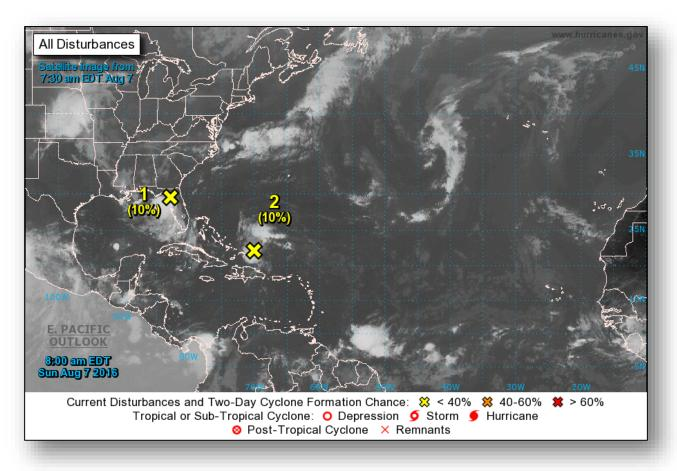
- Severe Weather Northern Plains
- Flash Flooding Central/Southern Plains; FL, Southern Appalachians & NC
- Rain and Thunderstorms Northern Intermountain, Rockies, Great Plains, Middle & Lower Mississippi valleys to Mid-Atlantic
- Rain Northwest and Northeast
- Critical/Elevated Fire Weather areas OR, WA, ID, NV, UT, WY & MT
- Isolated Dry Thunderstorms OR, WA, ID, NV, UT, WY & MT
- Red Flag Warnings OR, WA, ID & UT
- Space Weather Past 24 hours, no storms observed; next 24 hours, Minor geomagnetic storms at G1

#### Earthquake Activity: No significant activity

#### Declaration Activity: None

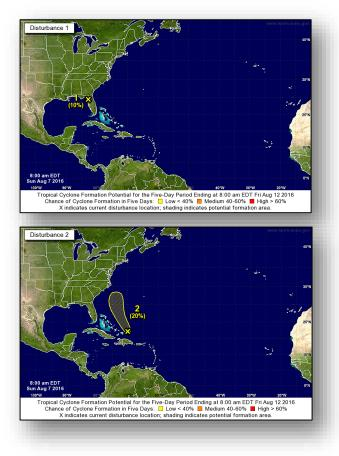
### Tropical Outlook - Atlantic





### Tropical Outlook - Atlantic





#### Disturbance 1 (As of 5:00 a.m. EDT)

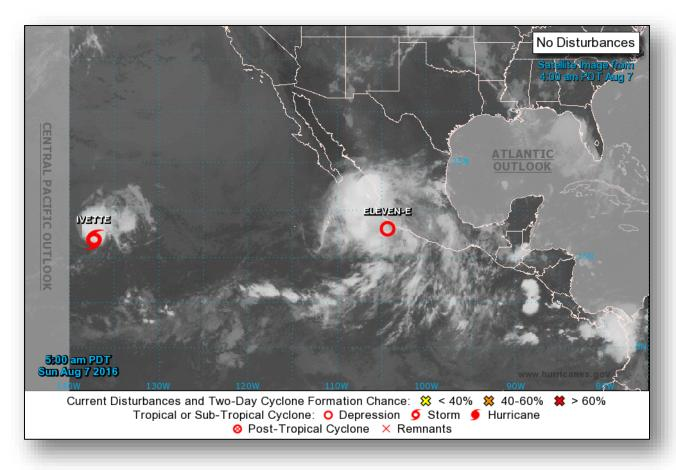
- · Weak area of low pressure located near Cross City, FL
- Drifting NE to N, moving further inland today
- Heavy rainfall expected for portions of northern and central Florida peninsula and much of the Florida panhandle
- Formation chance through 48 hours: Low (10%)
- Formation chance through 5 days: Low (10%)

#### Disturbance 2 (As of 8:00 a.m. EDT)

- Disorganized cloudiness and showers near southeastern Bahamas
- Slow development expected as it moves NWN; positioned between Florida and Bermuda by Tuesday
- Formation chance through 48 hours: Low (10%)
- Formation chance through 5 days: Low (20%)


#### Tropical Outlook - Eastern Pacific





### Tropical Outlook - Eastern Pacific







Tropical Storm Ivette (Advisory #19 as of 5:00 a.m. EDT)

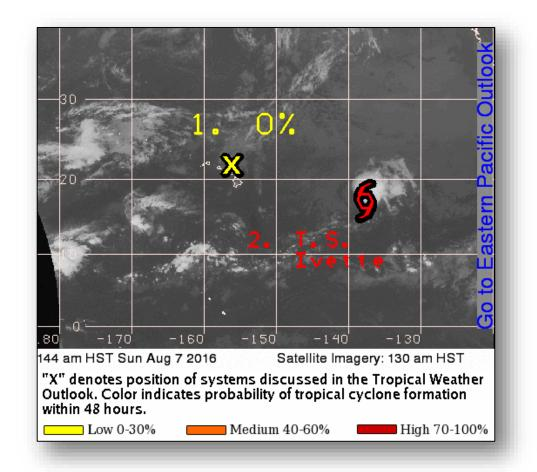
- Located 1,180 miles E of Hilo Hawaii
- Moving WNW at 12 mph; maximum sustained winds 45 mph
- General motion expected to continue through tonight
- Slow weakening forecast during the next 48 hours
- Expected to be a tropical depression tonight or Monday
- Tropical storm force winds extend 90 miles

#### Tropical Depression Eleven-E (Advisory #1a as of 8:00 a.m. EDT)

- Located about 55 miles SSW of Manzanillo, Mexico
- Moving WNW at 10 mph; maximum sustained winds 35 mph
- A turn NW expected later today through Monday
- Gradual strengthening expected next 48 hours; forecast to become a tropical storm later today or tonight

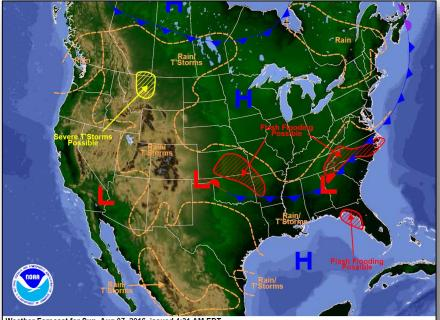
### Tropical Outlook - Central Pacific





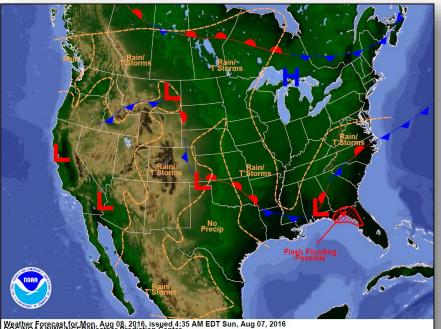
#### National Weather Forecast





Weather Forecast for Sun, Aug 07, 2016, issued 4:31 AM EDT DOC/NOAA/NWS/NCEP/Weather Prediction Center Prepared by Fanning based on WPC, SPC and NHC forecasts

Today

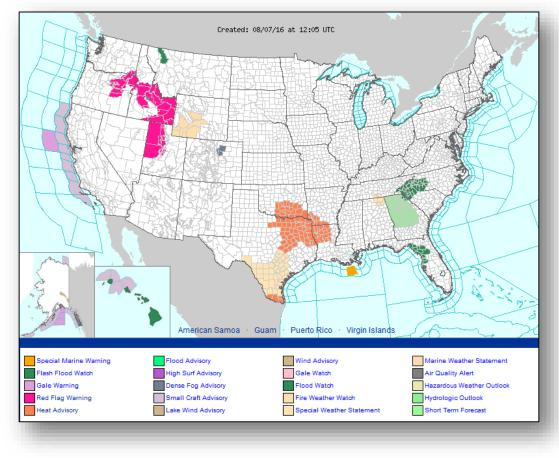


Weather Forecast for Mon. Aug 08, 2016, issued 4:35 AM EDT Sun, Aug 07, 2016 DCNOALNWS/INCE/PWeather Prediction Center Prepared by Fanning based on WPC, SPC and NHC forecasts

Tomorrow

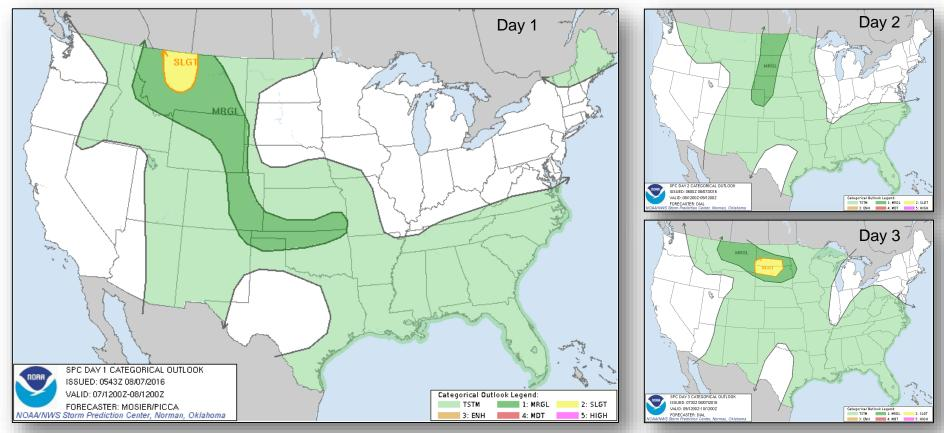
### Active Watches & Warnings





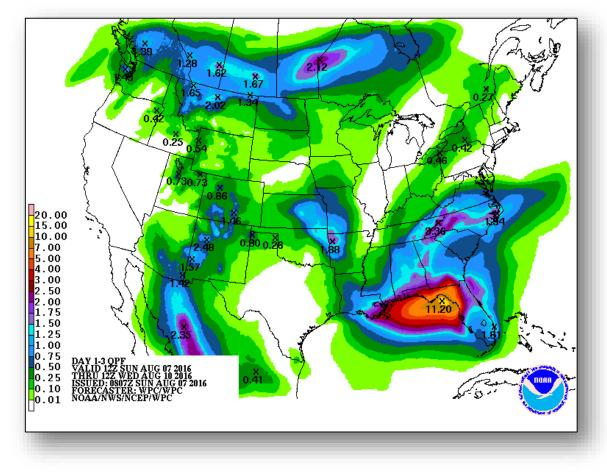
#### Severe Weather Outlook - Days 1-3

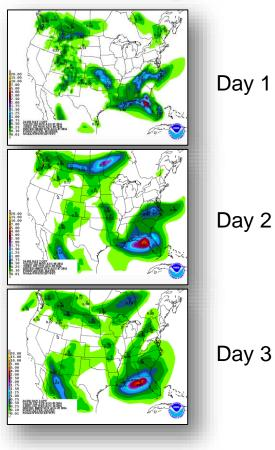




### Precipitation Forecast - Days 1-3

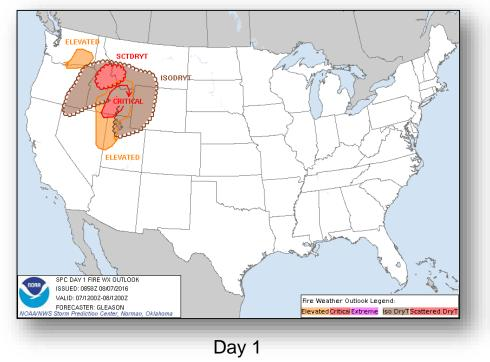


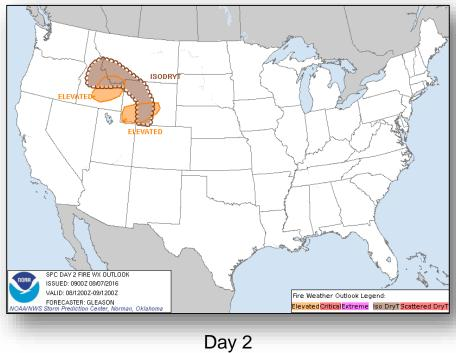




### Fire Weather Outlook



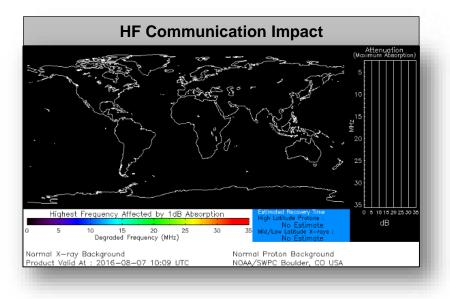


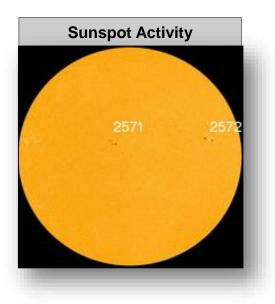


### Space Weather

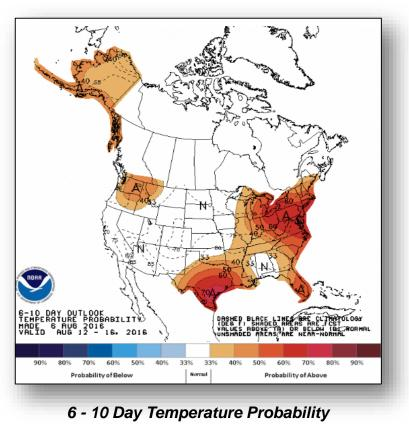


	Past 24 Hours	Current	Next 24 Hours
Space Weather Activity	None	None	Minor
Geomagnetic Storms	None	None	G1
Solar Radiation Storms	None	None	None
Radio Blackouts	None	None	None

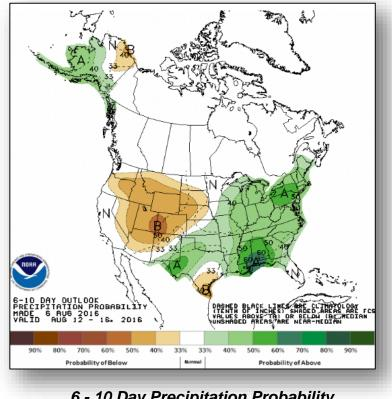




### 6 - 10 Day Outlooks







6 - 10 Day Precipitation Probability

### Wildfire Summary



Fire Name (County)	FMAG #	Acres burned	% Contained	Evacuations (Residents)	Structures Threatened	Structures Damaged / Destroyed	Fatalities / Injuries						
	California (1)												
Soberanes Fire (Monterey County)	FEMA-5137-FM-CA	56,500 (+2,600)	45% (+5)	Mandatory	400 Homes	5 (3 Homes) / 68 (57 Homes)	1/3						
	Montana (1)												
Roaring Lion Fire (Ravalli County)	FEMA-5143-FM-MT	8,249 (+322)	25% (+5)	Mandatory	2,347 (847 Homes)	1 / 65 (16 Homes)	0 / 0						

## Joint Preliminary Damage Assessments



Region	State /	Event	IA/PA	Number of	Start - End	
nogion	Location	21011		Requested	Complete	
Ш	MD	Severe Weather & Heavy Rains July 30, 2016	PA	1	0	8/4-TBD
	WV	Severe Weather & Heavy Rains	IA	1	0	8/5-TBD
		July 30, 2016	PA	1	0	8/6-TBD
V	WI	Severe Storms & Flooding July 8-12, 2016	IA	1 Tribe	0	8/8-TBD
1) /		Severe Storms, Tornadoes, Flooding &	IA	2	2 (+1)	8/2- <mark>8/5</mark>
	KY	Strong Winds July 3-9, 2016		22	18 (+4)	8/2-TBD
IX	NV	Virginia Mountains Complex Fire		1 Tribe	0	8/9-TBD
	INV	July 28 – August 5, 2016	PA	1 Tribe	0	8/9-TBD

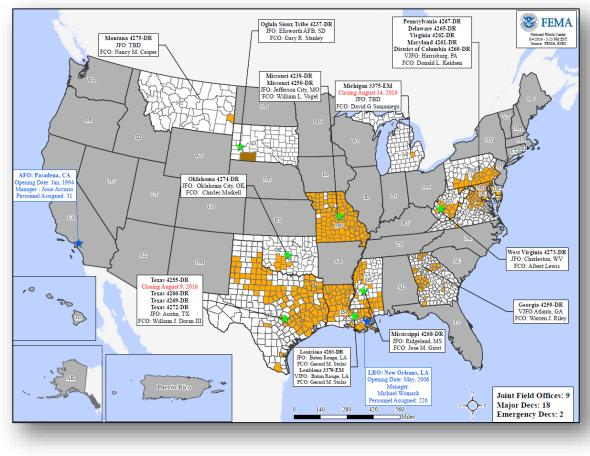
#### Disaster Requests & Declarations



Declaration Requests in Process	Requests APPROVED (since last report)	Requests DENIED (since last report)	
2	Date Requested	0	0
Fort Peck & Sioux Tribes - DR Severe Storm and Straight-Line Winds	August 2, 2016		
WI – DR Severe Storms and Flooding	August 3, 2016		

### Open Field Offices as of August 7, 2016





#### FEMA Readiness - Deployable Teams & Assets



Deployable Teams & Assets															
Resource	Status	Total	FMC Available						all		Partially Available	Not Available	Detailed, Deployed, Activated	Comments	Rating Criterion
FCO		37	12	32%	0	1	24		OFDC Readiness: <u>FCO Green Yellow Red</u> Type 1 3+ 2 1						
FDRC		10	5	50%	0	0	5		Type 2 4+ 3 2 Type 3 4 3 2 FDRC 3 2 1						
US&R		28	27	96%	1	0	0	NJ-TF1: Partially Mission Capable	Green = Available/FMC     Yellow = Available/PMC     Red = Out-of-Service     Blue = Assigned/Deployed						
National IMAT		3	3	100%	0	0	0	West: Primary (On Call)	Green: 3 available     Yellow: 1-2 available     Red: 0 avail (Individual N-IMAT red if 50% of Section Chiefs and/or Team Leader is unavailable for deployment.)						
Regional IMAT		13	11	85%	0	1	1	Deployed: Region I: Red / Reconstuting (FMC August 15) Region III: Deployed to WV (4273-WV) Region VII: Green	Green: >6 teams available     Yellow: 4 - 6 teams available     Red: < 4 teams available     R-IMAT also red if TL Ops/Log Chief is     unavailable & has no qualified replacement						
MERS Teams		18	18	100%	0	0	0	Deployed: None	• Green = >66% available • Yellow = 33% to 66% available • Red = <33% available						

#### FEMA Readiness - National & Regional Teams



	National/Regional Teams												
Resource	Status	Total	FMC Available						Partially Available	Not Available	Status	Comments	Rating Criterion
NWC		5	5	100%	0	0	Not Activated						
NRCC		2	2	100%	0	0	Not Activated						
HLT		1	1	100%	0	0	Activated		• Green = FMC • Yellow = PMC				
DEST							Not Activated		• Red = NMC				
RRCCs		10	10	100%	0	0	Not Activated						
RWCs/MOCs		10	10	100%	0	0	Not Activated						



FEMA's mission is to support our citizens and first responders to ensure that as a nation we work together to build, sustain, and improve our capability to prepare for, protect against, respond to, recover from, and mitigate all hazards.