The Disaster Center is dedicated to the idea that disaster mitigation is cost effective and individuals pursuing their own interest are the greatest potential force for disaster reduction.

Please consider making a small donation to the Disaster Center



When disaster mitigation is cost effective, we are on the road to bringing disasters to an end.



FEMA

Daily Operations Briefing

Thursday, August 18, 2016

8:30 a.m. EDT

Significant Activity - August 17-18



Significant Events: Gulf Coast Flooding

Tropical Activity:

- Atlantic Tropical Fiona
- Eastern Pacific Disturbance 1 (70%)
- Central Pacific Disturbance 1 (10%)
- Western Pacific Tropical Depression 10W

Significant Weather:

- Severe Thunderstorms possible Northern Plains and Upper Mississippi Valley
- Rain and Thunderstorms Southwest, the Rockies, the Plains across to the Great Lakes and Southeast up to the Northeast
- Critical Fire Weather WA; Elevated Fire Weather WA, OR, CA, NE & KS; Isolated Dry Thunderstorms CA, NV, OR, ID, UT & WY
- Red Flag Warnings WA, OR, CA, ID & UT
- Space Weather None observed over the past 24 hours; None predicted for the next 24 hours

Earthquake Activity: No significant activity

Declaration Activity: No significant activity

Flooding - Gulf Coast



Current Situation

Significant river flooding persists this week across portions of southern LA. Major flooding will mainly be focused along portions of the Amite, Vermilion, Mermentau and Calcasieu Rivers; flood conditions likely to persist into next week.

Scattered showers and thunderstorms remain in the forecast, however no additional significant impacts are expected at this time.

Impacts

- No additional fatalities reported
- Shelters: 29 (-4) shelters with 4,034 occupants (-3,001 occupants)*
- Cellular service continues to improve with 90-96% operational status
- CMS Health Care Facilities**:
- 2 (+1) hospitals closed; 12 (+6) nursing homes closed/evacuated
 - o 1 long term care facility closed
 - 45 (+26) Intermittent Care Facilities closed/evacuated
 - 13 (+5) Dialysis Centers closed
- 15k (-23k) power outages***
- Preliminary damage estimates based on GIS imagery indicates:
 - o 135k total affected households; 344k impacted population
 - o 27k homes within 2 inch flood inundation zone
 - 226k Individual Assistance registrations



Photo from: Civil Air Patrol; taken August 16, 2016

^{*} ARC Report 7:04a.m. EDT

^{**} HHS SITREP 7:00 p.m. EDT, Aug 17

^{***} DOE EAGLE-I report, as of 5:00 p.m. EDT

Flooding - Gulf Coast Response



State Response

- LA Governor declared State of Emergency / EOC at Full Activation
- 2,891 (+131) National Guard conducting 24 hour operations

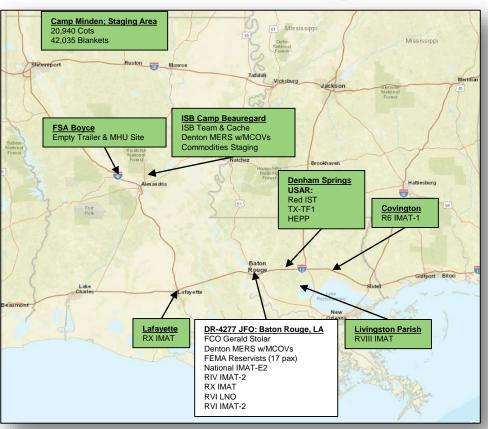
Federal Response

FEMA Region VI

- RWC at Enhanced Watch (day shift only)
- RRCC at Level II (24/7)
- IMAT-1 to Covington, LA
- IMAT-2 to Baton Rouge, LA
- LNOs deployed to LA

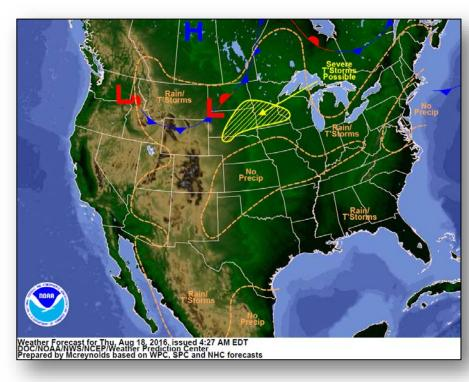
FEMA Headquarters

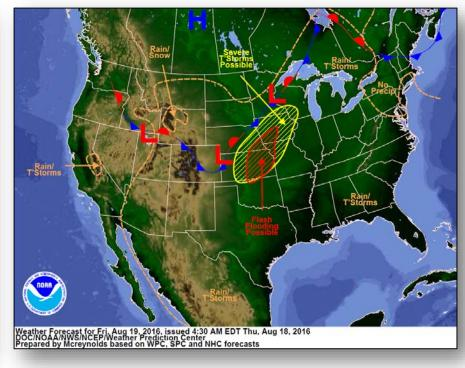
- NWC at Enhanced Watch (day shift only)
- Major Disaster Declaration approved August 14, 2016 (DR-4277-LA)
- ISB at Camp Beauregard (Pineville, LA)
- 37 MERS personnel (Denton, Denver, Thomasville)
- 17- MCOV, 2-MEOV, 1-IRV mobilized and deployed
- National IMAT East-2 deployed to Baton Rouge, LA (JFO)
- Region IV IMAT-2 deployed to Baton Rouge, LA
- Region VIII IMAT deployed to Livingston Parish, LA
- Region X IMAT deployed to Lafayette, LA
- Red US&R Red IST, HEPP, and TX-TF1 deployed to Denham Springs, LA



National Weather Forecast



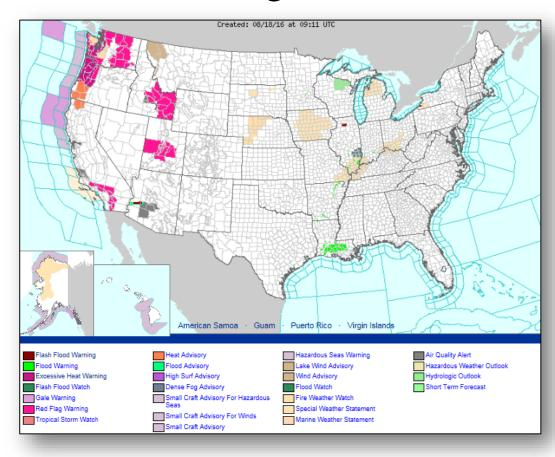




Today Tomorrow

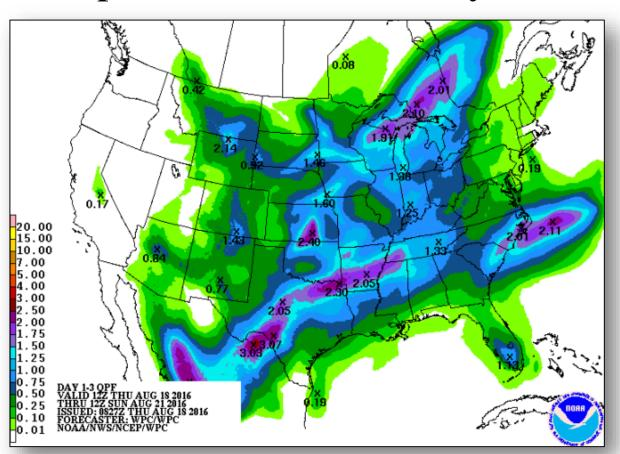
Active Watches & Warnings

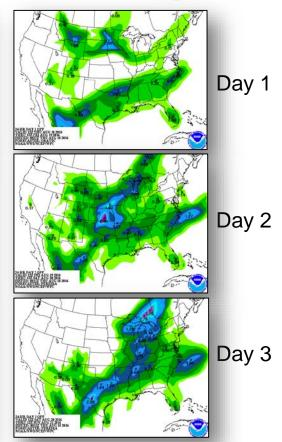




Precipitation Forecast - Days 1-3

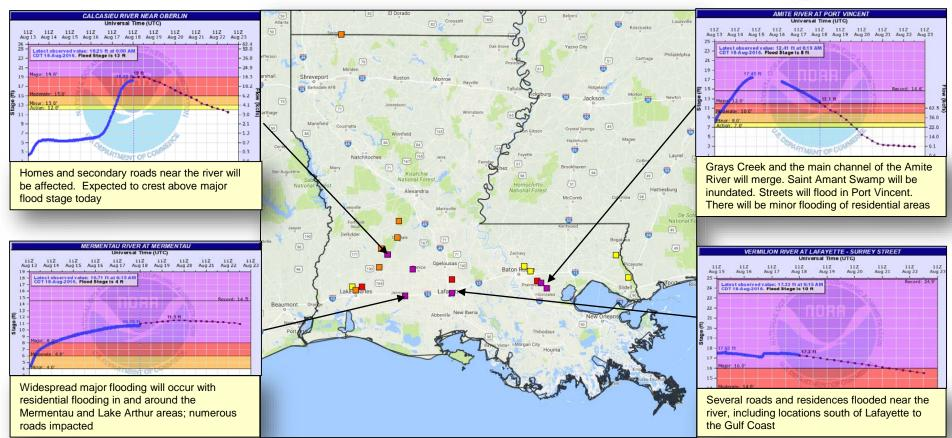






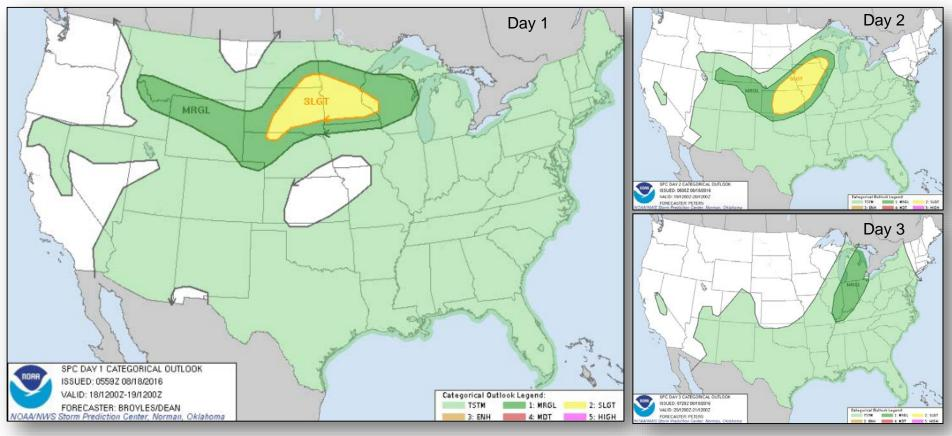
River Flood Outlook





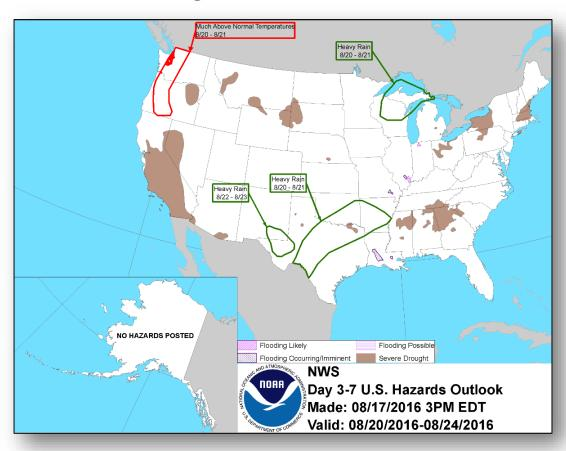
Severe Weather Outlook - Days 1-3





Hazards Outlook - August 20-24




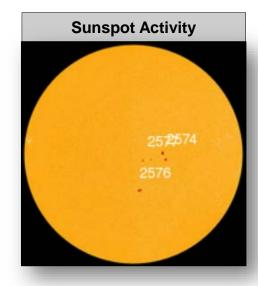


Space Weather




	Past 24 Hours	Current	Next 24 Hours
Space Weather Activity	None	None	None
Geomagnetic Storms	None	None	None
Solar Radiation Storms	None	None	None
Radio Blackouts	None	None	None





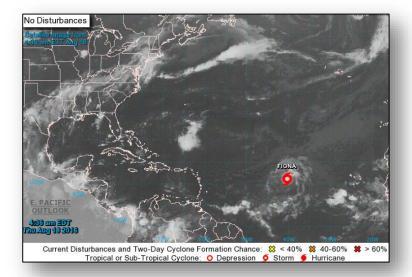
Tropical Outlook - Atlantic





Tropical Storm Fiona (Advisory #6 as of 5:00 a.m. EDT)

- Located about 1,080 miles W of Cape Verde Islands; moving WNW at 16 mph
- Maximum sustained winds 45 mph; with higher gusts
- Some additional strengthening possible today, followed by slow weakening by the weekend
- Tropical-Storm-Force winds extend outward up to 35 miles



Tropical Outlook - Eastern Pacific






Disturbance 1 (As of 8:00 a.m. EDT)

- Located 350 miles WSW of Manzanillo, Mexico
- Slow development possible; moving NW
- Formation chance through 48 hours: High (70%)
- Formation chance through 5 days: High (70%)

Tropical Outlook - Central Pacific



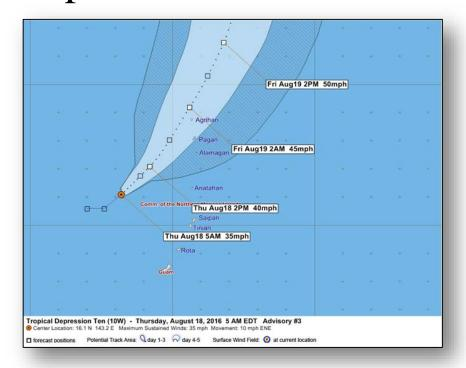


Disturbance 1 (As of 8:00 a.m. EDT)

- Located 560 SSW of Hilo, HI; moving W
- Development if any will be slow to occur
- Formation chance through 48 hours: Low (10%)

Tropical Outlook - Western Pacific





Tropical Depression 10W (As of 5:00 a.m. EDT)

- Located 180 WNW of Saipan
- Moving NE at 10 mph; max sustain winds 30mph
- Tropical Storm watch for Tinian and Saipan

Wildfire Summary



Fire Name (County)	FMAG#	Acres burned	% Contained	Evacuations (Residents)	Structures Threatened	Structures Damaged / Destroyed	Fatalities / Injuries
			Califor	nia (4)			
Soberanes Fire (FINAL) (Monterey County)	FEMA-5137-FM-CA	76,683 (+666)	60%	Mandatory (10)	410 (400 homes)	5 (3 homes) / 68 (57 homes)	1/3
Clayton Fire (Lake County)	FEMA-5145-FM-CA	3,929 (-71)	50% (+15%)	Mandatory (800)	320 (-60)	26 (14 Homes) / 175 homes	0/0
Chimney Fire (San Luis Obispo County)	FEMA-5146-FM-CA	8,000 (+1,100)	25% (+5%)	Mandatory (250)	232 (220 homes)	7 (4 Homes) / 45 (32 homes)	0/0
Blue Cut Fire (San Bernardino County)	FEMA-5147-FM-CA	25,625 (+7,625)	4%	Mandatory (82,649)	34,506 (homes)	Unk / Unk	0/2

Joint Preliminary Damage Assessments



Region	State /	Event	IA/PA	Number of	Start - End			
		Location			Requested	Complete		
	Ш	MD	Severe Weather & Heavy Rains July 30, 2016	PA	1	0	8/4-TBD	

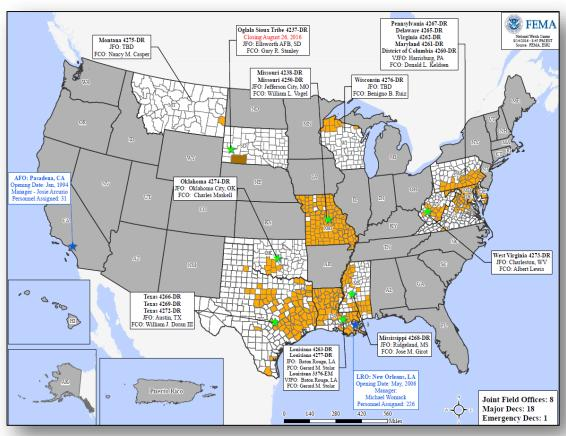
Disaster Requests & Declarations



Declaration Requests in Process	Requests APPROVED (since last report)	Requests DENIED (since last report)	
2	Date Requested	0	0
MD – DR Severe Storms and Flooding	August 12, 2016		
FL – EM (Appeal) Toxic Algae Blooms	August 14, 2016		

Open Field Offices as of August 18, 2016





FEMA Readiness - Deployable Teams & Assets



Deployable Teams & Assets											
Resource	Status	Total	FMC Available				Partially Available	Not Available	Detailed, Deployed, Activated	Comments	Rating Criterion
FCO		36	13	36%	0	1	22		OFDC Readiness: FCO Green Yellow Red		
FDRC		10	4	40%	0	1	5		Type 1 3+ 2 1 Type 2 4+ 3 2 Type 3 4 3 2 FDRC 3 2 1		
US&R		28	26	93%	1	0	1	NJ-TF1: Partially Mission Capable TX-TF1: Deployed to Denham Springs, LA (DR-4277) RED IST HEPP (IN-TF1)	Green = Available/FMC Yellow = Available/PMC Red = Out-of-Service Blue = Assigned/Deployed		
National IMAT		3	2	66%	0	0	1	East 1: Green – Available (Deployed to PR – Exercise) East 2: Blue – Deployed (JFO Baton Rouge, LA)	Green: 3 available Yellow: 1-2 available Red: 0 avail (Individual N-IMAT red if 50% of Section Chiefs and/or Team Leader is unavailable for deployment.)		
Regional IMAT		13	6	46%	0	0	7	Deployed: Region III: Deployed to WV (4273-WV) Region IV: Team 2 Deployed to LA (DR-4277-LA) Region VI: Team 1 Deployed to LA (DR-4277-LA) Region VI: Team 2 Deployed to LA (DR-4277-LA) Region VIII: Team 1 Deployed to LA (DR-4277-LA) Region IX: Team 2 Deployed to American Samoa (Exercise) Region X: Deployed to LA (DR-4277-LA)	Green: >6 teams available Yellow: 4 - 6 teams available Red: < 4 teams available R-IMAT also red if TL Ops/Log Chief is unavailable & has no qualified replacement		
MERS Teams		18	7	39%	0	0	11	Deployed: Thomasville 1 Team: LA (DR-4277) Denton 4 Teams / Denver: 3 Teams: LA (DR-4277) Bothell: American Samoa (Region IX Exercise) Maynard: PR (Zika UCG) Denver: Superior, WI (DR-4276)	Green = >66% available Yellow = 33% to 66% available Red = <33% available		

FEMA Readiness - National & Regional Teams



	National/Regional Teams													
Resource	Status	Total	FMC Available				tal			Not Available	Status	Comments	Rating Criterion	
NWC	5 5 100% 0		0	Activated	Enhanced Watch (Day Shift only - 8:00 a.m. to 8:00 p.m. EDT)									
NRCC		2	2	100%	0	0	Not Activated							
HLT		1	1 100%		0	0	Activated		• Green = FMC • Yellow = PMC					
DEST							Not Activated		• Red = NMC					
RRCCs		10	9	90%	0	1	Activated	Region VI at Level II (24/7)						
RWCs/MOCs		10	9	90%	0	1	Activated	Region VI at Enhanced Watch (day shift only)						



FEMA's mission is to support our citizens and first responders to ensure that as a nation we work together to build, sustain, and improve our capability to prepare for, protect against, respond to, recover from, and mitigate all hazards.