The Disaster Center is dedicated to the idea that disaster mitigation is cost effective and individuals pursuing their own interest are the greatest potential force for disaster reduction.

Please consider making a small donation to the Disaster Center



When disaster mitigation is cost effective, we are on the road to bringing disasters to an end.



FEMA

Daily Operations Briefing

Tuesday, September 13, 2016

8:30 a.m. EDT

Significant Activity – Sept 13-14



Significant Events: None

Tropical Activity:

- Atlantic Tropical Storm Ian, Disturbance 1 (93L): Low (0%), Disturbance 2 (95L): Low (30%)
- Eastern Pacific Hurricane Orlene (CAT 2)
- Central Pacific No tropical cyclones are expected through early Thursday morning

Significant Weather:

- Rain/Snow CA, Northern and Central Rockies
- Rain/Thunderstorms CA and Central Great Basin; Southwest to Great Lakes; Southern Plains to Southeast
- Elevated/Critical Fire Weather AZ, NV, & UT
- Red Flag Warning CA, OR, NV & UT
- Space Weather None observed for past 24 hours; no space weather storms predicted next 24 hours

Earthquake Activity: No significant activity affecting U.S. interest

Declaration Activity: None

Tropical Outlook – Atlantic

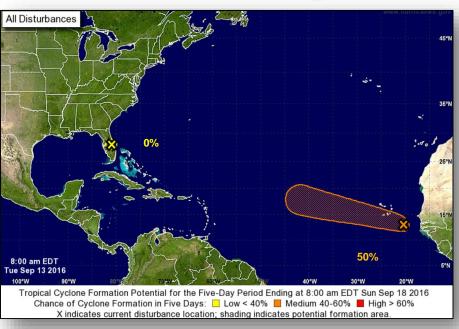


Disturbance 1 (as of 8:00 a.m. EDT)

- · Located west of Melbourne, Florida
- Heavy rains will continue over central and northern FL
- Further development is unlikely
- Formation chance through 48 hours: Low (0%)
- Formation chance through 5 days: Low (0%)

Disturbance 2 (as of 8:00 a.m. EDT)

- Located couple hundred miles ESE of Cape Verde Islands
- Moving WNW at 10-15 mph
- Slow development possible during the next several days
- Formation chance through 48 hours: Low (30%)
- Formation chance through 5 days: Medium (50%)

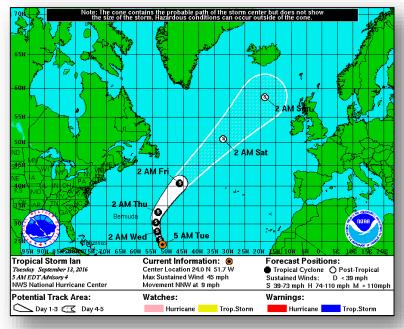


Tropical Outlook - Atlantic

Tropical Storm Ian (advisory #4 as of 5:00 a.m. EDT)

- Located 980 miles ESE of Bermuda
- Moving NNW at 9 mph
- Slight strengthening forecast during the next 48 hours
- Maximum sustained winds near 45 mph
- Tropical-storm-force winds extend outward up to 230 miles
- No coastal watches and warnings in effect






Hurricane Orlene – Eastern Pacific



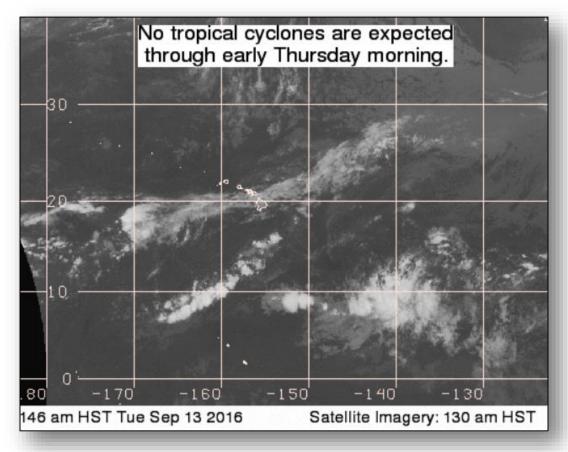
Hurricane Orlene (CAT 2) (advisory #10 as of 5:00 a.m. EDT)

- Located 635 miles WSW of the southern tip of Baja California
- Moving N at 5 mph
- General motion with reduced forward speed expected today
- Gradual weakening forecast next couple days
- Maximum sustained winds near 105 mph
- Hurricane-force winds extend outward up to 25 miles
- Tropical-storm-force winds extend outward up to 90 miles



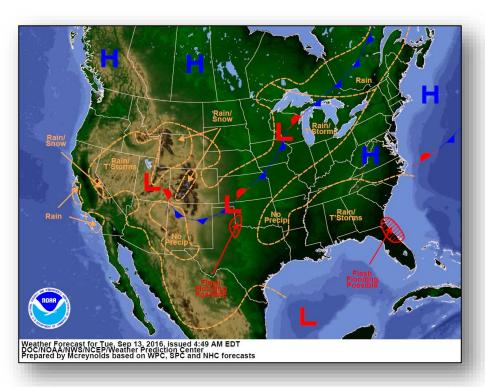
Tropical Outlook – Central Pacific

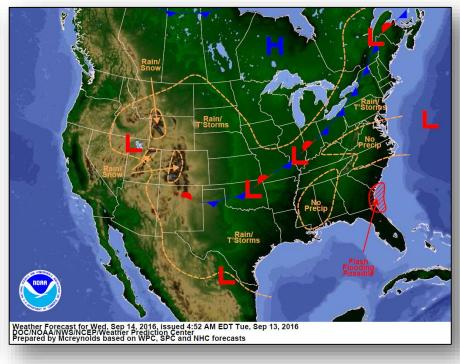




National Weather Forecast



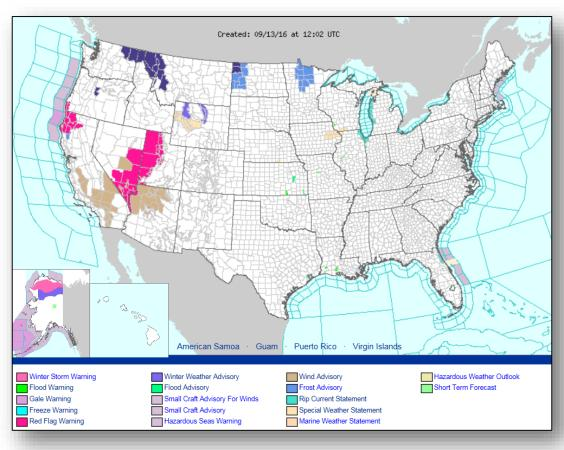




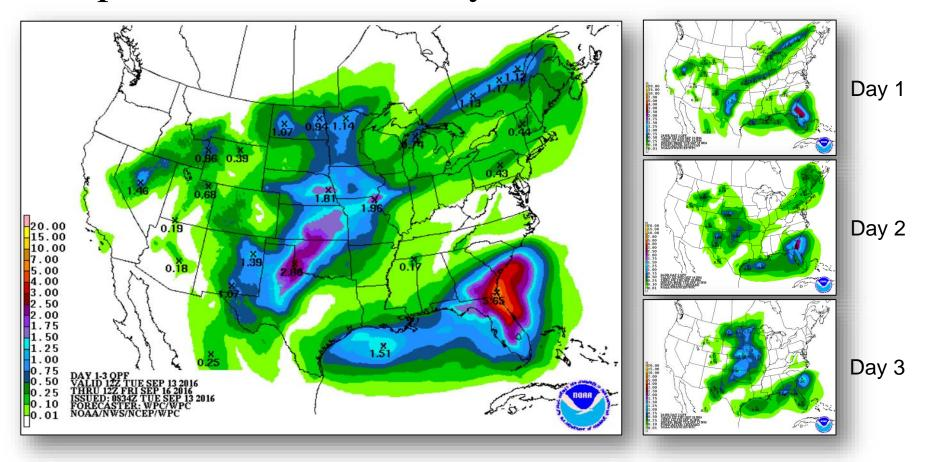
Today Tomorrow

Active Watches & Warnings



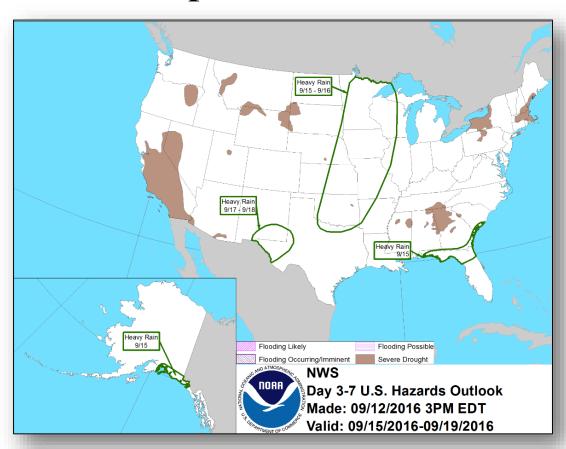


Precipitation Forecast - Days 1-3




Hazards Outlook – Sep 15-19

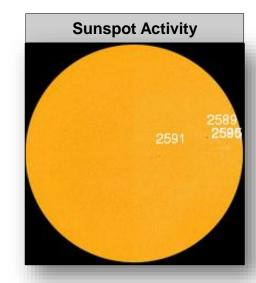




Space Weather

	Past 24 Hours	Current	Next 24 Hours
Space Weather Activity	None	None	None
Geomagnetic Storms	None	None	None
Solar Radiation Storms	None	None	None
Radio Blackouts	None	None	None





FMAG Requests and Declarations



Actio	n (since last repo	ort)	Total	FMAG No.	and State
Requests DENI	ED		0		
Requests APPF	ROVED		0		
		Appr	oved FMAG	Data	
Year	Current YTD	MTD	*Monthly Average	Cumulative Acres Burned YTD	Cumulative Denied FMAGs YTD
2016	36	0	3.3	313,839	3
Year	Total Previous FY	**Yearly	Average	Total Acres Burned Previous Year	Total Denied FMAGs Previous Year
2015	33	3	36	250,658	2
	* Reflects the	3-year average fo	or current month/	** Reflects 3-year total average	

National Fire Activity



National Preparedness Level: 2

Initial attack activity Light (69) new fires

New large fires 5

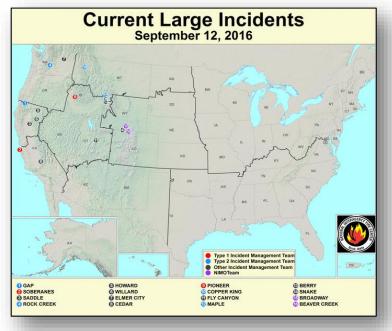
Large fires contained 1

Uncontained large fires 12

NIMOs committed 1

Type 1 IMTs committed 4 (22 teams)

Type 2 IMTs committed 4 (46 teams)



National Preparedness Level 2: Several Geographic Areas are experiencing high to extreme fire danger. Wildland fire activity is increasing, and large fire are occurring in one (1) or more Geographic Areas. Minimal mobilization of resources from other Geographic Areas is occurring. There is moderate commitment of National Resources with the potential to mobilize additional resources from other Geographic Areas.

Joint Preliminary Damage Assessments



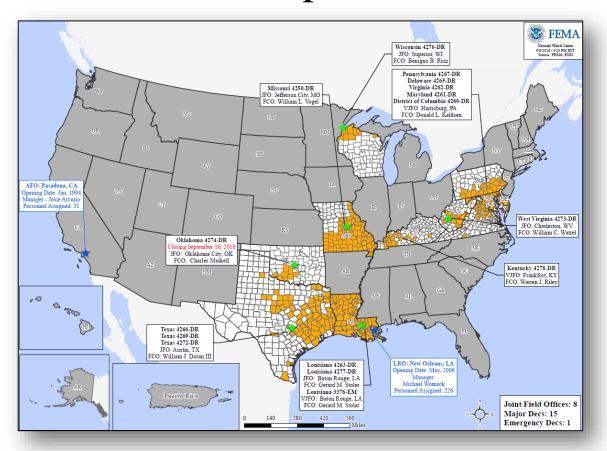
Region	State /	Event	IA/PA	Number of	Start - End	
rtegion	Location	Lvent		Requested	Complete	Otart Ena
	Florida	Severe Storms and Flooding (TS Hermine)	IA	16	7	9/6 – TBD
IV	Fiorida	August 30, 2016 – ongoing	PA	17	8	9/7 – TBD
	Mississippi	Flash/River Flooding August 12 – 14, 2016	PA	2 (+1)	0	TBD – TBD
VII	lowa	Severe Weather and Flooding August 23 – 27, 2016	PA	8	0	9/12 – TBD
VI	New Mexico	Monsoonal Storms August 2016	PA	4	0	9/12 – TBD

Disaster Requests & Declarations



Declaration Requests in Process		Requests APPROVED (since last report)	Requests DENIED (since last report)
3	Date Requested	0	0
MD – DR (Amended) Severe Storms and Flooding	August 31, 2016		
KS – DR (Appeal) Severe Storms, Tornadoes, Straight-line Winds, and Flooding	August 31, 2016		
Bad River Band Tribe – DR Severe Storms and Flooding	September 2, 2016		

Open Field Offices as of September 13, 2016



FEMA Readiness - Deployable Teams & Assets



Resource	Status	Total		/IC lable	Partially Available	Not Available	Detailed, Deployed, Activated	Comments	Rating Criterion
FCO		35	6	17%	0	0	29		OFDC Readiness: FCO Green Yellow Red Type 1 3+ 2 1
FDRC		10	1	10%	0	3	6		Type 2 4+ 3 2 Type 3 4+ 3 2 FDRC 3 2 1
US&R		28	27	96%	1	0	0	NJ-TF1: Partially Mission Capable	Green = Available / FMC Yellow = Available / PMC Red = Out-of-Service Blue = Assigned / Deployed
National IMAT		3	2	67%	0	0	1	East 2 to LA (DR-4277)	Green: 3 available Yellow: 1-2 available Red: 0 avail (Individual N-IMAT red if 50% of Section Chiefs and / or Team Leader is unavailable for deployment.)
Regional IMAT		13	8	62%	0	0	5	Deployed: Region II to LA (DR-4277) Region VI Team 2 to LA (DR-4277) Region VIII to LA (DR-4277) Region IX to HI (CERTEX) available to deploy Region X to LA (DR-4277)	Green: >6 teams available Yellow: 4 - 6 teams available Red: < 4 teams available R-IMAT also red if TL Ops / Log Chief is unavailable & has no qualified replacement
MERS		18	16	89%	0	0	2	Assets are supporting: PR (Zika UCG) LA (DR-4277)	• Green = >66% available • Yellow = 33% to 66% available • Red = <33% available

MERS Availability Summary



Personnel Availabilty Equipment Availability Bothell MERS 60% 100% Denton MERS 47% 69%	% Deployed
	34%
Denton MERS 47% 69%	
	45%
Denver MERS 81% 87%	13%
Frederick MERS 95% 100%	0%
Maynard MERS 78% 100%	0%
Thomasville MERS 80% 100%	16%

FEMA Readiness - National & Regional Teams

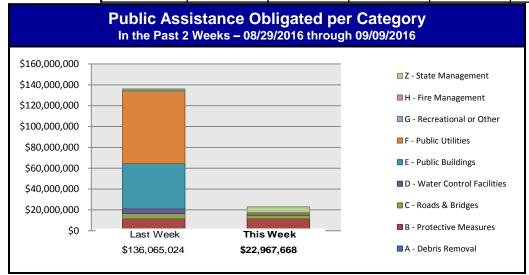


Resource	Status	Total		MC lable	Partially Available	Not Available	Status	Comments	Rating Criteria
NWC		5	5	100%	0	0	Not Activated		
NRCC		2	2	100%	0	0	Not Activated		
HLT		1	1	100%	0	0	Activated		• Green = FMC • Yellow = PMC • Red = NMC
RRCCs		10	10	100%	0	0	Not Activated		
RWCs/MOCs		10	10	100%	0	0	Not Activated		

Public Assistance Grant Program



				Mun co						
	Emergency Work		Permanent Work							
PA Category	A - Debris Removal	B - Protective Measures	C - Roads & Bridges	D - Water Control Facilities	E - Public Buildings	F - Public Utilities	G - Recreational or Other	H - Fire Management	Z - State Management	Total
Number Of PWs Obligated	22	86	54	2	17	24	20	0	3	228
Federal Share Obligated	\$1,619,646	\$10,008,723	\$3,055,230	\$118,735	\$514,475	\$1,501,228	\$833,719	\$0	\$5,315,911	\$22,967,668



Individual Assistance Activity



	Individuals and F	louseholds Pro	gram Activity A	As Of: 9/12	2/16	IHP App	roved pe	r Categ	ory in the Past 2	
		In Past	7 Days	Cum	ulative	Weeks - 08/29/2016 through 09/12/2016				
		Applicants Approved	Amount Approved	Applicants Approved	Amount Approved	\$300,000,000 _			_	
	4273-WV De	clared 06-25-2016	End Of Reg Per	riod 09-07-2016						
Period	Housing Assistance	74	\$318,135.35	4,572	\$33,264,232.11	\$250,000,000			Housing - Rental	
Per	Other Needs Assistance	24	\$72,879.24	1,670	\$6,361,633.09	7230,000,000				
tion	Total IHP	\$391,0	14.59	\$39,62	5,865.20			■ Housing -		
Open Registration	Average IHP Award			\$8	,254	\$200,000,000		Repair/Replace		
Regi	Total Max Grants			2	76				■ Housing - Other	
neu	4277-LA De	clared 08-14-2016	End Of Reg Per	iod 10-13-2016		¢150,000,000				
ŏ	Housing Assistance	27,276	\$214,170,383.65	57,483	\$451,641,358.85	\$150,000,000			Other Needs -	
_	Other Needs Assistance	11,572	\$39,085,246.70	21,748	\$78,713,539.37				Personal Property	
Other IHP Active	Total IHP	\$253,255	5,630.35	\$530,354,898.22		\$100,000,000			Other Needs -	
Ac	Average IHP Award			\$8	,744				Medical/Dental	
	Total Max Grants			1,	863				Other Needs -	
	11 Declarations IHP Programmati	cally Open - Close	ed Registration *			\$50,000,000			— Transportation	
	Housing Assistance	223	\$705,551.97							
L	Other Needs Assistance	86	\$262,233.85			ş ₀				
	Total IHP	\$967,785.82				, ,	Last Week	This Week		
	Total IHP Approved in Past Week	\$254,614	1,430.76				\$254,398,520	\$90,009,168		



FEMA's mission is to support our citizens and first responders to ensure that as a nation we work together to build, sustain, and improve our capability to prepare for, protect against, respond to, recover from, and mitigate all hazards.