The Disaster Center is dedicated to the idea that disaster mitigation is cost effective and individuals pursuing their own interest are the greatest potential force for disaster reduction.

Please consider making a small donation to the Disaster Center



When disaster mitigation is cost effective, we are on the road to bringing disasters to an end.



# **FEMA**

# **Daily Operations Briefing**

Saturday, September 22, 2018 8:30 a.m. EDT

### Significant Activity – Sep 21-22



Significant Events: Hurricane Florence response

### **Tropical Activity:**

- Atlantic Tropical Depression Eleven; Disturbance 1: Medium (60%); Disturbance 2: Low (30%); Disturbance 3: High (70%)
- Eastern Pacific Disturbance 1: Medium (60%)
- Central Pacific Tropical cyclone activity is not expected during next 48 hours
- Western Pacific No activity affecting U.S. interests

#### **Significant Weather:**

- Flash flooding possible Southern Plains to Lower Mississippi and Tennessee valleys
- Critical and elevated fire weather CA, NV, UT, WY, ID & MT
- Red Flag Warnings NV, UT, ID, CO, WY & SD

#### **Declaration Activity:**

- Major Disaster Declaration request U.S. Territory of Guam
- Amendment No. 1 to FEMA-4388-DR-MT
- Amendment No. 1 to FEMA-4394-DR-SC
- Amendment No. 1 to FEMA-3402-EM-CNMI
- FMAG approved Bald Mountain Fire, UT

### Florence – Lifelines/Response

<u>Safety & Security:</u> NC: Dams are stabilizing as flood levels decrease through watersheds; assessments ongoing and Civil Air Patrol flying missions as needed by state dam regulators for situational awareness

#### Food, Water and Shelter:

- NC: 34 (-18) shelters open with 2,885 (-2,337) occupants
- SC: 15 shelters open with 204 occupants
- KY: 1 shelter open with 8 occupants; TN: 2 shelter open with 14 occupants

#### Health and Medical: 40 Confirmed fatalities in NC & SC

 SC: All hospitals open in affected area; monitoring hospitals and 4 nursing homes in potential inundation area

#### Energy:

- NC: 55,232 (1.1%) total outages reported statewide; largest concentration of customer outages in New Hanover County
- NC: 14% (-2) of gas stations out-of-service due to lack of fuel and/or power; fuel outages are concentrated in Wilmington and Greenville/New Bern/Washington Area (35% reporting no fuel)

<u>Communications</u>: NC: 22% (-2) of broadband internet service out in impacted counties, largely attributed to lack of power

#### **Transportation**:

- NC: Approximately 649 (-164) roads closed due to flooding; to include closures on I-95, I-40 and US-70; 9 of 11 bridges to Barrier Islands re-opened
- SC: 169 road closures; US-501 re-opened north of Conway; flood mitigation work continues on US-17; detours in place for flooded portions of I-95

<u>Hazardous Waste:</u> NC: At least 28 wastewater treatment plants (WWTPs) impacted, affecting at least 26 counties; state engaged with WWTPs on generator requirements and fuel delivery



#### FEMA HQ

- NRCC at Level III (Day shift); Enhanced Watch (Night shift)
- National IMAT East-1 deployed to NC EOC
- Composite IMAT deployed to SC EOC
- · MERS assets deployed
- Region VIII IMAT deployed to NC EOC
- Region V IMAT demobilizing from FEMA HQ today

#### Region IV

- RRCC at Level III with select ESFs (Day shift)
- RWC at Steady State
- · LNOs deployed to NC & SC
- DCO/DCE deployed to NC & SC
- IMAT 1 deployed to NC; IMAT 2 deployed to SC

#### North Carolina (FEMA-4393-DR-NC & 3401-EM-NC):

- EOC at Full Activation; State of Emergency declared
- US&R: Red IST, 2 Type 3; 3 MRP Water Teams

#### South Carolina (FEMA-4394-DR-SC & FEMA-3400-EM-SC):

- · EOC at Full Activation; State of Emergency declared
- US&R: 2 Type 1; 1 MRP Water Team; 1 HEPP

<u>Tennessee & Kentucky</u>: EOCs at Monitoring (EMAC support)

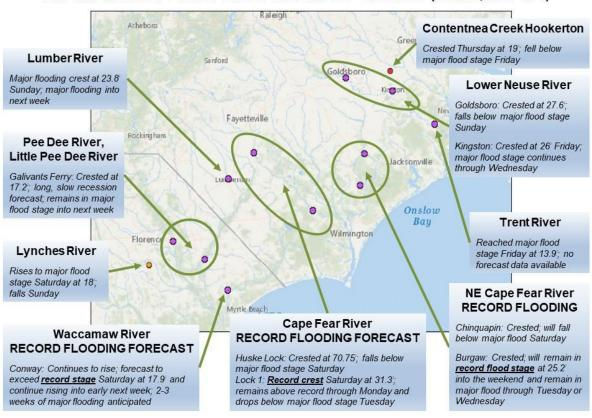
#### Region III

- 2 IMATs (Type III) demobilized from VA
- Virginia (FEMA-3403-EM-VA): EOC at Monitoring

### River Flood Update



#### River Forecast Center Observations & Forecasts (9/21/18, 2100 EDT)



### Tropical Outlook – Atlantic

#### <u>Tropical Depression Eleven</u> (Advisory #2 as of 5:00 a.m. EDT)

- Located 505 miles E of the Windward Islands
- Moving W at 5 mph
- · Maximum sustained winds 35 mph
- Expected to dissipate east of the Lesser Antilles by Sunday night

#### Disturbance 1 (as of 8:00 a.m. EDT)

- Located 500 miles S of the southern Cabo Verde Islands
- Moving W at 20 mph; tropical depression appears to be forming
- Formation chance through 48 hours: High (80%)
- Formation chance through 5 days: High (80%)

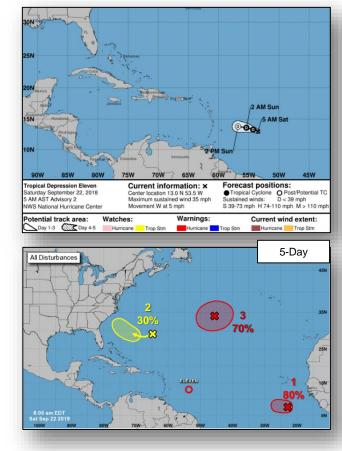
#### Disturbance 2 (as of 8:00 a.m. EDT)

- Located 200 miles S of Bermuda; moving W then WNW
- Formation chance through 48 hours: Low (10%)
- Formation chance through 5 days: Low (30%)

#### Disturbance 3 (as of 8:00 a.m. EDT)

- Located 900 miles WSW of the Azores; meandering over central Atlantic Ocean
- Subtropical or tropical cyclone is likely to form by early next week
- Formation chance through 48 hours: Medium (60%)
- Formation chance through 5 days: High (70%)





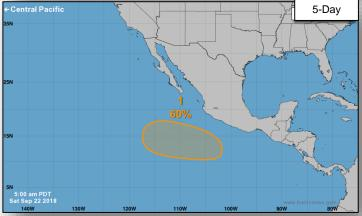
### Tropical Outlook – Eastern Pacific



#### Disturbance 1 (as of 8:00 a.m. EDT)


- Expected to form in a couple of days well to the south of the southern coast of Mexico
- Tropical depression could form by middle of next week
- Formation chance through 48 hours: Low (near 0%)
- Formation chance through 5 days: Medium (60%)

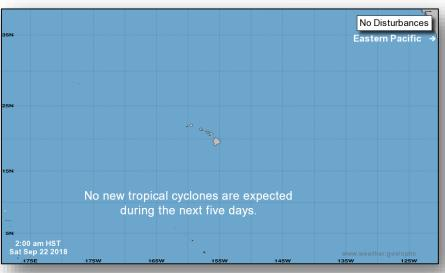




### Tropical Outlook – Central Pacific





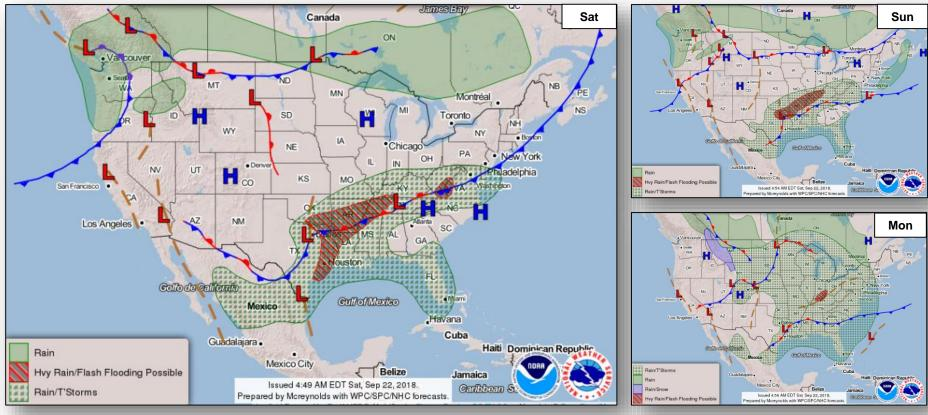


**48 Hour Outlook** 

5 Day Outlook

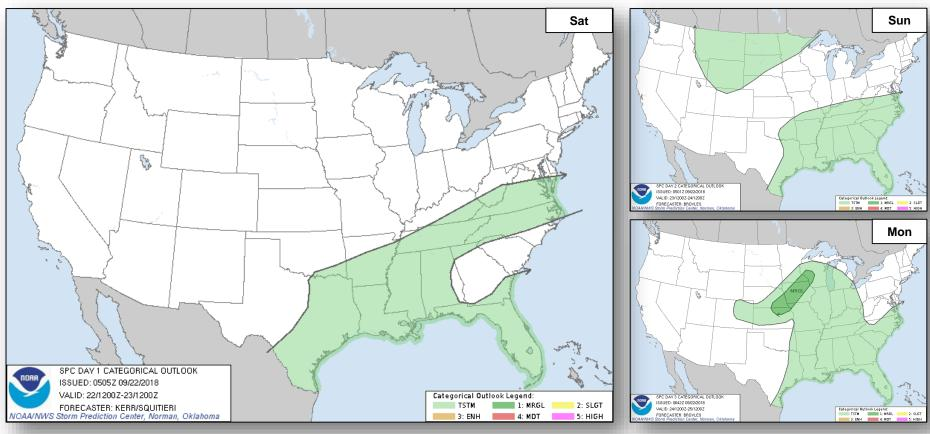
### National Weather Forecast





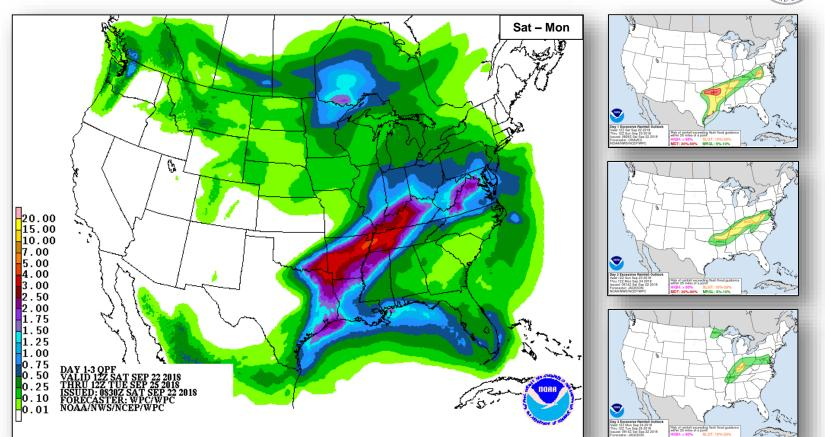
### Severe Weather Outlook





### Precipitation / Excessive Rainfall Forecast





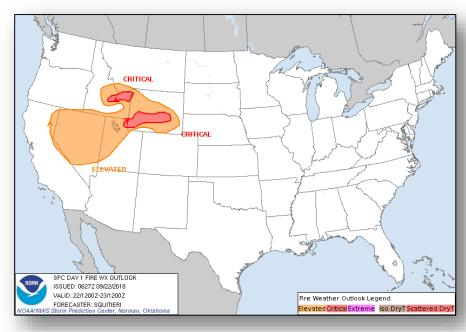
Sat

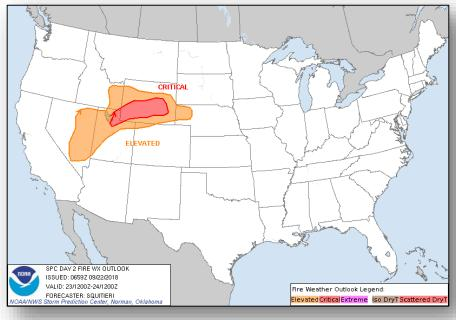
Sun

Mon

### Fire Weather Outlook





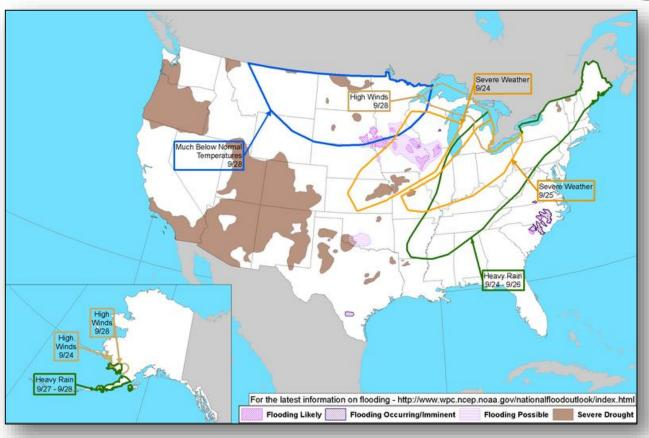


Saturday

Sunday

### Hazards Outlook – Sep 24-28







### Space Weather



	Space Weather Activity	Geomagnetic Storms	Solar Radiation	Radio Blackouts
Past 24 Hours	Minor	G1	None	None
Next 24 Hours	Minor	G1	None	None

For further information on NOAA Space Weather Scales refer to: http://www.swpc.noaa.gov/noaa-scales-explanation





### Bald Mountain Fire – UT



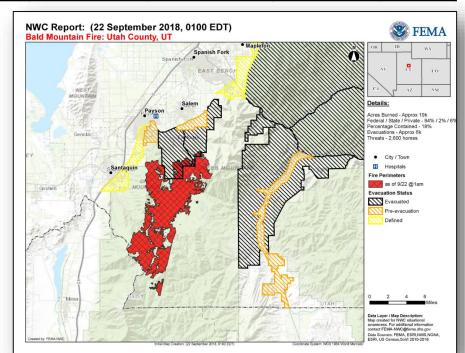
Fire Name	FMAG#/	Acres	Percent	Percent Evacuations		Structures		
(County)	Approved	burned	Contained	(Residents)	Threatened	Damaged	Destroyed	Injuries
Bald Mountain Fire (Utah)	XXXX-FM-UT Sept 21 ,2018	18,502	18%	Mandatory (6,000)	2,600 homes	0	0	0/0

#### **Current Situation**

- Fire began August 24, 2018 and is threatening communities in and around Utah County (pop. 592k) and is burning on federal (94%), State (2%), and private (4%) land
- Threatening homes, Nebo Loop Road (tourist attraction) and a flood control diversion dam
- · At least two watersheds have been destroyed
- Mandatory and voluntary evacuations are in effect for approximately 6,000 people

#### Response

- UT EOC at Partial Activation (wildfires)
- Region VIII at Steady State but continues to monitor



## Wildfire Summary



Fire Name	FMAG	Acres	Percent	Evecuations		Structures		Fatalities /
(County)	Number	Burned	Contained	Evacuations	Threatened	Damaged	Destroyed	Injuries
Wyoming (1)								
Roosevelt Fire (Sublette)	5276-FM-WY	34,411 (+2,730)	15% (+15%)	Mandatory	472 (251 homes)	0	4 (+3) (2 homes)	0/0

### Joint Preliminary Damage Assessments



Region	State /	Event		Number o	f Counties	Ctout End
Region	Location	Event	IA/PA	Requested	Completed	Start – End
	PA	Severe Weather	IA	12	9 (+3)	9/19 – TBD
	FA	July 21 – 27, 2018	PA	14	8 (+2)	9/20 – TBD
"	PA	Severe Weather	IA	14	9 (+3)	9/19 – TBD
	FA	August 10 – 15, 2018	PA	13	5 (+1)	9/20 – TBD
V	WI	Flooding and Severe Weather	IA	16	0	9/24 – TBD
V	VVI	August 17 – September 14, 2018	PA	15	0	9/24 – TBD
VII	KS	Severe Storms and Flooding		N/A	N/A	N/A
VII	No	September 1 – 8, 2018	PA	9	0	9/24 - TBD

### **Declaration Request**

### U.S. Territory of Guam

- The Governor requested a Major Disaster Declaration on September 21, 2018
- For Typhoon Mangkhut that occurred September 10-11, 2018
- Requesting:
  - o Individual Assistance
  - o Public Assistance
  - Hazard Mitigation for the entire territory







### Disaster Requests & Declarations



Declaration Requests	Requests APPROVED (since last report)	Requests DENIED (since last report)				
7	IA	PA	НМ	Date Requested	0	0
LA – DR Flooding		Х	Х	June 29, 2018		
NJ – DR Severe Storms and Flooding	Х		Х	August 30, 2018		
HI – DR Hurricane Lane and Wildfires	Х	Х	Х	September 5, 2018		
PA – (Appeal) DR Severe Storms, Flooding, and Landslides		Х	Х	September 7, 2018		
NY – DR Severe Storms and Tornadoes		Х	Х	September 9, 2018		
CNMI – DR Typhoon Mangkhut	Х	Х	Х	September 20, 2018		
Guam – DR Typhoon Mangkhut	Х	Х	Х	September 21, 2018		

### Disaster Amendments



Amendment	Date Issued	Action
Amendment No. 1 to FEMA-4388-DR-MT	September 18, 2018	Adds one county for Public Assistance
Amendment No. 1 to FEMA-4394-DR-SC	September 21, 2018	Adds 4 counties for Individual Assistance, and 2 counties for emergency protective measures (Category B), including direct federal assistance, under the PA program
Amendment No. 1 to FEMA-3402-EM-CNMI	September 21, 2018	Closes the incident period effective September 11, 2018

### Readiness – Deployable Teams and Assets



Resource	Force Strength	Available	Deployed	Other			Cadres with	25% or Less	Availability		
IM Workforce	11,935 📥	2,079 🛦 17%	6,351 ▼	3,505	HM 22% (21	03/836); EHP 8% 0/970); HR 7% (1 0/266); PA 9% (1	16/235); IA 19% (	(528/2,809); IT 9	9% (59/633); LOC	3 10% (112/1,1	
National IMATs* (1-2 Teams)	East 1: Composite: West:	Deployed Deployed B-2		1	382-DR-CA CO: David G. Samaniego FO: Sacramento, CA I-IX IMAT-2	4388-DR-MT FCO: James Stephenson R-VIII HQ Denver, CO	4375-DR-NE 4387-DR-NE 4386-DR-IA 4392-DR-IA FCO: Timothy J. Scranton/ C. Johnson-Cage	4359-DR-WV 4378-DR-WV FCO: Steven S. Ward JFO: Charleston, WV	4374-DR-MD 4376-DR-MD FCO: Emily Breslin R-III HQ: Philadelphia, PA	4368-DR-NJ FCO: Lai Sun Yee JFO: Colts Neck, NJ	Field Office * Staging Area  JFOs: 10 DRs: 38 EMs: 4
Regional IMATs (≤ 3 Teams)	Assigned: Available: PMC / NMC: Deployed:	13 3 4 (+1) 6 (-1)	F6 JF	A02-EM-CNMI CO: Willie G. Nunn O: TBD VII IMAT, R-IX LNO		WA OR	JFO: Windsor Heights, IA				Deployed Teams (Location)  Hurricane Florence NRCC Support (DC)
National ISBs (0 Teams)	Team A Team B Team C	Deployed Deployed Deployed	B	<u>\$</u>		NV UT	SD SD				3403-EM-VA FCO: Donald Keldsen JFO: TBD
<b>US&amp;R</b> (≤ 33%)	Assigned: Available: PMC / NMC: Deployed:	28 8 11 9	Guam	Typhoon Mangkhur R-IX LNO (Anderson			KS OK	MO AR	TN		4393-DR-NC FCO: Albert Lewis JFO: TBD N-IMAT E1; R-VIII IMAT
MERS (33-65%)	Assigned: Available: PMC / NMC: Deployed:	36 22 (+1) 0 14 (-1)		3404-EM-HI 3399-EM-HI FCO: Dolph A. Did 4366-DR-HI	emont		TX TX		G. R.		R-IV IMAT 1 (NC EOC) MERS, R-IV LNO US&R: Red IST, 2-Type 3, 3-MRP Water Teams
<b>FCO</b> (≤ 1 Type I)	Assigned: Available: PMC / NMC: Deployed:	33 15 (+2) 3 (+1) 15 (-3)	. D	FCO: Benigno Ber JFO: Honolulu, HI R-IX IMAT-1 (JFO			No.		4337-DR-FL FCO: Thomas J JFO: Orlando, I		4394-DR-SC FCO: Elizabeth Turner JFO: TBD R-IV IMAT 2 (SC EOC) Composite IMAT MERS, R-IV LNO US&R: 2-Type 1, 1 MRP Water Team, 1 HEPP
FDRC (≤ 3)	Assigned: Available: PMC / NMC: Deployed:	14 1 3 10	As of 3:00 a.m.	EDT Sep 22, 2018				4336-DR-PR 4339-DR-PR FCO: Justo H JFO: Guaynal MERS		USVI	4335-DR-USVI 4340-DR-USVI FCO: Christopher Harnett JFO: St. Croix, USVI

<sup>\*</sup> B-2 Status: Assemble ≤ 2-hrs, On Site ≤ 18-hrs; B-48 Status: Assemble and deploy ≤ 48hrs; Charlie Status: No team assemble time requirement

### FEMA Readiness – Activation Teams



Sta	Status		Activated Activation Act Team Level T		Reason / Comments
NWC	Steady State		Enhanced Watch	Day shift (beginning Sep 24)	U.N. General Assembly
NRCC	Activated	Blue	Level III Enhanced Watch	Day shift Night shift	Tropical Cyclone Florence
HLT	Activated				
RWC / MOCs (10 Regions)	Available				
RRCCs (10 Regions)	Activated	Region IV	Level III	Day shift	Tropical Cyclone Florence



FEMA's mission is helping people before, during, and after disasters.