The Disaster Center is dedicated to the idea that disaster mitigation is cost effective and individuals pursuing their own interest are the greatest potential force for disaster reduction.

Please consider making a small donation to the Disaster Center



When disaster mitigation is cost effective, we are on the road to bringing disasters to an end.

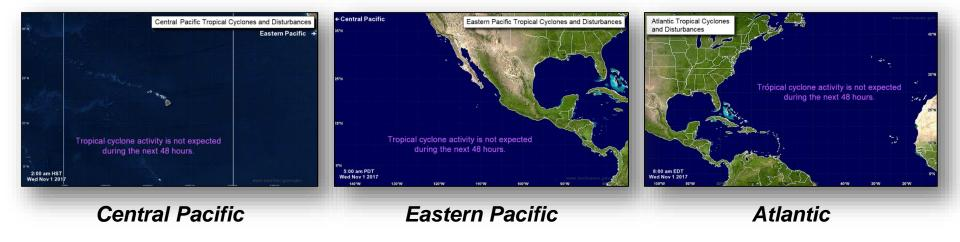


FEMA

Daily Operations Briefing Wednesday, November 1, 2017 8:30 a.m. EDT

Tropical Outlook – 48-hour





USVI/PR Update



U.S. Virgin Islands

- · Shelters: 4 shelters open with 84 (-93) occupants
- Disaster Assistance Registrations: 18k

Power Outages / Restoration:

- Customers receiving power from grid: STT*: 31.4%; STX: 3.3%; STJ: 12.1%
- VIWAPA estimates 90% to be restored by late December

Communications:

- 50.4% (-13.2%) cell sites operational
- Coverage available to 88% of population
- Cell tower restoration continues for remaining three tower sites

Health & Medical:

- STT: Mobile medical facility operational
- STX: Gov. Juan Luis partially open; Charles Harwood Facility closed

Water Restoration: Boil water advisory remains in effect territory-wide

FEMA Response

- NRCC: Modified Level III (Monday Saturday; day shift only)
- National IMAT East-1 & Region III IMAT deployed to PR
- FEMA Region II & X IMATs deployed to USVI
- MERS teams deployed to USVI & PR

*STT: St. Thomas STX: St. Croix STJ: St. John

Puerto Rico

- Shelters: 75 (-1) shelters open with 3,304 (-44) occupants
- Disaster Assistance Registrations: 1m

Power Outages / Restoration

- 33.4% (+2.9%) of normal peak load has been restored
- PREPA estimating 95% to be restored by December 15

Communications:

- 41.8% (-0.8%) of cell towers are operational
- Coverage available to 86% of population
- Mobile Emergency Response Support (MERS) assisting National Weather Service to install Weather Alerting equipment

Health & Medical:

• 66 of 68 hospitals open; 48 on power grid, 19 on generator power, 1 with no power

Water Restoration

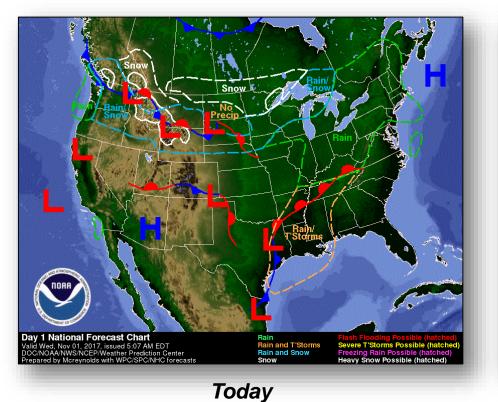
- 80% of PRASA customers have potable water
- 90 of 115 (+1) PRASA drinking water treatment plants are operational
- 42 of 51 PRASA waste water treatment plants are operational
- · Boil water advisory remains in effect territory-wide

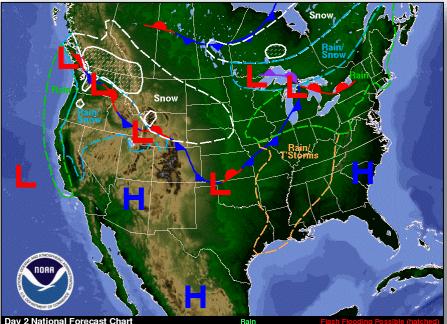
Guajataca Dam

- Dam level is 9.2% (+0.8%) feet below spillway; target elevation for interim repairs is 17 feet below the crest
- Flash Flood Warning in effect through Wednesday

National Weather Forecast







Day 2 National Forecast Chart Valid Thu, Nov 02, 2017, issued 5:11 AM EDT Wed, Nov 01, 2017 DOC:NOAA/NWS/NCEP/Weather Prediction Center Prepared by Mcreynolds with WPC/SPC/NHC forecasts

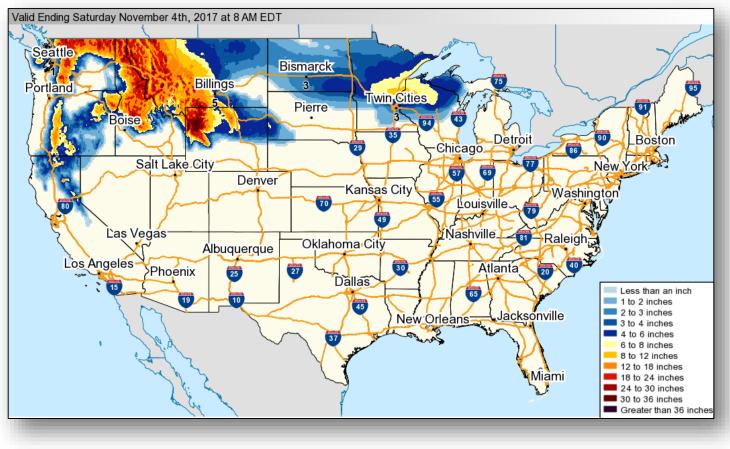
RainFIRain and T'StormsSeRain and SnowFrSnowHe

Flash Flooding Possible (hatched) Severe T'Storms Possible (hatched) Freezing Rain Possible (hatched) Heavy Snow Possible (hatched)

Tomorrow

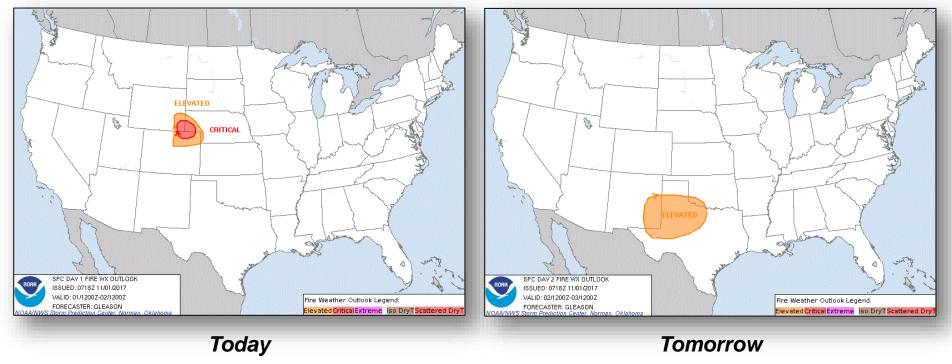
Forecast Snowfall





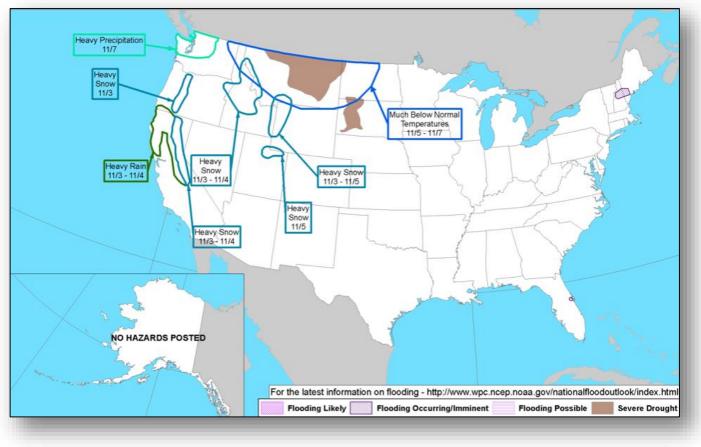
Fire Weather Outlook





Hazards Outlook – November 3-7





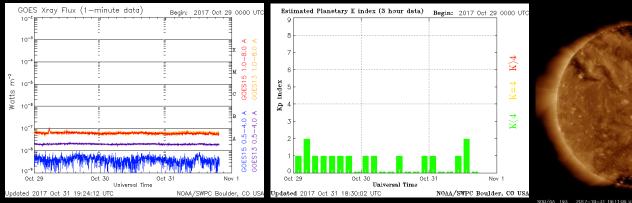
Space Weather Summary/Outlook



Space Weather Summary	Past 48	Forecast:	Forecast:	
November 1 st , 2017	Hours	Nov. 2 nd	Nov. 3 rd	
Solar Flare (R Scale)	None	R1-R2: 1%	R1-R2: 1%	
Radio Blackout		R3-R5: 1%	R3-R5: 1%	
Solar Radiation Storms (S Scale)	None	S1 or > 1%	S1 or > 1%	
Geomagnetic Storms (G Scale)	None	None	None	

Summary of Recent Activity/Outlook:

- All quiet across the R, S, and G scales
- Visible disk is essentially spotless
- · Severe or extreme activity extremely unlikely at this time



Dave Marshall

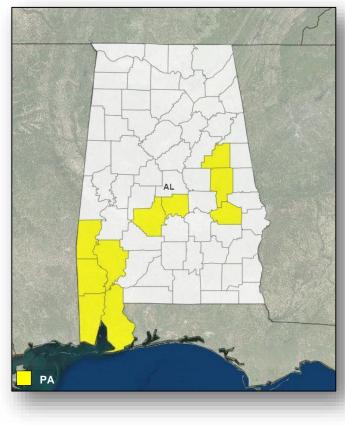
Space Weather Prediction Center November 1, 2017

Declaration Request

<u>Alabama</u>

- The Governor requested a Major Disaster Declaration on October 30, 2017
- For Hurricane Nate, which occurred October 6-10, 2017
- Requesting:
 - All categories of Public Assistance for five counties
 - Public Assistance (Category B) for five additional counties already designated under FEMA-EM-3394-AL
 - Hazard Mitigation statewide





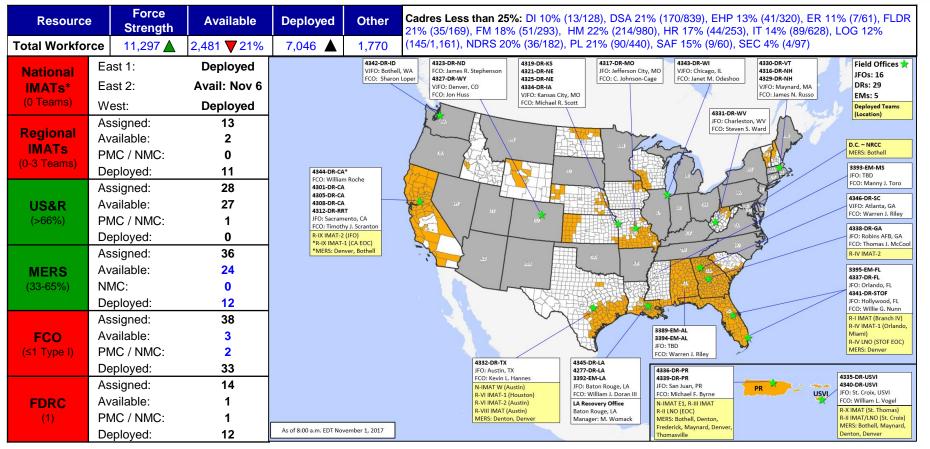
Disaster Requests & Declarations



Declaration Requests in Process	Requests APPROVED (since last report)	Requests DENIED (since last report)				
7	ΙΑ	PA	НМ	Date Requested	0	0
NY – DR (Expedited) Flooding	x	х	х	July 6, 2017		
ND – DR Severe Storm		х	х	August 24, 2017		
KS – DR Severe Storms, Straight-line Winds, and Flooding		х	х	August 31, 2017		
IL – DR Severe Storms and Flooding	x		х	August 31, 2017		
NY – DR Severe Storms, Tornadoes, and Flooding	x	х	х	August 31, 2017		
MS – DR Hurricane Nate		х	х	October 27, 2017		
AL – DR Hurricane Nate		x	x	October 30, 2017		

Readiness – Deployable Teams and Assets





*B-2 Status: Assemble ≤ 2 hours, On Site ≤ 18 hours; B-48 Status: Assemble and deploy ≤ 48 hours; Charlie Status: No team assemble time requirement

FEMA Readiness – Activation Teams



Resource	Status	Total	Status	Activated Team	Activation Level	Activation Times	Reason/Comments
NWC		5	Steady State				
NRCC		2	Activated	Gold transition to Blue Thursday	Modified Level III	Monday - Saturday 8:00 a.m 6:00 p.m. EDT	Response and Recovery Tropical Cyclones Harvey, Irma, and Maria
HLT		1	Activated				Hurricane Season
RWCs/MOCs		10	Steady State				
RRCCs		10	Not Activated				

Back-up Region: V, VII, & VIII





FEMA's mission is to support our citizens and first responders to ensure that as a nation we work together to build, sustain, and improve our capability to prepare for, protect against, respond to, recover from, and mitigate all hazards.