The Disaster Center is dedicated to the idea that disaster mitigation is cost effective and individuals pursuing their own interest are the greatest potential force for disaster reduction.

Please consider making a small donation to the Disaster Center



When disaster mitigation is cost effective, we are on the road to bringing disasters to an end.



# **FEMA**

## **Daily Operations Briefing**

Sunday, December 4, 2016

8:30 a.m. EST

#### Significant Activity – Dec 3 - 4



Significant Events: None

#### **Significant Weather:**

- Flash flooding possible Southern Plains to Southeast and Southern Appalachians
- · Flash Flood Watch all Hawaiian Islands
- Rain and thunderstorms Southern Plains to Southeast
- Rain Pacific Northwest to northern CA; Lower Mississippi Valley to Ohio Valley and Mid-Atlantic
- Rain and snow Northern Intermountain; Ohio Valley to Mid-Atlantic
- Snow Northern Intermountain to Northern Plains, Central Great Basin and Central Rockies; Upper/Middle Mississippi Valleys to Northeast
- Heavy snow possible Northern Intermountain and Northern Rockies
- Red Flag Warnings none
- Critical/Elevated Fire Weather areas none
- Space Weather Past 24 hours none; next 24 hours none

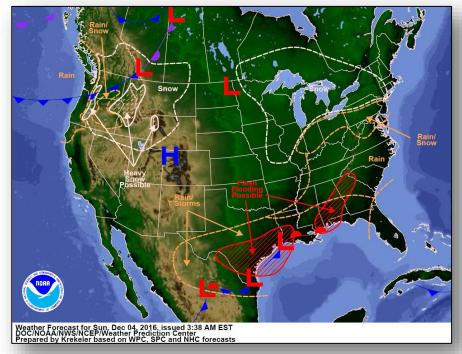
**Tropical Activity Western Pacific:** No activity affecting U.S. territories

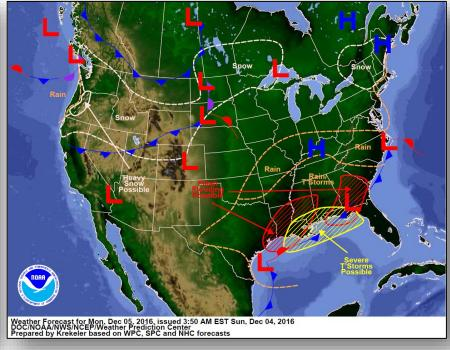
Earthquake Activity: No significant activity

**Declaration Activity: None** 

#### National Weather Forecast



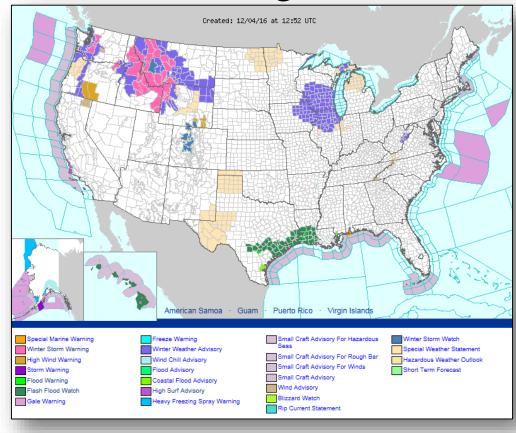




Today Tomorrow

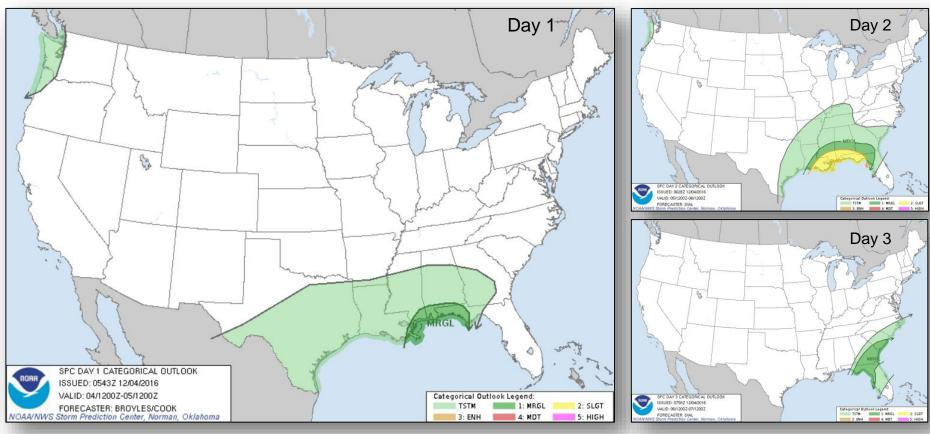
#### Active Watches and Warnings





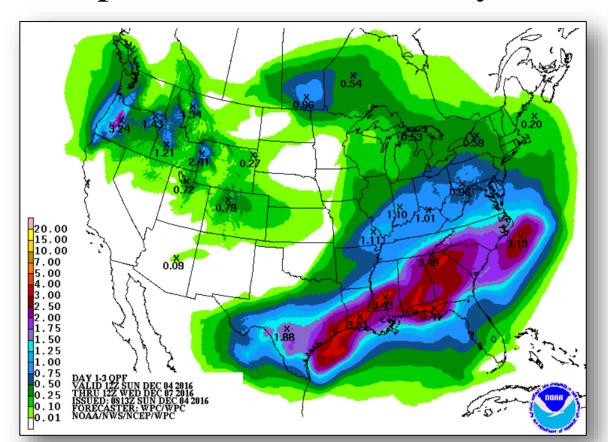
#### Severe Weather Outlook – Days 1-3

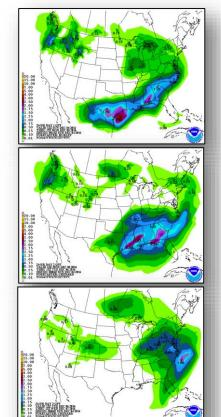




#### Precipitation Forecast – Days 1-3







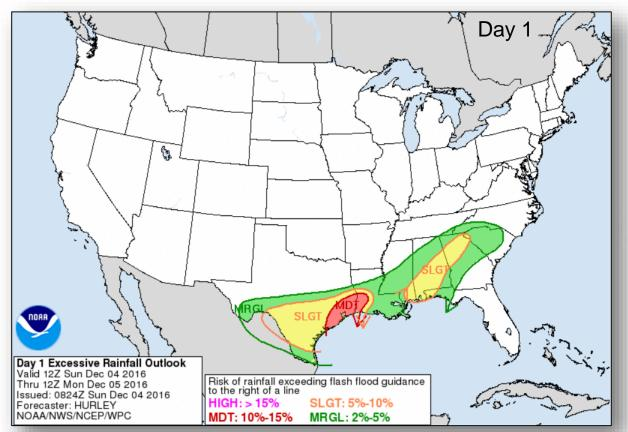
Day 1

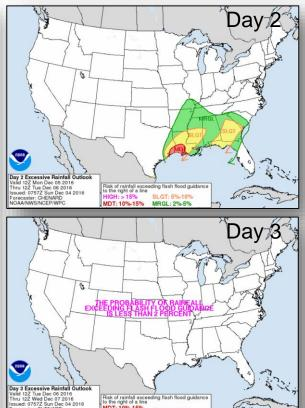
Day 2

Day 3

#### Flash Flood Potential – Days 1-3





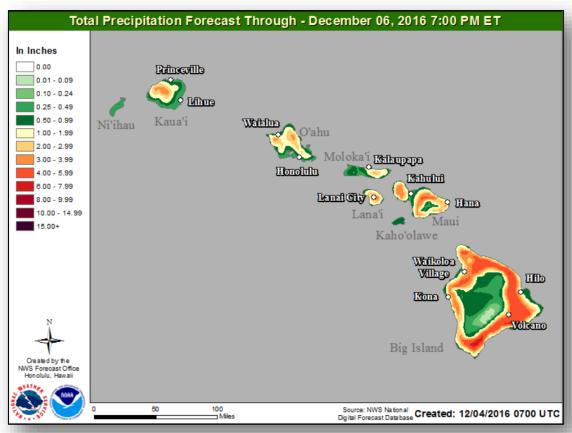


MDT: 10%-15%

Forecaster: CHENARD NOAA/NWS/NCEP/WPC

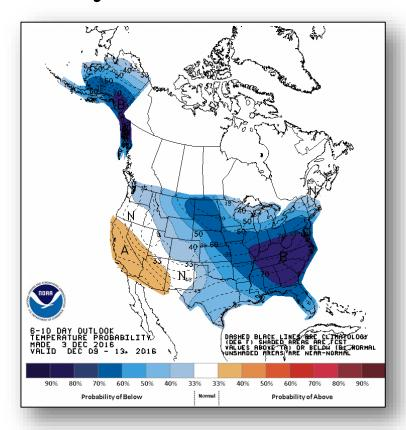
#### Precipitation Forecast - Hawaii



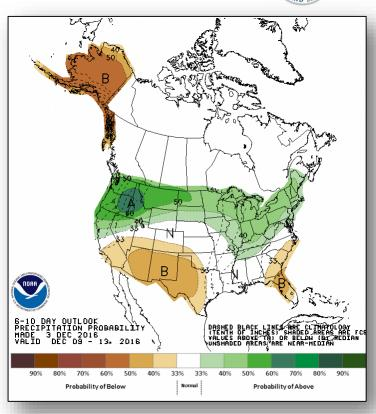


#### 6-10 Day Outlooks





6 - 10 Day Temperature Probability




6 - 10 Day Precipitation Probability

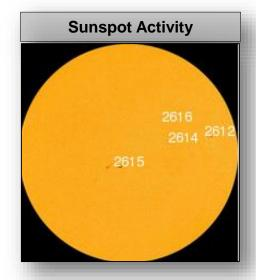
### Space Weather



	Space Weather Activity	Geomagnetic Storms	Solar Radiation	Radio Blackouts
Past 24 Hours	None	None	None	None
Next 24 Hours	None	None	None	None

For further information on NOAA Space Weather Scales refer to http://www.swpc.noaa.gov/noaa-scales-explanation





#### Wildfire Summary



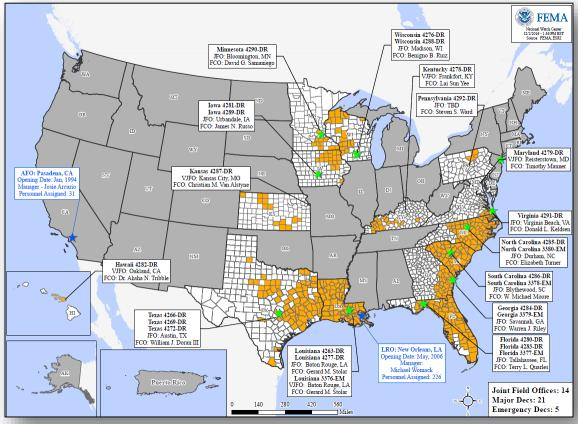
Fire Name	FMAG #	Acres	Percent	Evacuations	Structures			Fatalities				
(Counties)	(Approved Date)	Burned	Contained	(Residents)	Threatened	Damaged	Destroyed	/ Injuries				
	Tennessee (1)											
Chimney Tops 2 Fire (Sevier)	5167-FM-TN Nov 28, 2016	17,006 ** (-103)	38% (+13) *	Mandatory*** 15,000	0	179 (+75) (166 homes)	1,351 (+476) (1,331 homes)	13 / 81 (+1)				

2 shelters open with 172 occupants (ARC Midnight Shelter Count as of 4:30 am EST)

- \*USDA Forest Service's FAMWeb is reporting 38% containment; however, media may report higher levels of containment
- \*\*Acreage change due to improved mapping
- \*\*\*Mandatory evacuation of Gatlinburg still in effect; mandatory evacuation of Pigeon Forge lifted

#### Open Field Offices





#### Readiness – Deployable Teams and Assets



Resource	Status	Total		/IC lable	Partially Available	Not Available	Detailed, Deployed, Activated	Comments	Rating Criteria	
National IMAT		3	2	66%	0	0	1	East 2 to LA (DR-4277)	Green: 3 available     Yellow: 1-2 available     Red: 0 avail (Individual N-IMAT red if 50% of Section Chiefs and / or Team Leader is unavailable for deployment.)	
Regional IMAT		13	8	62%	0	0	5	Deployed: Region III to VA (DR-4291) Region IV-1 to NC (DR-4285) Region IV-2 to FL (DR-4280/4283) Region V to MN (DR-4290) Region VII to IA (DR-4281)	Green: >6 teams available Yellow: 4 - 6 teams available Red: < 4 teams available  R-IMAT also red if TL Ops/Log Chief is unavailable & has no qualified replacement	
FCO		34	8	23%	0	1	25		OCD Readiness: FCO Green Yellow Red Type 1 3+ 2 1	
FDRC		11	3	27%	0	2	6		Type 2 4+ 3 2 Type 3 4+ 3 2 FDRC 3 2 1	
US&R		28	28	100%	0	0	0		Green = Available / FMC     Yellow = Available / PMC     Red = Out-of-Service     Blue = Assigned / Deployed	
MERS		18	18	100%	0	0	0		Green = >66% available Yellow = 33% to 66% available Red = <33% available	

#### Readiness – National and Regional Teams



Resource	Status	Total	FMC Available		Partially Available	Not Available	Status	Comments	Rating Criteria
NWC		5	5	100%	0	0	Watch / Steady State		
NRCC		2	2	100%	0	0	Not Activated		
HLT		1	1	100%	0	0	Not Activated		• Green = FMC • Yellow = PMC • Red = NMC
RRCCs		10	10	100%	0	0	Not Activated		
RWCs/MOCs		10	10	100%	0	0	Watch/Steady State		



FEMA's mission is to support our citizens and first responders to ensure that as a nation we work together to build, sustain, and improve our capability to prepare for, protect against, respond to, recover from, and mitigate all hazards.